

# ROCKWALL CITY COUNCIL REGULAR MEETING Tuesday, January 19, 2021 - 4:00 PM City Hall Council Chambers - 385 Goliad St., Rockwall, TX 75087

- I. Call Public Meeting to Order
- II. Work Session
  - Hold a work session to discuss vacant, entitled, or designated residential property in the City's corporate limits.
- III. Executive Session.

The City of Rockwall City Council will Recess into Executive Session to discuss the following matter as authorized by Chapter 551 of the Texas Government Code:

- 1. Discussion regarding the appointment/employment process for the position of City Manager, and appointment of Interim City Manager pursuant to Section 551.074 (Personnel Matters) and 551.071 (Consultation with Attorney).
- **2.** Discussion regarding appointments to city regulatory boards, commissions, and committees (Board of Adjustments 'alternates') pursuant to Section 551.074 (Personnel Matters)
- **3.** Discussion regarding City's nomination associated with filling current vacancy on the Rockwall Central Appraisal District Board of Directors, pursuant to Section 551.074 (personnel matters)
- **4.** Discussion regarding land lease and airport management agreements at the Ralph M Hall / Rockwall Municipal Airport pursuant to Section §551.071 (Consultation with Attorney).
- **5.** Discussion regarding City of Rockwall vs. Richard Brooks pursuant to Section §551.071 (Consultation with Attorney).
- **6.** Discussion regarding legal issues related to personnel matters pursuant to Section 551.071 (Consultation with Attorney).
- IV. Adjourn Executive Session
- V. Reconvene Public Meeting (6:00 P.M.)
- VI. Invocation and Pledge of Allegiance Mayor Pruitt
- VII. Proclamations
  - 1. Health for Humanity Yogathon
- VIII. Open Forum
- IX. Take any Action as a Result of Executive Session
- X. Consent Agenda
  - 1. Consider approval of the minutes from the January 4, 2021 regular City Council meeting, and take any action necessary.
  - **2. SNC2021-001** Consider approval of a resolution changing the name of Sable Glen Drive to Sable Drive, and take any action necessary.
  - 3. Consider awarding bids to Caldwell Country Chevrolet \$342,687 and Pursuit Safety \$166,000 and authorizing the City Manager to execute Purchase Orders for new Vehicles and Equipment for a total amount of \$508,687 to be funded out of General Fund Reserves, and take any action necessary.

- **4.** Consider awarding a bid to multiple vendors and authorizing the City Manager to execute Purchase Orders for Parks Department Equipment in the amount of \$45,953.39 to be funded out of the General Fund Reserves and \$72,403.22 out of Recreation Development Fund, and take any action necessary.
- **5.** Consider awarding a contract to FileOnQ and authorizing the City Manager to execute the contract for a Police Digital Evidence Management System in the amount of \$51,445 to be funded out of General Fund Reserves, and take any action necessary.
- **6.** Consider amendment to current eligibility criteria for youth sports programs as a coach with the Rockwall Baseball & Softball League, and take any action necessary.
- **7.** Consider authorizing the City Manager to execute an umpire agreement with Baseball Nation for the Rockwall Baseball Softball League, and take any action necessary.
- **8.** Consider authorizing the City Manager to execute a tournament agreement with Baseball Nation for Leon Tuttle Athletic Complex, and take any action necessary.

# XI. Public Hearing Items

- 1. Z2020-055 Hold a public hearing to discuss and consider a request by Caroline Harklau of Southern Roots, LLC for the approval of an ordinance for a Specific Use Permit (SUP) allowing a General Retail Store on a 0.23-acre parcel of land identified as Lot 1, Block A, TCB Addition, City of Rockwall, Rockwall County, Texas, zoned Planned Development District 50 (PD-50) for Residential-Office (RO) District land uses, situated within the North Goliad Corridor Overlay (NGC OV) District, addressed as 505 N. Goliad Street, and take any action necessary (1st Reading).
- 2. Z2020-056 Hold a public hearing to discuss and consider a request by Ryan Joyce of Michael Joyce Properties, LLC on behalf of Jen-Liang Wu of Unison Investment, LP for the approval of an ordinance for a Zoning Change from a Single-Family 16 (SF-16) District and Neighborhood Services (NS) District to a Planned Development District for Single-Family 10 (SF-10) District land uses on a 121.16-acre tract of land identified as Tract 2 of the J. M. Gass Survey, Abstract No. 88, City of Rockwall, Rockwall County, Texas, zoned Single-Family 16 (SF-16) District and Neighborhood Services (NS) District, generally located at the southeast corner of the intersection of FM-1141 and FM-552, and take any action necessary (1st Reading).
- 3. Z2020-057 Hold a public hearing to discuss and consider a request by Doug Galloway of Viaduct Development on behalf of GotRocks Properties, LLC for the approval of an ordinance for a Zoning Change superseding Specific Use Permit No. 57 (S-57; Ordinance No. 08-39) and changing the zoning from a Single-Family 10 (SF-10) District to Planned Development District 41 (PD-41) for General Retail (GR) District land uses on a 2.96-acre parcel of land identified as Lot 1, Block A North Lake Shore Daycare Addition, City of Rockwall, Rockwall County, Texas, zoned Planned Development District 41 (PD-41) for Single-Family 10 (SF-10) District land uses and Single-Family 10 (SF-10) District, addressed as 1940 N. Lakeshore Road, and take any action necessary (1st Reading).
- **4. Z2020-058** Hold a public hearing to discuss and consider a request by David LeCour for the approval of an **ordinance** for a *Specific Use Permit (SUP)* for an accessory structure on a 0.50-acre parcel of land identified as Block 107 of the B. F. Boydston Addition, City of Rockwall, Rockwall County, Texas, zoned Single-Family 7 (SF-7) District, addressed as 507 S. Clark Street, and take any action necessary **(1st Reading).**
- 5. Z2020-060 Hold a public hearing to discuss and consider a request by Matthew Deyermond of TC Planning and Design Group on behalf of the owners Donald Wallace for the approval of an ordinance for a Zoning Change from an Agricultural (AG) District and a Single-Family Estate 2.0 (SFE-2.0) District to a Single-Family Estate 1.5 (SFE-1.5) District on a 8.17-acre portion of a larger 123.00-acre tract of land identified as Tract 44-01 and all of Tracts 45-02 & 45-07 of the W. W. Ford Survey, Abstract No. 80, City of Rockwall, Rockwall County, Texas, zoned Agricultural (AG) District and Single-Family Estate 2.0 (SFE-2.0) District, generally located on the north side of H. Wallace Lane north of the intersection of H. Wallace Lane and Horizon Road [FM-3097], and take any action necessary (1st Reading).

# XII. Action Items

- **1.** Discuss and consider approval of a resolution to nominate a candidate to fill a vacancy on the Rockwall Central Appraisal District (CAD) Board of Directors, and take any action necessary.
- 2. Discuss and consider an update regarding the Complete Count Committee for the 2020 Census, and take any action necessary.

### XIII. Executive Session.

The City of Rockwall City Council will Recess into Executive Session to discuss the following matter as authorized by Chapter 551 of the Texas Government Code:

- 1. Discussion regarding the appointment/employment process for the position of City Manager, and appointment of Interim City Manager pursuant to Section 551.074 (Personnel Matters) and 551.071 (Consultation with Attorney).
- 2. Discussion regarding appointments to city regulatory boards, commissions, and committees (Board of Adjustments 'alternates') pursuant to Section 551.074 (Personnel Matters)
- **3.** Discussion regarding City's nomination associated with filling current vacancy on the Rockwall Central Appraisal District Board of Directors, pursuant to Section 551.074 (personnel matters)
- **4.** Discussion regarding land lease and airport management agreements at the Ralph M Hall / Rockwall Municipal Airport pursuant to Section §551.071 (Consultation with Attorney).
- **5.** Discussion regarding City of Rockwall vs. Richard Brooks pursuant to Section §551.071 (Consultation with Attorney).
- **6.** Discussion regarding legal issues related to personnel matters pursuant to Section 551.071 (Consultation with Attorney).

# XIV. Reconvene Public Meeting & Take Any Action as Result of Executive Session

# XV. Adjournment

This facility is wheelchair accessible and accessible parking spaces are available. Request for accommodations or interpretive services must be made 48 hours prior to this meeting. Please contact the City Secretary's Office at (972) 771-7700 or FAX (972) 771-7727 for further information.

The City of Rockwall City Council reserves the right to adjourn into executive session at any time to discuss any of the matters listed on the agenda above, as authorized by Texas Government Code ¶ 551.071 (Consultation with Attorney) ¶ 551.072 (Deliberations about Real Property) ¶ 551.074 (Personnel Matters) and ¶ 551.087 (Economic Development)

I, Kristy Cole, City Secretary for the City of Rockwall, Texas, do hereby certify that this Agenda was posted at City Hall, in a place readily accessible to the general public at all times, on the 15th day of January, 2021 at 4:00 p.m. and remained so posted for at least 72 continuous hours preceding the scheduled time of said meeting.

Kristy Cole, City Secretary	Date Removed
or Margaret Delaney, Asst. to the City Sect.	



# **MEMORANDUM**

TO: Rick Crowley, City Manager

CC: Honorable Mayor and City Council

FROM:

DATE: January 19, 2021

SUBJECT:

Attachments

Summary/Background Information

**Action Needed** 



# **MEMORANDUM**

TO: Rick Crowley, City Manager

CC: Honorable Mayor and City Council

FROM:

DATE: January 19, 2021

SUBJECT:

Attachments

Summary/Background Information

**Action Needed** 



Whereas. YOGA is an ancient Hindu practice developed thousands of years ago in the Indian subcontinent to help maintain spiritual, mental and physical wellbeing; and

Whereas, the Surya Namaskara (or "Sun Salutation") is a traditional yogic practice that combines a sequence of postures with breathing exercises; and

Whereas. HSS (Hindu Swayamsevak Sangh) is a non-profit, charitable organization with over 235 branches in 173 cities and 32 states, including 18 in the DFW area; and

*Officeas.* HSS conducts a Hindu values education program and community service activities such as conducting food drives, providing hot meals to shelters and donating PPE to first responders in several cities around DFW; and

Officeras. HSS is organizing its annual "Health for Humanity Yogathon" with the goal of having 1,000 individuals cumulatively complete 11,000 repetitions of Surya Namaskara to promote the spiritual, mental and physical wellbeing of all members of the community; and

Whereas. YOGA enthusiasts, YOGA Studios, local schools, and other community organizations are participating in the HSS Health for Humanity Yogathon.

Therefore, I, Jim Pruitt, Mayor of the City of Rockwall TX, do hereby proclaim Jan. 16-31, 2021 as "HEALTH FOR HUMANITY YOGATHON PERIOD" in the City of Rockwall and encourage all citizens to become more aware of the enjoyment and many benefits of yoga.

In Witness Whereof, I hereunto set my hand and official seal this 19th day of January, 2021.

Iim Pruitt, Mayor



# ROCKWALL CITY COUNCIL REGULAR MEETING Monday, January 04, 2021 - 5:00 PM City Hall Council Chambers - 385 Goliad St., Rockwall, TX 75087

# I. CALL PUBLIC MEETING TO ORDER

Mayor Pro Tem Fowler called the meeting to order at 5:02 p.m. Present were Mayor Pro Tem Kevin Fowler and Council Members Anna Campbell, Dana Macalik, John Hohenshelt, Bennie Daniels and Trace Johannesen. Also present were City Manager Rick Crowley, Assistant City Managers Mary Smith and Joey Boyd and City Attorney Frank Garza. Mayor Pruitt was absent from the duration of the meeting.

Mayor Pro Tem Fowler read the following discussion items into the public record before recessing the meeting to go into Executive Session.

### II. EXECUTIVE SESSION.

THE CITY OF ROCKWALL CITY COUNCIL WILL RECESS INTO EXECUTIVE SESSION TO DISCUSS THE FOLLOWING MATTER AS AUTHORIZED BY CHAPTER 551 OF THE TEXAS GOVERNMENT CODE:

- 1. Discussion regarding the appointment/employment process for the position of City Manager, pursuant to Section 551.074 (Personnel Matters) and 551.071 (Consultation with Attorney).
- **2.** Discussion regarding legal issues related to personnel matters pursuant to Section 551.071 (Consultation with Attorney).
- **3.** Discussion regarding appointments to city regulatory boards, commissions, and committees (Board of Adjustments 'alternates') pursuant to Section 551.074 (Personnel Matters)

# III. ADJOURN EXECUTIVE SESSION

Council adjourned from Ex. Session at 5:56 p.m.

# IV. RECONVENE PUBLIC MEETING (6:00 P.M.)

Mayor Pro Tem Fowler reconvened the public meeting at 6:00 p.m. All council members, except for Mayor Pruitt, were present.

# V. INVOCATION AND PLEDGE OF ALLEGIANCE - COUNCILMEMBER HOHENSHELT

Councilmember Hohenshelt delivered the invocation and led the Pledge of Allegiance.

# VI. OPEN FORUM

Mayor Pro Tem Fowler explained how Open Forum is conducted, asking if anyone would like to come forth and speak at this time. There being no one indicating such, he then closed Open Forum.

# VII. TAKE ANY ACTION AS A RESULT OF EXECUTIVE SESSION

### Council took no action as a result of Executive Session.

### VIII. CONSENT AGENDA

- 1. Consider approval of the minutes from the December 21, 2020 regular City Council meeting, and take any action necessary.
- 2. Z2020-048 Consider a request by Brenda Kennedy for the approval of an ordinance for a <u>Specific Use Permit (SUP)</u> allowing <u>Residential Infill Adjacent to an Established Subdivision</u> for the purpose of constructing a single-family home on a 0.34-acre parcel of land identified as Lot 1, Block A, Richard Harris Subdivision #5, City of Rockwall, Rockwall County, Texas, zoned Single-Family 7 (SF-7) District, addressed as 701 T. L. Townsend Drive, and take any action necessary (2nd Reading).
- 3. Z2020-049 Consider a request by Sam Hernandez for the approval of an ordinance for a <u>Specific Use Permit (SUP)</u> allowing <u>Residential Infill in an Established Subdivision</u> for the purpose of constructing a single-family home on a 0.2342-acre parcel of land identified as Lot 48 of the Canup's Subdivision, City of Rockwall, Rockwall County, Texas, zoned Single-Family 7 (SF-7) District, situated within the Southside Residential Neighborhood Overlay (SRO) District, addressed as 304 E. Bourn Street, and take any action necessary (2nd Reading).
- **4. Z2020-050** Consider a request by Perry Bowen on behalf of Kyle Bryan for the approval of an **ordinance** for a <u>Specific Use Permit (SUP)</u> allowing <u>Residential Infill in an Established Subdivision</u> for the purpose of constructing a single-family home on a 0.9655-acre parcel of land identified as Lot A, Block 107, B. F. Boydston Addition, City of Rockwall, Rockwall County, Texas, zoned Single-Family 7 (SF-7) District, addressed as 501 S. Clark Street, and take any action necessary **(2nd Reading)**.
- 5. Z2020-052 Consider a request by Thomas Jones of Tomden Engineering, LLP on behalf of Shanon Thomas of Rockwall Friendship Baptist Church for the approval of an ordinance for a Zoning Change from an Agricultural (AG) District to a Commercial (C) District for a 3.94-acre tract of land identified as Tract 1-8 of the J. H. Bailey Survey, Abstract No. 22, City of Rockwall, Rockwall County, Texas, zoned Agricultural (AG) District, situated within the SH-276 Overlay (SH-276 OV) District, addressed as 5651 SH-276, and take any action necessary (2nd Reading).
- 6. Z2020-053 Consider a request by David Meinhardt of Meinhardt & Associates, PLLC on behalf of Ed Burke of Channell Commercial Corporation for the approval of an ordinance for a <u>Zoning Change</u> from a Light Industrial (LI) District to a Planned Development District for Light Industrial (LI) District land uses on an 18.762-acre parcel of land identified as Lot 2, Block A, Channell Subdivision, City of Rockwall, Rockwall County, Texas, zoned Light Industrial (LI) District, situated within the SH-205 By-Pass Overlay (SH-205 BY OV) District, addressed as 1700 Justin Road, and take any action necessary (2nd Reading).
- 7. P2020-051 Consider a request by Bryan Connally of CBG Surveying, TX LLC on behalf of SDI S. Rockwall, LLC for the approval of a *Final Plat* for Lot 1, Block A, SDI Rockwall Addition being a 0.92-acre parcel of land identified as Lot 1, Block A, Mr. M Addition, City of Rockwall, Rockwall County, Texas, zoned Planned Development District 9 (PD-9) for General Retail (GR) District land uses, situated within the Scenic Overlay (SOV) District, addressed as 2901 Ridge Road, and take any action necessary.
- **8. P2020-053** Consider a request by J. W. Jones on behalf of Lupe Guardiola for the approval of a <u>Replat</u> for Lot 1, Block I, Lake Rockwall Estates East Addition being a 0.22-acre tract of land identified as Lot 1051 and a portion of Lot 1050 of the Rockwall Lake Estates #2 Addition, City of Rockwall, Rockwall County, Texas, zoned Planned Development District 75 (PD-75) for Single-Family 7 (SF-7) District land uses, addressed as 247 Chris Drive, and take any action necessary.
- **9.** Consider authorizing the City Manager to execute a new Administrative Directive to extend the Emergency Paid Sick Leave Act to March 31, 2021 and take any action necessary.

Councilmember Hohenshelt moved to approve the entire Consent Agenda (#s 1, 2, 3, 4, 5, 6, 7, 8, and 9). Councilmember Daniels seconded the motion, and the ordinances were read as follows:

# CITY OF ROCKWALL ORDINANCE NO. <u>21-02</u> SPECIFIC USE PERMIT NO. S-238

AN ORDINANCE OF THE CITY COUNCIL OF THE CITY OF ROCKWALL, TEXAS, AMENDING THE UNIFIED DEVELOPMENT CODE (UDC) [ORDINANCE NO. 20-02] OF THE CITY OF ROCKWALL, ROCKWALL COUNTY, TEXAS, AS PREVIOUSLY AMENDED, SO AS TO GRANT A SPECIFIC USE PERMIT (SUP) FOR RESIDENTIAL INFILL ADJACENT TO ESTABLISHED SUBDIVISION TO ALLOW THE CONSTRUCTION OF A SINGLE-FAMILY HOME ON A 0.34-ACRE TRACT OF LAND, IDENTIFIED AS LOT 1, BLOCK A, RICHARD HARRIS SUBDIVISION #5, CITY OF ROCKWALL, ROCKWALL COUNTY, TEXAS, AND MORE SPECIFICALLY DESCRIBED AND DEPICTED IN EXHIBIT 'A' OF THIS ORDINANCE; PROVIDING FOR SPECIAL CONDITIONS; PROVIDING FOR A PENALTY OF FINE NOT TO EXCEED THE SUM OF TWO THOUSAND DOLLARS (\$2,000.00) FOR EACH OFFENSE; PROVIDING FOR A SEVERABILITY CLAUSE; PROVIDING FOR A REPEALER CLAUSE; PROVIDING FOR AN EFFECTIVE DATE.

# CITY OF ROCKWALL ORDINANCE NO. <u>21-03</u> SPECIFIC USE PERMIT NO. S-239

AN ORDINANCE OF THE CITY COUNCIL OF THE CITY OF ROCKWALL, TEXAS, AMENDING THE UNIFIED DEVELOPMENT CODE (UDC) [ORDINANCE NO. 20-02] OF THE CITY OF ROCKWALL, ROCKWALL COUNTY, TEXAS, AS PREVIOUSLY AMENDED, SO AS TO GRANT A SPECIFIC USE PERMIT (SUP) FOR RESIDENTIAL INFILL IN AN ESTABLISHED SUBDIVISION TO ALLOW THE CONSTRUCTION OF A SINGLE-FAMILY HOME ON A 0.2342-ACRE PARCEL OF LAND, IDENTIFIED AS LOT 48, CANUP ADDITION, CITY OF ROCKWALL, ROCKWALL COUNTY, TEXAS, AND MORE SPECIFICALLY DESCRIBED AND DEPICTED IN EXHIBIT 'A' OF THIS ORDINANCE; PROVIDING FOR SPECIAL CONDITIONS; PROVIDING FOR A PENALTY OF FINE NOT TO EXCEED THE SUM OF TWO THOUSAND DOLLARS (\$2,000.00) FOR EACH OFFENSE; PROVIDING FOR A SEVERABILITY CLAUSE; PROVIDING FOR A REPEALER CLAUSE; PROVIDING FOR AN EFFECTIVE DATE.

# CITY OF ROCKWALL ORDINANCE NO. <u>21-04</u> SPECIFIC USE PERMIT NO. S-240

AN ORDINANCE OF THE CITY COUNCIL OF THE CITY OF ROCKWALL, TEXAS, AMENDING THE UNIFIED DEVELOPMENT CODE (UDC) [ORDINANCE NO. 20-02] OF THE CITY OF ROCKWALL, ROCKWALL COUNTY, TEXAS, AS PREVIOUSLY AMENDED, SO AS TO GRANT A SPECIFIC USE PERMIT (SUP) FOR RESIDENTIAL INFILL IN AN ESTABLISHED SUBDIVISION TO ALLOW THE CONSTRUCTION OF A SINGLE-FAMILY HOME ON A 0.9655-ACRE PARCEL OF LAND, IDENTIFIED AS LOT A, BLOCK 107, B.F. BOYDSTON ADDITION, CITY OF ROCKWALL, ROCKWALL COUNTY, TEXAS, AND MORE SPECIFICALLY DESCRIBED AND DEPICTED IN EXHIBIT 'A' OF THIS ORDINANCE; PROVIDING FOR SPECIAL CONDITIONS; PROVIDING FOR A PENALTY OF FINE NOT TO EXCEED THE SUM OF TWO THOUSAND DOLLARS (\$2,000.00) FOR EACH OFFENSE; PROVIDING FOR A SEVERABILITY CLAUSE; PROVIDING FOR A

# REPEALER CLAUSE; PROVIDING FOR AN EFFECTIVE DATE.

# CITY OF ROCKWALL ORDINANCE NO. 21-06

AN ORDINANCE OF THE CITY COUNCIL OF THE CITY OF ROCKWALL, TEXAS, AMENDING THE UNIFIED DEVELOPMENT CODE [ORDINANCE NO. 20-02] OF THE CITY OF ROCKWALL, AS HERETOFORE AMENDED, SO AS TO APPROVE A CHANGE IN ZONING FROM AN AGRICULTURAL (AG) DISTRICT TO A COMMERCIAL (C) DISTRICT ON A 3.94-ACRE TRACT OF LAND IDENTIFIED AS TRACT 1-8 OF THE J. H. BAILEY SURVEY, ABSTRACT NO. 22, CITY OF ROCKWALL, ROCKWALL COUNTY, TEXAS, AND BEING MORE SPECIFICALLY DEPICTED IN EXHIBIT 'A' AND FURTHER DESCRIBED IN EXHIBIT 'B' OF THIS ORDINANCE; PROVIDING FOR SPECIAL CONDITIONS; PROVIDING FOR A PENALTY OF FINE NOT TO EXCEED THE SUM OF TWO THOUSAND DOLLARS (\$2,000.00) FOR EACH OFFENSE; PROVIDING FOR A SEVERABILITY CLAUSE; PROVIDING FOR A REPEALER CLAUSE; PROVIDING FOR AN EFFECTIVE DATE.

# CITY OF ROCKWALL ORDINANCE NO. 21-07

AN ORDINANCE OF THE CITY COUNCIL OF THE CITY OF ROCKWALL, TEXAS, AMENDING THE UNIFIED DEVELOPMENT CODE [ORDINANCE NO. 20-02] OF THE CITY OF ROCKWALL, AS HERETOFORE AMENDED, SO AS TO CHANGE THE ZONING FROM A LIGHT INDUSTRIAL (LI) DISTRICT TO PLANNED DEVELOPMENT DISTRICT 89 (PD-89) FOR LIGHT INDUSTRIAL (LI) DISTRICT LAND USES ON THE SUBJECT PROPERTY, BEING A 18.762-ACRE PARCEL OF LAND IDENTIFIED AS LOT 3, BLOCK A, CHANNELL SUBDIVISION, CITY OF ROCKWALL, ROCKWALL COUNTY, TEXAS AND MORE FULLY DESCRIBED HEREIN BY EXHIBIT 'A' AND DEPICTED HEREIN BY EXHIBIT 'B'; PROVIDING FOR SPECIAL CONDITIONS; PROVIDING FOR A PENALTY OF FINE NOT TO EXCEED THE SUM OF TWO THOUSAND DOLLARS (\$2,000.00) FOR EACH OFFENSE; PROVIDING FOR A SEVERABILITY CLAUSE; PROVIDING FOR A REPEALER CLAUSE; PROVIDING FOR AN EFFECTIVE DATE.

The motion passed unanimously of those present (6 ayes with 1 (Pruitt) absent).

# IX. ACTION ITEMS

Planning Director, Ryan Miller provided brief comments pertaining to this agenda item.

Councilmember Hohenshelt moved to approve the ordinance for Z2020-041, excluding the fees schedule. Councilmember Macalik seconded the motion. The ordinance caption was read as follows:

CITY OF ROCKWALL ORDINANCE NO. 21-01

AN ORDINANCE OF THE CITY COUNCIL OF THE CITY OF ROCKWALL, TEXAS, AMENDING THE UNIFIED DEVELOPMENT CODE [ORDINANCE NO. 20-02] OF THE CITY OF ROCKWALL, AS HERETOFORE AMENDED, BY AMENDING SECTION 06.15, LAKE RAY HUBBARD TAKELINE OVERLAY (TL OV) DISTRICT, AND CREATING SECTION 07.05, LAKE RAY HUBBARD TAKELINE OVERLAY (TL OV) DISTRICT DEVELOPMENT STANDARDS, OF ARTICLE 05, DISTRICT DEVELOPMENT STANDARDS, AS DEPCITED IN EXHIBIT 'A' AND EXHIBIT 'B' OF THIS ORDINANCE; PROVIDING FOR A PENALTY OF FINE NOT TO EXCEED THE SUM OF TWO THOUSAND DOLLARS (\$2,000.00) FOR EACH OFFENSE; PROVIDING FOR A SEVERABILITY CLAUSE; PROVIDING FOR A REPEALER CLAUSE; PROVIDING FOR AN EFFECTIVE DATE.

The motion passed by a vote of 6 in favor with 1 absent (Pruitt).

Mayor Pro Tem Fowler recused himself from the second part of this discussion. Councilmember Hohenshelt moved to approve the fee schedule (only) associated with the ordinance for Z2020-041. Councilmember Johannesen seconded the motion, which passed by a vote of 5 in favor, 1 recusal (Fowler) and 1 absence (Pruitt).

2. Z2020-051 - Discuss and consider a request by Travis Redden for the approval of an ordinance for a <u>Specific Use Permit (SUP)</u> allowing <u>Residential Infill Adjacent to an Established Subdivision</u> for the purpose of constructing a single-family home on a 0.30-acre parcel of land identified as Lot 8, Block A, Shadydale Estates Addition, City of Rockwall, Rockwall County, Texas, zoned Planned Development District 9 (PD-9) for Single-Family 8.4 (SF-8.4) District land uses, addressed as 38 Shady Dale Lane, and take any action necessary (2nd Reading).

Mr. Miller indicated that this item appears under 'Action' this evening (instead of 'Consent') because it did not receive unanimous approval by Council at the last council meeting.

Mayor Pro Tem Fowler moved to approve Z2020-051. Councilmember Macalik seconded the motion. The ordinance caption was read as follows:

# CITY OF ROCKWALL ORDINANCE NO. <u>21-05</u> SPECIFIC USE PERMIT NO. S-241

AN ORDINANCE OF THE CITY COUNCIL OF THE CITY OF ROCKWALL, TEXAS, AMENDING PLANNED DEVELOPMENT DISTRICT 9 (PD-9) AND THE UNIFIED DEVELOPMENT CODE (UDC) [ORDINANCE NO. 20-02] OF THE CITY OF ROCKWALL, ROCKWALL COUNTY, TEXAS, AS PREVIOUSLY AMENDED, SO AS TO GRANT A SPECIFIC USE PERMIT (SUP) FOR RESIDENTIAL INFILL TO TO **ALLOW ADJACENT ESTABLISHED** SUBDIVISION CONSTRUCTION OF A SINGLE-FAMILY HOME ON A 0.30-ACRE PARCEL OF LAND, IDENTIFIED AS LOT 8, BLOCK A, SHADYDALE ESTATES ADDITION, COUNTY, TEXAS, AND MORE CITY OF ROCKWALL, ROCKWALL SPECIFICALLY DESCRIBED AND DEPICTED IN EXHIBIT 'A' OF THIS ORDINANCE; PROVIDING FOR SPECIAL CONDITIONS; PROVIDING FOR A PENALTY OF FINE NOT TO EXCEED THE SUM OF TWO THOUSAND DOLLARS (\$2,000.00) FOR EACH OFFENSE; PROVIDING FOR A SEVERABILITY CLAUSE; PROVIDING FOR A REPEALER CLAUSE; PROVIDING FOR AN **EFFECTIVE DATE.** 

The motion passed by a vote of 5 ayes, 1 nay (Johannesen), and 1 absence (Pruitt).

**3.** Discuss and consider legislative topics for the 87th Session of the Texas Legislature, and take any action necessary.

Assistant City Manager, Joey Boyd led the brief discussion of this item. The upcoming state legislative session will begin convening on January 12. In the past, the City of Rockwall has followed bills that could either directly or indirectly impact the city's ability to provide services to citizens. Department Directors will be monitoring upcoming bills thru their respective professional organizations (i.e. Police and Fire Associations, Building Officials Association of TX, and TX Recreation and Parks Society). Topics of interest that staff has identified include:

- Transportation / Roadway Infrastructure
- Property Tax
- Sales Tax
- Local Control & Governance
- Development & Construction Regulations
- Public Safety
- Elections
- Texas Parks & Wildlife Grant Funding.

Mr. Boyd indicated that this list will be added to as the session progresses, as needed. Mayor Pro Tem Fowler generally indicated that the list above is a good starting place. He also encouraged staff to be looking closely at COVID-19 related bills that may be put forth as well. Council took no formal action pertaining to this agenda item.

- X. CITY MANAGER'S REPORT, DEPARTMENTAL REPORTS AND RELATED DISCUSSIONS PERTAINING TO CURRENT CITY ACTIVITIES, UPCOMING MEETINGS, FUTURE LEGISLATIVE ACTIVITIES, AND OTHER RELATED MATTERS.
  - 1. Building Inspections Monthly Report November 2020
  - 2. Fire Department Monthly Report for November 2020
  - 3. PARD Monthly Report November 2020
  - 4. Police Department Monthly Report November 2020
  - 5. Sales Tax Historical Comparison
  - 6. Water Consumption Historical Statistics

Mr. Crowley, City Manager, shared that departmental reports were provided to Council in the meeting packet for review. Council asked no questions, and no discussion/action took place pertaining to the reports.

# XI. EXECUTIVE SESSION.

THE CITY OF ROCKWALL CITY COUNCIL WILL RECESS INTO EXECUTIVE SESSION TO DISCUSS THE FOLLOWING MATTER AS AUTHORIZED BY CHAPTER 551 OF THE TEXAS GOVERNMENT CODE:

- 1. Discussion regarding the appointment/employment process for the position of City Manager, pursuant to Section 551.074 (Personnel Matters) and 551.071 (Consultation with Attorney).
- **2.** Discussion regarding legal issues related to personnel matters pursuant to Section 551.071 (Consultation with Attorney).

	<b>3.</b> Discussion regarding appointments to city regulatory boards, of Adjustments 'alternates') pursuant to Section 551.074 (Personne	•
XII.	RECONVENE PUBLIC MEETING & TAKE ANY ACTION AS RESULT OF EXECUTIVE SE	ESSION
	Council did not reconvene in Ex. Session following the close of	of the public meeting agenda.
XIII.	ADJOURNMENT	
	Mayor Pro Tem Fowler adjourned the meeting at 6:14 p.m.	
	PASSED AND APPROVED BY THE CITY COUNCIL OF THE 19 <sup>th</sup> DAY OF JANUARY, 2021.	CITY OF ROCKWALL, TEXAS, THIS
	15 DAT OF JANOANT, 2021.	
	ATTEST:	JIM PRUITT, MAYOR



# **MEMORANDUM**

TO: Rick Crowley, City Manager

CC: Honorable Mayor and City Council

FROM: Ryan Miller, Director of Planning and Zoning

**DATE:** January 19, 2021

SUBJECT: SNC2021-001; STREET NAME CHANGE FOR SABLE GLEN DRIVE TO

**SABLE DRIVE** 

Attachments

Case Memo

Location Map

Final Plat of Breezy Hill, Phase 11

**Draft Resolution** 

# Summary/Background Information

Consider a request for the approval of a **resolution** changing the name of Sable Glen Drive to Sable Drive, and take any action necessary.

# **Action Needed**

The City Council is being asked to consider the street name change and [1] approve or [2] deny the request.

385 S. GOLIAD STREET • ROCKWALL, TX 75087 PHONE: (972) 771-7745 • EMAIL: PLANNING@ROCKWALL.COM

TO: Mayor and City Council

CC: Rick Crowley, City Manager

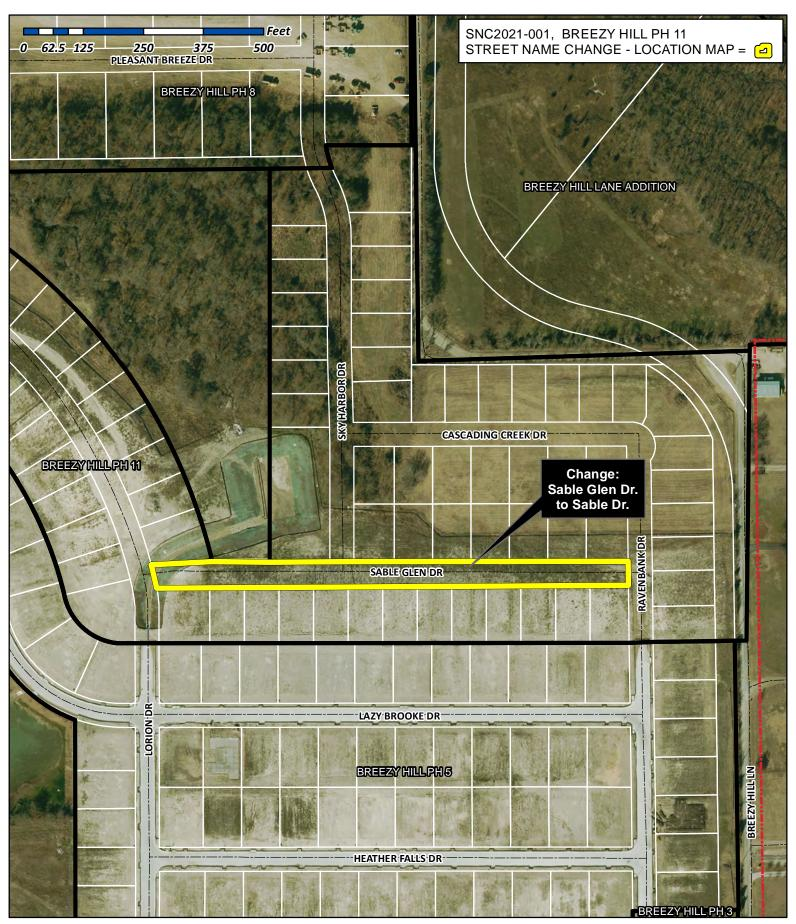
Mary Smith, Assistant City Manager Joey Boyd, Assistant City Manager

**FROM:** Ryan Miller, *Director of Planning and Zoning* 

DATE: January 19, 2021

SUBJECT: SNC2021-001; Street Name Change for Sable Glen Drive to Sable Drive

Sable Glen Drive was established with Phase 11 of the Breezy Hill Subdivision on December 16, 2019 [Case No. P2019-046] and filed with the Rockwall County Clerk's office on November 23, 2020. Recently, it was brought to the staff's attention that Sable Glen Drive is not phonetically dissimilar enough to Stableglen Drive (which is an established roadway in the City of Rockwall), and could create an issue for public safety dispatchers. After conferring with the Dispatch Supervisor, staff determined that a street name change would be the best way to handle this issue. It was also determined that Sable Drive was an acceptable alternative to Sable Glen Drive. Currently, Phase 11 of the Breezy Hill Subdivision is under construction and none of the lots adjacent to Sable Glen Drive have been conveyed (i.e. all of the lots remain under the ownership of the developer). Staff did consult with the developer of this subdivision, John Arnold of the Skorburg Co., who indicated they had no issues with the proposed street name change. Attached to this memorandum is a draft resolution that would change Sable Glen Drive to Sable Drive. Should the City Council have any questions concerning this request, staff will be available at the meeting on January 19, 2021.

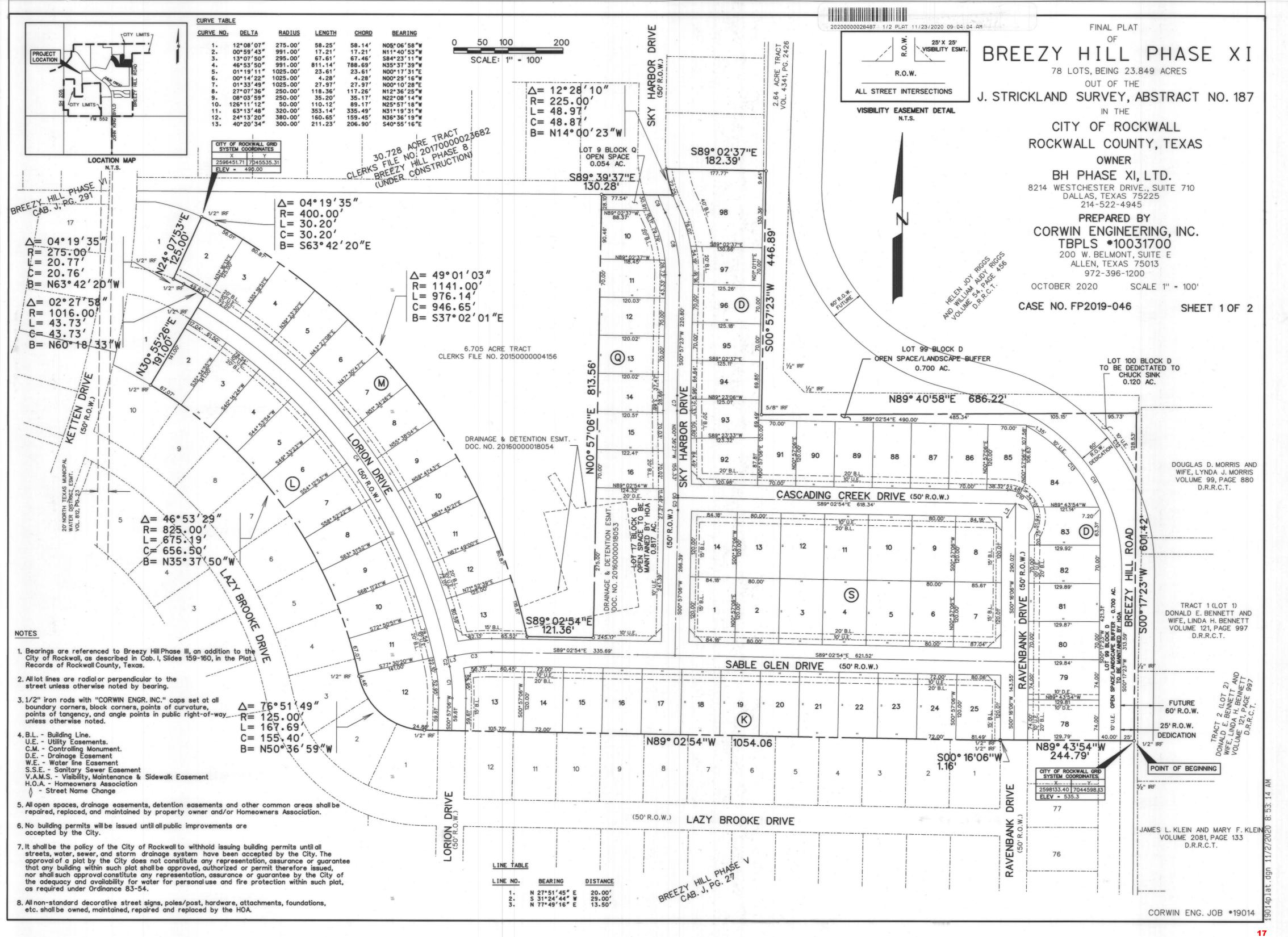




# City of Rockwall

Planning & Zoning Department 385 S. Goliad Street Rockwall, Texas 75032 (P): (972) 771-7745 (W): www.rockwall.com The City of Rockwall GIS maps are continually under development and therefore subject to change without notice. While we endeavor to provide timely and accurate information, we make no guarantees. The City of Rockwall makes no warranty, express or implied, including warranties of merchantability and fitness for a particular purpose. Use of the information is the sole responsibility of the user.





BEING, a tract of land situated in the J. Strickland Survey, Abstract No. 187 in the City of Rockwall, Rockwall County, Texas, being out of a 39.298 acre tract, as described in Clerks File No. 20130000498882 in the Deed Records of Rockwall County, Texas and being all of a 2.944 acre tract, as described in Clerks File No. 20180000010717 and being more particularly

BEGINNING, at a 1/2 inch iron rod found at the northeast corner of Breezy Hill Phase V. as addition to the City of Rockwall, as described in a Cab. J, Pg. 27 in the Plat Records of Rockwall County, Texas and being in the east line of said 39.298 acre tract same being in Breezy Hill Road (Variable R.O.W.);

THENCE, North 89° 43'54" West, along the north line of said Breezy Hill Phase V, for a distance of 244.79 feet, to a 1/2 inch iron rod found;

THENCE, South 00° 16'06" West, continuing along said north line, for a distance of 1.16 feet, to a 1/2 inch iron rod found;

THENCE, North 89° 02'54" West, continuing along said north line, for a distance of 1054.06 feet, to a 1/2 inch iron rod found at the point of curvature of a curve to the right, having a radius of 125.00 feet, a central angle of 76° 51'49";

THENCE, continuing along said north line and with said curve to the right for an arc distance of 167.69 feet (Chord Bearing North 50° 36'59" West 155.40 feet), to a 1/2 inch iron rod found at the point of reverse curvature of a curve to the left, having a radius of 825.00 feet, a central angle of 46° 53'29";

THENCE, continuing along said north line and said with curve to the left for an arc distance of 675.19 feet (Chord Bearing North 35° 37'50" West 656.50 feet), to a 1/2 inch iron rod found at the most southerly southeast corner of Breezy Hill Phase VI, an addition to the City of Rockwall, as described in Cab. J Pg. 291 in said Plat Records:

THENCE, North 30° 55'26" East, departing said north line and along the east line of said Breezy Hill Phase VI, for a distance of 191.00 feet, to a 1/2 inch iron rod found on a curve to the left, having a radius of 1016.00 feet, a central angle of 02° 27'58";

THENCE, continuing along said east line and with curve to the left for an arc distance of 43.73 feet (Chord Bearing North 60° 18'33" West 43.73 feet), to a 1/2 inch iron rod found at the point of compound curvature of a curve to the left, having a radius of 275.00 feet, a central angle of 04° 19'35";

THENCE, continuing along said east line and with said curve to the left for an arc distance of 20.77 feet (Chord Bearing North 63° 42'20" West 20.76 feet), to a 1/2 inch

THENCE, North 24° 07'53" East, continuing along said east line, for a distance of 125.00 feet, to a 1/2 inch iron rod found in the south line of a 6.705 acre tract, as described in Clerks File No. 20150000004156 in said Deed Records and being in the north line of said 39.298 acre tract being on a curve to the right, having a radius 400.00 feet,

THENCE, along the south line of said 6.705 acre tract and north line of said 39.298 acre tract with said curve to the right for an arc distance of 30.20 feet (Chord Bearing South 63° 42'20" East 30.20 feet), to a 1/2 inch iron rod set with a yellow cap stamped "Corwin Eng. Inc.", at the point of compound curvature of a curve to the right, having a radius of 1141.00 feet, a central angle of 49° 01'03";

THENCE, continuing along said lines and with said curve to the right for an arc distance of 976.14 feet (Chord Bearing South 37° 02'01" East 946.65 feet), to a 1/2 inch iron rod set with a yellow cap stamped "Corwin Eng. Inc.", at the most southerly southwest corner of said 6.705 acre tract;

THENCE, South 89° 02'54" East, continuing along said lines, for a distance of 121.36 feet, to a 1/2 inch iron rod set with a yellow cap stamped "Corwin Eng. Inc.", at the most southerly southeast corner of said 6.705 acre tract and being an interior ell corner of said 39.298 acre tract;

THENCE, North 00° 57'06" East, along the east line of said 6.705 acre tract and a west line of said 39.298 acre tract, at 390.00 feet, passing the southwest corner of said 2.944 acre tract and a northwest corner of said 39.298 acre tract, continuing for a total distance of 813.56 feet, to a 1/2 inch iron rod set with a yellow cap stamped "Corwin Eng. Inc.", at the northeast corner of said 6.705 acre tract and being in the south line of a 30.728 acre tract, as described Clerks File No. 20170000023682, in said Deed Records same being the northwest corner of said 2.944 acre tract;

THENCE, South 89° 39'37" East, along the south line of said 30.728 acre tract and the north line of said 2.944 acre tract, for a distance of 130.28 feet, to a 1/2 inch iron rod set with a yellow cap stamped "Corwin Eng. Inc.", on a non-tangent curve to the right, having a radius of 225.00 feet, a central angle of 12° 28'10";

THENCE, continuing along said north and south lines and with said curve to the right for an arc distance of 48.97 feet (Chord Bearing North 14°00'23" West 48.87 feet), to a 1/2 inch iron rod set with a yellow cap stamped "Corwin Eng. Inc.";

THENCE, South 89° 02'37" East, continuing along said lines, for a distance of 182.39 feet, to a 1/2 inch iron rod set with a yellow cap stamped "Corwin Eng. Inc.", at the northeas corner of said 2.944 acre tract and being an ell corner of said 30.728 acre tract being in the west line of a 2.64 acre tract, as described in Vol. 4341, Pg. 2426, in the Deed Records of Collin County, Texas;

THENCE, South 00° 57'23" West, along east line of said 2.944 acre tract and the west line of said 2.64 acre tract, at 430.02 feet, passing the southeast corner of said 2.944 acre tract and an ell corner of said 39.298 acre tract and continuing with the west line of said 2.64 acre tract, for a total distance of 446.89 feet, to a 5/8 inch iron rod found at the southwest corner of said 2.64 acre tract;

THENCE, North 89° 40'58" East, along the south line of said 2.64 acre tract, for a distance of 686.22 feet, to a 1/2 inch iron rod set with a yellow cap stamped "Corwin Eng. Inc." at the southeast corner of said 2.64 acre tract being in said Breezy Hill Road same being in the east line of said 39.298 acre tract;

THENCE, South 00° 17'23" West, along the east line of said 39.298 acre tract and Breezy Hill Road, for a distance of 601.42 feet, to the POINT OF BEGINNING and containing 23.849 acres of land. OWNER'S CERTIFICATE

NOW, THEREFORE, KNOW ALL MEN BY THESE PRESENTS: STATE OF TEXAS

COUNTY OF ROCKWALL

We the undersigned owner"s" of the land shown on this plat, and designated herein as the BREEZY HILL PHASE XI, subdivision to the City of Rockwall, Texas, and whose name is subscribed hereto, hereby dedicate to the use of the public forever all streets, alleys, parks, water courses, drains, easements and public places thereon shown on the purpose and consideration therein expressed. We further certify that all other parties who have a mortgage or lien interest in the BREEZY HILL PHASE XI, subdivision have been notified and signed this plat.

We understand and do hereby reserve the easement strips shown on this plat for the purposes stated and for the mutual use and accommodation of all utilities desiring to use or using same. We also understand the following:

- 1. No buildings shall be constructed or placed upon, over, or across the utility easements as described herein.
- 2. Any public utility shall have the right to remove and keep removed all or part of any buildings, fences, trees, shrubs, or other growths or improvements which in any way endanger or interfere with construction, maintenance or efficiency of their respective system on any of these easement strips; and any public utility shall at all times have the right of ingress or egress to, from and upon the said easement strips for purpose of construction, reconstruction, inspecting, patrolling, maintaining, and either adding to or removing all or part of their respective system without the necessity of, at any time, procuring the permission of anyone.
- 3. The City of Rockwall will not be responsible for any claims of any nature resulting from or occasioned by the establishment of grade of streets in the subdivision.
- 4. The developer and subdivision engineer shall bear total responsibility for storm drain
- 5. The developer shall be responsible for the necessary facilities to provide drainage patterns and drainage controls such that properties within the drainage area are not adversely affected by storm
- 6. No house dwelling unit, or other structure shall be constructed on any lot in this addition by the owner or any other person until the developer and/or owner has complied with all requirements of the Subdivision Regulations of the City of Rockwall regarding improvements with respect to the entire block on the street or streets on which property abuts, including the actual installation of streets with the required base and paving, curb and gutter, water and sewer, drainage structures, storm structures, storm sewers, and alleys, all according to the specifications of the City of Rockwall; or Until an escrow deposit, sufficient to pay for the cost of such improvements, as determined by the city's engineer and/or city administrator, computed on a private commercial rate basis, has been made with the city secretary, accompanied by an agreement signed by the developer and/or owner, authorizing the city to make such improvements at prevailing private commercial rates, or have the same made by a contractor and pay for the same out of the escrow deposit, should the developer and/or owner fail or refuse to install the required improvements within the time stated in such written agreement, but in no case shall the City be obligated to make such improvements itself. Such deposit may be used by the owner and/or developer as progress payments as the work progresses in making such improvements by making certified requisitions to the city secretary, supported by evidence of work done; or Until the developer and/or owner files a corporate surety bond with the city secretary in a sum equal to the cost of such improvements for the designated area, guaranteeing the installation thereof within the time stated in the bond, which time shall be fixed by the city council of the City of
- 7. The Homeowners Association is responsible for maintaining all non-standard decorative signs, poles/post, hardware or other non standard items. The City of Rockwall has no maintenance or other responsibility related to these items. The City of Rockwall and the Homeowners Association agree the association will bear any and all maintenance cost related the said improvements. The City has the statutory authority to install and maintain Traffic Control Devices for Vehicular traffic on public Streets/Roads within the public right-of-way. This agreement in no way constitutes a change in that authority and does not constitute any delegation of that authority of the Association.

We further acknowledge that the dedications and/or exaction's made herein are proportional to the impact of the Subdivision upon the public services required in order that the development will comport with the present and future growth needs of the City; we, our successors and assigns hereby waive any claim, damage, or cause of action that we may have as a result of the dedication of exaction's made herein.

Breezy Hill Phase XI, Ltd. a Texas limited partnership

By: Breezy Hill Phase XI GP Corporation.

a Texas corporation, its General Partner

John Arnold

Director

STATE OF TEXAS COUNTY OF DALLAS

Before me, the undersigned authority, on this day personally appeared JOHN ARNOLD, 

Notary Public in and for the State of Texas

My Commission Expires: 5/15/2024


COUNTY OF DALLAS

Before me, the undersigned authority, on this day personally appeared known to me to be the person whose name is subscribed to the foregoing instrument, and acknowledged to me that he executed the same for the purpose and consideration therein stated.

given upon my hand and seal of office this a day of November 2020.

Public in and for the State of Texas

My Commission Expires: (0/73/2)



HUMBERTO JOHNSON

Notary ID #132479174

**My Commission Expires** 

May 15, 2024

NOTE: It shall be the policy of the City of Rockwall to withhold issuing building permits until all streets, water, sewer and storm drainage systems have been accepted by the City. The approval of a plat by the City does not constitute any representation, assurance or guarantee that any building within such plat shall be approved, authorized or permit therefore issued, nor shall such approval constitute any representation, assurance or guarantee by the City of the adequacy and availability for water for personal use and fire protection within such plat, as required under Ordinance 83-54.

Recommended for Final Approval:

Thereby certify that the above and foregoing plat of an addition to the City of Rockwall, Texas, was approved by the City Council of the City of Rockwall on the day of Deumber, 2020.49

This approval shall be invalid unless the approved plat for such addition is recorded in the office of the Count Clerk of Rockwall, County, Texas, within one hundred eighty (180) days from said date of final

WITNESS OUR HANDS, this 1876

SEAL

SURVEYOR CERTIFICATE

I, WARREN L. CORWIN, do hereby certify that the plat shown hereon accurately represents the results of an on-the-ground survey made under my direction and supervision and all corners are as shown thereon and there are no encroachments, conflicts, protrusions or visible utilities on the ground except as shown and said plat has been prepared in accordance with the platting rules and regulations of the City Plan Commission of the City of

DATED the this 2 day of Nov , 2020

R.P.L.S. No. 4621

WARREN L. CORWIN

THE STATE OF TEXAS COUNTY OF COLLIN

BEFORE ME, the undersigned, a Notary Public in and for the State of Texas, on this day personally appeared WARREN L. CORWIN, known to me to be the person whose name is subscribed to the foregoing instrument and acknowledged to me that he executed the same in the capacity therein stated and for the purposes and considerations therein expressed.

WITNESS MY HAND AND SEAL OF OFFICE, this the

Filed and Recorded Official Public Records Shelli Miller, County Clerk Rockwall County, Texas 11/23/2020 09:04:04 AM \$100.00

78 LOTS, BEING 23.849 ACRES

J. STRICKLAND SURVEY, ABSTRACT NO. 187 IN THE

> CITY OF ROCKWALL ROCKWALL COUNTY, TEXAS

> > OWNER

BH PHASE XI, LTD.

8214 WESTCHESTER DRIVE., SUITE 710 DALLAS, TEXAS 75225 214-522-4945

PREPARED BY CORWIN ENGINEERING, INC. TBPLS #10031700

200 W. BELMONT, SUITE E ALLEN, TEXAS 75013 972-396-1200 OCTOBER 2020

CASE NO. FP2019-046

SHEET 2 OF 2

# CITY OF ROCKWALL

# **RESOLUTION NO. 21-XX**

A RESOLUTION OF THE CITY COUNCIL OF THE CITY OF ROCKWALL, TEXAS, CHANGING THE NAME OF SABLE GLEN DRIVE TO SABLE DRIVE AS DEPCITED IN *EXHIBIT 'A'* OF THIS RESOLUTION; IDENTIFYING A MUNICIPAL PURPOSE; AND AN EFFECTIVE DATE.

**WHEREAS**, the City of Rockwall has initiated a street name change for Sable Glen Drive changing it to Sable Drive in the interest of public safety; and

WHEREAS, Sable Glen Drive was established with the subdivision plat for the Breezy Hill, Phase 11 Addition, which was filed with the Rockwall County Clerk's office as *Instrument No. 20200000028487* on November 23, 2020; and

**WHEREAS**, Sable Glen Drive is <u>not</u> phonetically dissimilar enough to Stableglen Drive (an existing roadway in the City of Rockwall) and warrants a name change in the interest of public safety; and,

**WHEREAS**, the City Council of the City of Rockwall believes that the name change of Sable Glen Drive to Sable Drive is in the best interest of the public;

NOW, THEREFORE, BE IT RESOLVED BY THE CITY COUNCIL OF THE CITY OF ROCKWALL, TEXAS:

**SECTION 1. ROADWAY.** All of Sable Glen Drive -- from Lorion Drive to Ravenbank Drive -- shall hereafter be designated as Sable Drive, as depicted in the map which is attached to and incorporated herein as Exhibit 'A'.

**SECTION 2. INCORPORATION OF RECITALS.** The City Council finds the recitals contained in the preamble to this *Resolution* are true and correct and incorporates them as findings of fact.

**SECTION 3. EFFECTIVE DATE.** This *Resolution* shall be effective immediately following its passage and approval by the City Council.

PASSED AND APPROVED BY THE CITY COUNCIL OF THE CITY OF ROCKWALL, TEXAS, ON THIS THE  $19^{\text{TH}}$  DAY OF JANUARY, 2021.

	APPROVED:	
	Jim Pruitt, Mayor	
ATTEST:		
Kristy Cole, City Secretary		





# **MEMORANDUM**

TO: Rick Crowley, City Manager

CC: Honorable Mayor and City Council

FROM: Lea Ann Ewing, Purchasing Agent

**DATE:** January 19, 2021

SUBJECT: PURCHASE OF 2021 MODEL VEHICLES AND EQUIPMENT FOR

**VARIOUS DEPARTMENTS** 

Attachments

Summary/Background Information

Approved vehicles is this year's General Fund budgets are as follows:

Dept.	Vehicle	Cost	Funding Source	_
Parks	Truck ¾ ton	\$ 31,74	40 General Fund Reserve	s
Streets	Dump Truck 3-4 yard	\$ 62,00	OO General Fund Reserve	s
Police Patrol	Tahoe	6 ea. \$217,79	92 General Fund Reserve	es
	Tahoe Equipment	6 ea. \$166,0	000 General Fund Reserv	es
Police CID	Truck ½ ton	\$ 31,1	55 General Fund Reserve	es
Total		\$508,6	687	

The new vehicle costs are within budget. All Chevrolet trucks and Tahoe's are available from Caldwell Country Chevrolet through the Texas Association of School Board (Buy Board) cooperative purchasing contract #601-19. The aftermarket equipment purchase and install for the Patrol Tahoe's is available from Pursuit Safety through the City of Allen/City of Rockwall coop agreement. As a member and participant in these cooperative programs, the City has met all formal bidding requirements pertaining to the purchase of the new vehicles and equipment.

# **Action Needed**

For Council consideration are bid awards to Caldwell Country Chevrolet \$342,687 and Pursuit Safety \$166,000 and authorize the City Manager to execute purchase orders.



# **MEMORANDUM**

TO: Rick Crowley, City Manager

CC: Honorable Mayor and City Council

FROM: Lea Ann Ewing, Purchasing Agent

**DATE:** January 19, 2021

SUBJECT: PARKS DEPARTMENT EQUIPMENT BID AWARDS

# Attachments

# Summary/Background Information

Approved equipment in this year's budget is as follows:

Equipment	Budget	Cost	Funding Source
Toro Mowers 4 each	\$47,250	\$45,953.39	General Fund Reserves
Tuttle Complex Scoreboards	\$30,000	\$30,300	Recreation Dev Fund
Myers Park Pond Aerator	\$45,000	\$42,103.22	Recreation Dev Fund

The new equipment bid awards are as follows:

Equipment	Vendor	Purchasing Coop
Toro Mowers 4 each	Professional Turf Products	Buy Board (611-20)
Tuttle Complex Scoreboards	Spectrum Scoreboards	Buy Board (592-19)
Myers Park Pond Aerator	Irrigators Supply	Buy Board (611-20)

As a member and participant in the purchasing cooperative program, the City has met all formal bidding requirements pertaining to the purchase of this new equipment.

# **Action Needed**

For Council consideration are bid awards to the above-mentioned vendors at costs associated with each and authorize the City Manager to execute purchase orders for the equipment.



# **MEMORANDUM**

TO: Rick Crowley, City Manager

CC: Honorable Mayor and City Council

FROM: Lea Ann Ewing, Purchasing Agent

**DATE:** January 19, 2021

SUBJECT: PURCHASE OF DIGITAL EVIDENCE MANAGEMENT SYSTEM FOR

**POLICE** 

# Attachments

# Summary/Background Information

Approved in the Police CID budget is \$51,500 to purchase a digital evidence management system. A new and robust digital evidence management system is essential to provide management, secure storage, retention, and ability to view the abundance of varied audio and video (A/V) file formats that are retained as case evidence for compliance with defensible chain of custody requirements.

Command Staff chose the FileOnQ System at a cost of \$51,445 to fulfill the requirements for digital evidence management. This system has proven to perform well when integrated with one of their partners like Tyler Technologies Public Safety software system that is the City's current public safety software system. The FileOnQ system initial cost includes the software, hardware, training and first year support. This system is "sole source". US patent No. 7599942B1 and 8176093. Local Government Code, Procurement, Sec. 252.022, General Exemptions for bidding a procurement of items that are available from only one source, including items that are available from only one source because of patents, copyrights, secret processes, or natural monopolies. This new system purchase is funded by General Fund reserves.

# **Action Needed**

For Council's consideration is the purchase award for the new digital evidence management system for \$51,455 to FileOnQ and authorize the City Manager to execute a contract for this purchase.



# CITY OF ROCKWALL, TEXAS MEMORANDUM

TO: Honorable Mayor and City Council

CC: Rick Crowley, City Manager

Joey Boyd, Assistant City Manager Mary Smith, Assistant City Manager

FROM: Travis E. Sales, Director of Parks and Recreation

**DATE:** January 19, 2021

SUBJECT: Amendment to current Eligibility Criteria for Youth Sports Programs as a Coach with the Rockwall Baseball & Softball Leagues.

The Safe Sport Act was passed by the United States Congress in 2018. This resulted in athletic organizations having new requirements placed on them in regard to their responsibility in protecting youth sports participants. In particular it has impacted the procedures for background checking coaches at the governing body level.

The City of Rockwall uses the United States Specialty Sports Association (USSSA) as the governing body for youth baseball and softball. USSSA is the predominant governing body for baseball and softball in North Texas and the nation. There is an established expectation by our participants that league and tournament play will be USSSA Sanctioned. USSSA sanctioned leagues allow for the use of the USSSA rule book and USSSA certified umpires in league and tournament play. In addition by participating in a USSSA league you get USSSA points awarded to your team that play a role in seeding for USSSA State Championships in the summer. Prior to the Safe Sport Act, USSSA had not required background checks for coaches participating in USSSA sanctioned tournaments or league play. The City of Rockwall however, has required background checks for coaches participating in our baseball and softball leagues. The City of Rockwall uses Protect Youth Sports to do our background screenings.

Currently our background check procedure follows policy #1 in the Parks, Recreation, and Streets Policies & Administrative Directives; Eligibility Criteria for Youth Sports Programs as a Coach adopted 1/06/2014. Within that policy are guidelines that lay out what would constitute a rejection of a coach's application to participate in our league.

Now that USSSA requires all coaches have a background check completed through their selected background check company (JDP) it puts us in the position of having to require our coaches perform two background checks at a cost.

The City of Rockwall requires coaches to submit and pay for a background check through the company Protect Youth Sports for a reimbursable \$20. USSSA is requiring a background check through the company JDP for \$13.50. Currently we are not prepared in our budget to reimburse coaches for the USSSA background check fee of \$13.50. USSSA's background check company provides a nearly identical search in comparison to what we currently use. Both in regard to the databases searched and the offense criteria used to warrant a rejection. This creates a potential redundancy in requiring two background checks be done for the same purpose.

We would like council to consider approval of requiring all coaches pass and pay for a \$13.50 USSSA background check prior to being issued a Rockwall Baseball and Softball League coach's identification badge. This fee would not be reimbursed by the City as the transaction does not occur within any City of Rockwall point of sale system. The coach identification badge is required to be on the field as a coach for games or practice. By eliminating the City's additional background check we would be relying on the results of USSSA's background check procedure to validate a coach's eligibility to participate in our league. If you are not able to pass the background check through USSSA you would not be eligible to coach in the Rockwall Baseball and softball league.

This would also mean that in the occurrence of a denial, a coach would still have the opportunity to appeal, but that would be handled through USSSA and not the City.



# CITY OF ROCKWALL, TEXAS MEMORANDUM

TO:

Brad Griggs, Assistant City Manager

FROM:

Andy Hesser, Parks and Recreation Manager

DATE:

**December 31, 2013** 

SUBJECT: SUPPLEMENTAL MEMO FOR VOLUNTEER COACH'S

**ELIGIBILITY POLICY** 

At the December 16<sup>th</sup> Council meeting, two issues were raised regarding the Coach's Eligibility Policy. The first issue raised by the City Attorney in regards to the membership of the appeal board. The original recommendation included the Police Chief, a City of Rockwall Municipal Judge and a three person subcommittee of the Park Board appointed by the Park Board Chairman.

According to the City Attorney's review of the City of Rockwall Charter during the Council meeting, a person who serves in an appointed position AND who is compensated for that appointment cannot serve as a voting member on another decision-making board.

In consultation with City Attorney Frank Garza following the Council meeting, Mr. Garza recommended that the Municipal Judge can act in an advisory capacity on the appeal board, but not as a voting member. I have included the revised policy recommendation in the Council packet. The amended language is in RED.

The second issue raised by Council was in reference to the time frames associated with the categories of crimes and the respective waiting period. There was much discussion, but no recommendation was made at that time. The policy included in the packet reflects the original unanimous Park Board recommendation as well as the original memo for the December 16<sup>th</sup> Council meeting.



# CITY OF ROCKWALL, TEXAS MEMORANDUM

TO: Brad Griggs, Assistant City Manager

FROM: Andy Hesser, Parks and Recreation Manager

DATE: December 11, 2013

SUBJECT: AMENDED YOUTH SPORTS COACH'S ELIGIBILITY POLICY

BACKGROUND: In February of 2006, City Council approved Park Board's recommendation to establish a policy for <u>Eligibility Criteria for Co-Sponsored Youth Sports Programs as a Coach</u>. This policy was included as a requirement in the Facility Use Agreements between the City and Rockwall Baseball Association (RBA) and Rockwall Girls Softball Association (RGSA) since 2006 to present. Lake Pointe Church Youth Sports Program has had the same requirement in their Facility Use Agreement since 2011.

All volunteers wishing to coach for any of these entities must submit a background check form as well as a signed copy of the Coach's Eligibility Policy indicating that they have received it and read it. A firm selected by the City then conducts the search and reports the data back to the City. The policy recommends various waiting periods in determining applicant's eligibility. For example, Driving Under the Influence requires a three year waiting period before a coach is eligible.

At the August 2013 meeting, staff brought the policy before the Park Board to discuss needed amendments. The first issue concerned the members of the appeal board. The current policy states that the appeal board is made up of the Rockwall Police Chief or designee, a City of Rockwall Municipal Court Judge, a member of the Rockwall County District Attorney's office and a board member of the respective youth sports association i.e. RBA or RGSA. At this time, it was clear that pending budget approval the City would no longer contract with RBA and RGSA and would offer those services as a City operated program. Therefore the policy needs to reflect those changes.

The second issue was the need for further clarification of offenses that affect the eligibility of prospective coaches. There have been instances of offenses that show up on the criminal history search results that may not clearly fall under the category of Crimes of Moral Turpitude, such as certain assaults. An example is that a simple misdemeanor assault may not fall into the category of Crimes of Moral Turpitude as defined by the Texas Attorney General, but assault with a deadly weapon may qualify.

From the August meeting, Park Board's unanimous recommendation is as follows:

- The appeal board shall be the City of Rockwall Police Chief or designee, the City of Rockwall Municipal Judge and a three member subcommittee of the Park Board which shall be appointed by the Park Board Chairman.
- All assaults, family violence and crimes of a sexual nature should be considered on an appeal basis only.

Two other concerns were raised. The first being the need for a clear definition of Crimes of Moral Turpitude, the second was concerning non-disclosure orders issued by a judge in deferred adjudication cases.

In consultation with the City Attorney, the proposed policy amendments address the Park Board's recommendation and concerns by reflecting the changes in the Appeal Board membership; and including a definition and list of crimes that have been recognized under Texas Law as Crimes of Moral Turpitude that could affect the eligibility to serve as a coach or official.

In regards to non-disclosure orders, KRESS the company that the City has used to conduct criminal history searches, collects data from sites that provide public information only. According to KRESS, information that may be included in a judge's order for non-disclosure should not be available as public information through public data portals.

They also stated that their staff is trained to look for possible non-disclosure rulings and would therefore not include this information to the City in their report. Criminal history checks through KRESS are required to be in compliance with the Fair Credit Reporting Act (FCRA). Individuals who submit a form for a criminal history check are also provided a copy of their rights under the FCRA and the process for disputing any information reported by KRESS.

I have included a copy of the previously adopted policy as well as the proposed amended draft in your packet. Staff will be available to answer any questions you may have.

**73** 

# The City of Rockwall Parks, Recreation, and Streets Policies & Administrative Directives Policy Number Page # 1 of 2 Subject: AMENDED Eligibility Criteria for Youth Sports Programs as a Coach Director Signature Director Signature

The eligibility of a coach or an official in the City of Rockwall Baseball & Softball League (RBSL) is based on the results of a criminal history background check. A firm selected by the City will conduct the search and report the data back to the City. A coach or other official that is determined by city staff to be ineligible, shall not be allowed on the field of play during practices or games. A potential applicant may appeal the staff decision to a five member panel for final determination. The appeal panel would listen to an applicant's appeal of ineligibility taking into account the type and severity of the offense reported in the background check and all mitigating factors provided by the applicant. The make-up of this appeal panel is to be the City of Rockwall Chief of Police or his designated representative, the City of Rockwall Municipal Judge, and a three member subcommittee of the Park Board which shall be appointed by the Park Board Chairman. The ruling by appointed panel shall be final. The Municipal Judge shall not be a voting member, but act in an advisory capacity only. In the event of a tie vote of two appeal board members in favor and two against, the appeal shall be considered denied and the coach will be deemed ineligible.

A person shall not be eligible to serve as a coach or official if they have been convicted of or received deferred adjudication community supervision for a crime involving moral turpitude. A person is considered to have been placed on deferred adjudication community supervision if, regardless of the statutory authorization:

- (1) the person entered a plea of guilty or nolo contendere;
- (2) the judge deferred further proceedings without entering an adjudication of guilt and placed the person under the supervision of the court or an officer under the supervision of the court; and
- (3) at the end of the period of supervision the judge dismissed the proceedings and discharged the person.

Moral turpitude is a legal term and has a recognized meaning to include:

- Dishonesty, fraud, deceit, misrepresentation or deliberate violence
- Matters of personal morality
- Conduct committed knowingly and contrary to justice, honesty, principle or good morals
- Baseness, vileness or depravity
- Conduct immoral in itself, regardless of whether it is punishable by law
- Immoral conduct that is willful, flagrant or shameless and shows a moral indifference to the opinion of the good and respectable members of the community

Under Texas Law the following crimes have been recognized as crimes of moral turpitude and shall affect the eligibility to serve as a coach or official:

Sexual assault of a child

# The City of Rockwall Parks, Recreation, and Streets Policies & Administrative Directives Policy Number Page # 2 of 2 Subject: AMENDED Eligibility Criteria for Youth Sports Programs as a Coach Date: Director Signature

- Lying to a police officer
- Mail fraud
- Tax evasion
- Prostitution
- Purchase of a child
- Indecent exposure
- Failure to stop & render aid
- Theft
- Aggravated assault
- Assault by a male on a female
- Communicating a false alarm
- Murder and indecent exposure
- Swindling
- Bank fraud
- Theft, shoplifting

The safety and protection of the participants in this league are paramount to the interests of coaches or officials. As such, some offenses that may not be crimes of moral turpitude are nonetheless determinative as to eligibility to participate as a coach or official in this league. Potential coaches or officials that may have been convicted or received deferred adjudication community supervision for certain crimes may apply if certain time periods have expired. These time periods run from the date of conviction or the date that the person was discharged from deferred adjudication community supervision. The following waiting periods will be used in determining applicant's eligibility.

Driving Under the Influence/Driving While Intoxicated/misdemeanor
 Misdemeanor Crimes of Moral Turpitude
 Felony Offenses not involving assaults or domestic violence
 10 years

Potential coaches or officials that may have been convicted or received deferred adjudication community supervision for certain crimes may be totally excluded if the offense was of a sexual nature, a felony assault or felony domestic violence. Potential coaches or officials that may have been convicted or received deferred adjudication community supervision for these offenses can only participate if the appeal panel grants their appeal of ineligibility.

Printed Name:	Signature & Date:
T 1 0100000 7 10011000	Digitality of Date:

Councilmember Milder indicated that he would like to leave out the "attempt to purchase" and "possession" aspects of the draft ordinance upon approval.

After input from Mr. Garza, City Attorney, Councilmember Milder clarified and restated his original motion, calling for approval of the ordinance with the understanding that Section 22.71 (b) (2) will be amended to eliminate "attempt to purchase or possess" from the final ordinance prior to second reading. Councilmember Townsend seconded the amended motion.

Councilmember Lewis clarified with the city attorney that the fine for violation of this ordinance is set at \$500 and that this fine would apply to both the person selling the product to a minor and to any minor purchasing such product.

Both Councilmember Lewis and Mayor Sweet expressed that they are thankful the previously discussed moratorium on businesses selling this products did not come to fruition. Mayor Sweet indicated that he shares Councilman Milder's concerns with regards to these types of products being sold to minors.

Police Chief Mark Moeller indicated he believes his staff will be able to work with the Neighborhood Improvement Services Department on enforcement of this ordinance.

CITY OF ROCKWALL ORDINANCE NO. 14-

AN ORDINANCE OF THE CITY COUNCIL OF THE CITY OF ROCKWALL, TEXAS, AMENDING THE CITY CODE OF ORDINANCES TO ESTABLISH CHAPTER 22, ARTICLE II. OFFENSES REGARDING MINORS, SECTION 22-71. PURCHASE BY MINOR OF E-CIGARETTES, REGULATING THE PURCHASE, SALE, OFFER TO SELL, AND INGESTION OF ANY E-CIGARETTE SMOKING PRODUCT TO OR BY ANY MINOR; PROVIDING A PENALTY; PROVIDING A SEVERABILITY CLAUSE; AND PROVIDING AN EFFECTIVE DATE.

The motion passed by a vote of 5 in favor, 1 against (White), and 1 absent (Pruitt).

3. Discuss and consider amending the Volunteer Coach's Eligibility Policy and take any action necessary.

Andy Hesser, Parks & Recreation Manager, came forth and indicated that there were a couple of outstanding issues which warranted further exploration on the part of staff as a result of the December 16 council meeting. Mr. Hesser indicated that the Park Board had previously recommended that the 'appeal board' be comprised of the city's Police Chief, the Municipal Court Judge, and three individuals from the city's Park Board. City Attorney Frank Garza indicated that he has reviewed this proposed make-up and is recommending the council consider having the Municipal Court Judge, who is appointed by the council, only serve on the appeal board in an advisory / non-voting capacity.

Regarding waiting periods associated with various types of past crimes which may come before the appeal board for consideration, Mr. Hesser indicated that staff will need direction from Council on this if the periods which have been proposed are in need of modification.

Mayor Pro Tem White made a motion to approve the amended Volunteer Coach's Eligibility Policy. Councilmember Lewis seconded the motion.

Discussion ensued regarding modifying some of the waiting period timeframes. Councilmember Townsend indicated he would like to see 3, 5 and 7 year waiting periods

**32** 

in the policy in lieu of the proposed 3, 7 and 10. Brief, additional discussion took place related to the various timeframes, but no subsequent motion was made to change the draft policy as presented.

The motion then passed by a vote of 6 ayes with 1 absent (Pruitt).

Discuss and consider approval of an ordinance amending the Code of Ordinances in Chapter 32 Signs, Article III. Regulations and Requirements, Division 3. Functional Standards, Section 32-233. Changeable Electronic Variable Message Signs (CEVMs) to repeal this section in its entirety and provide for a new section 32-233, and take any action necessary. (1st reading)

Supervisor of Neighborhood Improvement Services (NIS), Cliff Griffin, came forth and offered background information related to this agenda item. Mr. Griffin indicated that staff has researched the brightness of these types of signs. Only about two to three companies in the United States manufacture the type of signs, and staff has spoken with these sign companies to verify that adjustments can be made to affect the brightness level of these signs without hindering the full effectiveness of the signs for the businesses who use them.

Councilmember Lewis asked how bright the Hyundai sign has been when staff measured it. Mr. Griffin indicated when staff measured it during daytime hours, it was at 7450 NITS. One night when staff measured it, it was over 6000 NITS, and it was on a night when the sign was not functioning properly. He stated that he measured this sign one night recently, and it was at 132 NITS. At that level, it was still totally visible at night.

After the discussion, Councilmember Lewis made a motion to approve the ordinance. Councilmember Milder seconded the motion. The ordinance was read as follows:

CITY OF ROCKWALL, TEXAS ORDINANCE NO. 14-xx

AN ORDINANCE OF THE CITY COUNCIL OF THE CITY OF ROCKWALL, TEXAS, AMENDING THE CODE OF ORDINANCES IN CHAPTER 32 SIGNS, ARTICLE III REGULATIONS AND REQUIREMENTS, DIVISION 3. FUNCTIONAL STANDARDS, SECTION 32-233. CHANGEABLE ELECTRONIC VARIABLE MESSAGE SIGNS (CEVM) TO REPEAL THIS SECTION IN ITS ENTIRETY AND PROVIDE FOR A NEW SECTION 32-233; PROVIDING FOR A PENALTY CLAUSE; PROVIDING FOR REPEALING, SAVINGS AND SEVERABILITY CLAUSES; PROVIDING FOR PUBLICATION; AND PROVIDING FOR AN EFFECTIVE DATE OF THIS ORDINANCE.

The motion passed by a vote of 5 in favor, 1 against (White), and 1 absent (Pruitt).

5. Discuss and consider approval of an ordinance amending the Code of Ordinances in Chapter 32 Signs, Article III. Regulations and Requirements, Division 2. Structural Standards, Section 32-204. Wall Signs and Division 6. Specific Sign Regulations, Section 32-306. Wall Signs to eliminate certain provisions regarding wall sign height, and take any action necessary. (1st reading)

Cliff Griffin of the Neighborhood Improvement Services Department provided brief comments related to this proposed ordinance. Councilmember Townsend made a motion to approve the ordinance. Councilmember Milder seconded the motion. The ordinance was read as follows:



# CITY OF ROCKWALL, TEXAS MEMORANDUM

TO: Honorable Mayor and City Council

CC: Rick Crowley, City Manager

Joey Boyd, Assistant City Manager Mary Smith, Assistant City Manager

FROM: Travis E. Sales, Director of Parks and Recreation

**DATE:** January 19, 2021

SUBJECT: Baseball Nations Umpire Agreement for Rockwall Baseball & Softball League

Baseball Nation is requesting to be the primary provider of baseball umpires to the Rockwall Baseball and Softball League. The Parks and Recreation Department has been using Baseball Nation to provide baseball umpires since 2017 and feel we have had a lot of positive feedback from our baseball participants about the quality of umpires they have provided. Under the Umpire Agreement the City would pay \$30 per umpire for games of 50-60 minute length, \$35 per umpire for games of 75 minute length, \$40 per umpire for games of 90 minute length, and \$45 per umpire for games of 105 minute length. Baseball Nation will also provide an Umpire In Charge (UIC) to be on site at all league games to handle any and all rules questions. The UIC will cost \$90 per league game night along with a \$5 scheduling fee per night. Baseball Nation, is owned and operated by James Belt, provides baseball tournaments all over the DFW area. Costs associated with the baseball umpire contract are funded in 12-45-45-0260.01

# Baseball Nation LLC And City of Rockwall

# **Baseball Umpire Contract**

It is hereby understood and agreed this agreement is a legal and binding contract between Baseball Nation, (hereinafter referred to as "BN") and City of Rockwall (hereinafter referred to as "City") this agreement covers youth league baseball and baseball tournament games played within Rockwall, Texas.

# 1. TERM

Starting February 1<sup>st</sup>, 2021 and ending December 1<sup>st</sup>, 2021. With up to three (3) 1-year renewals.

# 2. SCOPE

BN shall be the primary provider of baseball umpires to the City of Rockwall as covered under the terms of this agreement. The City acknowledges this is a non-exclusive agreement and BN may provide similar officiating services to other organizations located in the City. BN also acknowledges that the City of Rockwall may use other umpires if BN cannot supply the required umpires for either youth baseball leagues or on tournament by tournament basis.

BN acknowledges and agrees to give the City priority in umpire assignments, for games played Monday-Friday, during the term of this Agreement. In cases of BN failure to assign an umpire or an umpire's failure to be on the field at the assigned game time, or to contact the City of estimated time of arrival prior to the start of the game, and when the game has been delayed by more than ten minutes, the City may find a substitute umpire(s) for the respective game.

It is understood that BN does not employ or train umpires and/or game officials. BN contracts umpires and/or game officials from multiple associations across Dallas/Fort Worth. If an umpire and/or game official is not properly trained, BN will inform the appropriate association of the inadequacies and require the inadequacies to be resolved in a timely manner. As an independent contractor, all umpires and/or game officials provide their own protective gear. BN will communicate to all associations providing umpires the appropriate uniform (per the City) for each scheduled game. Per the City, all umpires must wear official umpire shirt (same color), gray pants, cap (same color), protective gear and black shoes.

# 3. GAME RATES

\$30.00- 50-60 Minute game with 1 umpire

\$70.00- 75 Minute Game with 2 umpires

\$80.00- 90 Minute Game with 2 umpires

\$90.00-105 Minute game with 2 umpires

BN will schedule two umpires for all games requiring two umpires. However, if for some reason a BN umpire is forced to work a game by himself/herself, that requires two umpires, he or she will be paid time and a half.

# 4. OTHER FEES

The premature ending of a game due to inclement weather or other conditions not in control of the umpires, where the game is considered a complete game by rule, will be sanctioned by the City as a played/completed game. The game rate for a premature ending game will be the same as if the game was played to completion. The game rate for all games that start, regardless of completion, will be charged the same as if the game was played to completion. Suspended games will be charged at a prorated fee to the city.

BN will provide an on-site UIC for all League games. The UIC will be on site to handle any and all rules question and issues. The UIC will be dressed and ready to take the field, but will not take the field unless required. If the UIC does take the field he/she will receive \$45 regardless of the game time limit.

\$5.00 Scheduling fee

\$90.00-UIC- No payment if on the field

# 5. PAYMENT OF FEES

For tournament Umpires BN Will submit an invoice by Monday or next business day at noon following the previous weekend's games, to guarantee a payment is received within a reasonable window of time no more than two weeks.

For league play BN will submit an invoice for half of the leagues scheduled games 1 week after the release of the schedule. At the half way point of each season BN will submit a reconciled invoice for the remainder of the scheduled games.

All checks should be mailed to:

Baseball Nation LLC, 1210 W Scyene RD Ste A Mesquite Texas 75149

All invoices will be emailed to <u>Madison Sisk at (msisk@rockwall.com)</u>. BN will be responsible for payment to the umpires and umpire associations that work City scheduled games.

#### 6. GAME SCHEDULES

BN will be provided a schedule Wednesdaynight by 8:00 PM for any weekend tournament.

#### 7. GAME CANCELLATIONS AND RESCHEDULES

Games cancelled for reasons other than inclement weather, when the City notifies BN more than twenty-four hours prior to game day, will not be assessed a cancellation fee.

A cancellation fee equal to the game fee will be paid to BN for games cancelled due to reasons other than inclement weather or field conditions when City notifies BN less than two hours before game time. Rainouts will be determined by the City and posted to the rainout line no later than 3:00 PM Monday through Friday and 6:30 AM on Saturdays and Sundays. Games cancelled on any given day will not constitute automatic cancellation of games the following day.

If inclement weather forces play to stop during a game, causing games to be postponed it is the responsibility of the umpires to collect all relevant information, allowing us to restart the game at a date TBD. Umpires will also know, understand, and assist city staff with all task related to THOR Guard and our inclement weather policy.

#### 8. EJECTIONS

ALL Game umpires will be required to report to the City any and all ejections and provide details of the situation and cause for the ejection within twenty-four hours of the end of the game in a written report. The City staff member on site for all league games will be available to collect the written report or if incident occurs on Sunday, report shall be emailed to the City at the same time the invoices are sent to the City.

#### 9. RULE CHANGES AND UMPIRE LIABILITY

Any seasonal change to the City Supplemental Rules must be in writing and delivered to the BN (5) days prior to the start of the season. Changes to the rules after the season starts must be presented to the BN in writing (5) days prior to their effective date.

BN will provide proof of insurance, naming the City as an additional insured, with minimum coverage limits of \$1,000,000.00.BN insurance policy shall cover BN on all fields for any and all types of games.

#### **10. CANCELLATION:**

Either party may terminate this contract for convenience by submitting to the other party a written notice of cancellation sixty (60) days prior to the effective date of termination.

#### 11. REVIEW AND EVALUATION:

The City reserves the right to perform umpire and/or game official evaluations throughout the season. The City will share any and all participant feedback upon request.

#### **12. AFFILIATION:**

City and BN agree to be affiliated with the same governing organizations for tournament play if such organizations require them to do so. The City will be affiliated with USSSA. City Reserves the right to offer tournaments under alternative governing bodies.

#### 13. POINT OF CONTACT:

It is hereby acknowledged there must be a single point of contact from each party to this contract for the purpose of coordinating issues dealing with game schedules, umpire assignments, and contractual issues as outlined in this agreement. The contact for each party to this agreement will be the designee of each organization.

#### **14. MISCELLANEOUS**

- (a) <u>Amendments</u>. This Agreement shall not be amended, altered, or changed except by written agreement approved by the City and BN and signed by both Parties.
- (b) <u>Governing Law</u>. This agreement shall be governed by, and construed and enforced in accordance with, the Laws of the State of Texas. Any action or proceeding arising out of or related in any way to this Agreement shall be brought solely in the District Court of Rockwall County, Texas.
- (c) <u>Severability</u>. In the event any provision of this Agreement is held to be unenforceable for any reason; the unenforceability thereof shall not affect the remainder of this Agreement, which shall remain in full force and effect enforceable in accordance with its terms.
- (d) <u>Entire Agreement</u>. This Agreement constitutes the entire agreement of the Parties with respect to the subject matter hereof, and supersedes all proposals or prior agreements, oral or written, and all other communication.

James Belt	Rick Crowley
 Date	 Date

City of Rockwall 385 S. Goliad Rockwall, TX 75087



# CITY OF ROCKWALL, TEXAS MEMORANDUM

TO: Honorable Mayor and City Council

CC: Rick Crowley, City Manager

Joey Boyd, Assistant City Manager Mary Smith, Assistant City Manager

FROM: Travis E. Sales, Director of Parks and Recreation

**DATE:** January 19, 2021

**SUBJECT: Baseball Nation Tournament Contract for Leon Tuttle Athletic Complex** 

Baseball Nation, represented by James Belt, provides baseball tournaments all over the DFW area. Baseball Nation is requesting to utilize Leon Tuttle Athletic Complex for five separate weekend tournaments during the 2021 baseball season. Rockwall Parks and Recreation has entered into agreements with Baseball Nation since 2017 with only positive results to show. Additionally the 5 requested tournament weekends are consistent with what we've agreed to within this agreement in the past. These tournaments are open to all participants wanting to compete in USSSA sanctioned tournament play. Many local Rockwall area teams are familiar with and prefer to play Baseball Nation tournaments.

The relationship has been mutually beneficial and resulted in increased revenues through our concession stand sales and the revenue received from games played at the facility per the agreement. As an example, in 2020 the City of Rockwall received \$28,000 in payments from Baseball Nation from tournaments played at our facility. That is not including the additional sales taken at the concession stand. It is important to note that these tournaments do not conflict with our Rockwall Baseball and Softball League operations. This relationship has been mutually beneficial for both the City of Rockwall and Baseball Nation in providing tournament play opportunities for area teams at our award winning ballpark. City Council is asked to consider approval of the 2021 baseball tournament agreement with Baseball Nation.

#### **AGREEMENT**

This agreement is entered into this \_\_\_\_\_ day of January, 2021 by and between City of Rockwall ("Rockwall") and Baseball Nation LLC ("Baseball Nation").

#### RECITALS

WHEREAS, Baseball Nation operates two indoor baseball facilities located at 1210 W. Scyene Rd., Suite A, Mesquite, Texas and 6151 CR 124, McKinney, Texas ("Indoor Facilities") and three baseball field complexes located at 1410 Wooded Lake Dr., Mesquite, Texas ("Future Telecom Ballpark"), 11911 Rylie Crest Dr., Balch Springs, Texas ("Baseball Nation Ballpark South") and 6151 CR 124, McKinney, Texas ("Aviator Ballpark"). Baseball Nation provides the following products and services to its customers; team formation, private baseball instruction, baseball camps and clinics, baseball leagues, baseball tournaments and other baseball related services; and

**WHEREAS**, Baseball Nation desires to rent Leon Tuttle Park (Fields #1, #2, #3, #4, #5 & #6) on the following dates:

- March 27-28, 2021 | DFW Select Super NIT
- April 10-11, 2021 | Reach The Trees
- April 24-25, 2021 | Longhorn Launch Fest
- May 1-2, 2021 | Make A Wish Invitational
- May 22-23, 2021 | USSSA Global State Championship
- June 12-13, 2021 | USSSA State Championship

**THEREFORE**, City of Rockwall and Baseball Nation hereto agree to the Following:

# Section 1 Duties and Responsibilities

- A. Baseball Nation agrees to pay \$65 per game to Rockwall for every game played at Leon Tuttle Park during the Event.
  - 1. Any game started will be deemed a full game and require the \$65 fee to Rockwall.
  - All parties to this agreement acknowledge and agree that the rental fee is consideration for game use of Leon Tuttle Park by Baseball Nation within the dates and times herein specified.
- B. Baseball Nation agrees to pay \$12 per bag of quick dry used during the Event by Rockwall.

- C. Baseball Nation will handle pre-tournament emails, phone calls, team registration, accepting team payments and collection, telemarketing campaign, and communications to teams regarding Event.
- D. Baseball Nation will provide an on-site director. The on-site director is responsible for checking in teams, collecting owed funds and gate fees, checking team tournament insurance, log in game scores and pitch counts. The on-site director is responsible for handling any team protest, parent conflicts, coach conflicts, umpire conflicts. The on-site director is expected to be at the assign park an hour before the first game and not leave until the end of the last game on each tournament day.
- E. Rockwall agrees to stripe all fields for Saturday pool play as well as Sunday bracket play.
- F. Rockwall agrees to provide temporary pitching mounds for any/all applicable fields and age divisions at Leon Tuttle Park.

### Section 2 Insurance and Indemnification

Baseball Nation will obtain insurance for baseball tournaments held on City property in accordance with this Section.

- A. At least three working (3) days prior to the Event, Baseball Nation shall furnish copies of completed Certificate(s) of Insurance to the City. The certificate(s) or form must have the agent's original signature, including the signer's company affiliation, title and phone number, and be mailed, with copies of all applicable endorsements, directly from the insurer's authorized representative to the City.
- B. Insurance coverage, by companies authorized and admitted to do business in the State of Texas for the amount listed:
  - \$ 500,000 per Occurrence \$1,000,000 Policy Aggregate
- C. Indemnification: Baseball Nation whose services are the subject of this Agreement, agrees to INDEMNIFY AND HOLD CITY, ITS OFFICIALS, OFFICERS, AGENTS AND EMPLOYEES HARMLESS against any and all claims by third parties, lawsuits, judgments, cost, liens, losses, expenses, fees (including reasonable attorney's fees and costs of defense), proceedings, actions, demands, causes of action, liability and suits of any kind and nature, including but not limited to, personal injury (including death), property damage, or other harm for which recovery of damages is sought to the extent ARISING OUT OF A NEGLIGENT ACT, ERROR, OR OMISSION OF TRU, OR ANY OFFICER, DIRECTOR OR EMPLOYEE OF Baseball Nation while in the exercise of performance of services under this Agreement. The INDEMNITY provided for in this paragraph shall not apply to any liability resulting from the NEGLIGENCE of CITY, its officers or employees, in instances where such NEGLIGENCE causes personal injury, death, or property damage

# Section 2 Miscellaneous

- A. Neither party will assign or transfer this agreement without the express written consent of the other party hereto.
- B. This Agreement between the Parties does not constitute a joint venture or partnership of any kind.
- C. The laws of the State of Texas shall govern the validity, performance and enforcement of this agreement. Parties hereto hereby submit to the exclusive jurisdiction of the courts in Rockwall County, Texas.
- D. No oral statements or prior written material not specifically incorporated herein shall be of any force or effect. The parties hereto agree that in entering into this agreement they have relied solely upon the representations and agreements contained herein and no others. This agreement constitutes the whole agreement of the parties and shall not be modified or amended except by a written agreement executed by and delivered to both parties.
- E. The individuals executing this agreement on behalf of Rockwall and Baseball Nation have the authority to execute this agreement on behalf of their organizations.

Agreed to this	day January, 2021.		
		City of Rockwall	
		Rick Crowley, City Manager	
		Baseball Nation LLC	
		James Belt, President	



#### **MEMORANDUM**

TO: Rick Crowley, City Manager

CC: Honorable Mayor and City Council

FROM: Ryan Miller, Director of Planning and Zoning

**DATE:** January 19, 2021

SUBJECT: Z2020-055; SUP FOR A GENERAL RETAIL STORE AT 505 N. GOLIAD

**STREET** 

Attachments

Case Memo

**Development Application** 

**Location Map** 

**HOA Notification Map** 

**Property Owner Notification Map** 

**Property Owner Notification List** 

**Public Notice** 

**Property Owner Notifications** 

Applicant's Letter

Floor Plan

**Draft Ordinance** 

#### Summary/Background Information

Hold a public hearing to discuss and consider a request by Caroline Harklau of Southern Roots, LLC for the approval of an **ordinance** for a *Specific Use Permit (SUP)* allowing a *General Retail Store* on a 0.23-acre parcel of land identified as Lot 1, Block A, TCB Addition, City of Rockwall, Rockwall County, Texas, zoned Planned Development District 50 (PD-50) for Residential-Office (RO) District land uses, situated within the North Goliad Corridor Overlay (NGC OV) District, addressed as 505 N. Goliad Street, and take any action necessary **(1st Reading).** 

#### **Action Needed**

The City Council is being asked to hold a public hearing and [1] approve, [2] approve with condition, or [3] deny the Specific Use Permit (SUP).

PHONE: (972) 771-7745 • EMAIL: PLANNING@ROCKWALL.COM

TO: Mayor and City Council DATE: January 19, 2021

APPLICANT: Caroline Harklau; Southern Roots, LLC

**CASE NUMBER:** Z2020-055; SUP for a General Retail Store at 505 N. Goliad Street

#### **SUMMARY**

Hold a public hearing to discuss and consider a request by Caroline Harklau of Southern Roots, LLC for the approval of a <u>Specific Use Permit (SUP)</u> for a *General Retail Store* on a 0.23-acre parcel of land identified as Lot 1, Block A, TCB Addition, City of Rockwall, Rockwall County, Texas, zoned Planned Development District 50 (PD-50) for Residential-Office (RO) District land uses, situated within the North Goliad Corridor Overlay (NGC OV) District, addressed as 505 N. Goliad Street, and take any action necessary.

#### **BACKGROUND**

The subject property is a 0.23-acre parcel of land identified as Block 20B of the Amick Addition. It is situated within the North Goliad Corridor Overlay (NGC OV) District, and is addressed as 505 N. Goliad Street. Currently situated on the subject property is a 1,916 SF single family home, which according to the Historic Resource Survey -- performed by the City of Rockwall in 2017 -- was constructed circa 1915, and is identified as a Medium Contributing Property (i.e. a property that displays an architectural style, use unusual to construction methods, or for some other reason has a potentially significant historic significance). According to the City's historic zoning maps, the subject property has been zoned Planned Development District 50 (PD-50) for Residential Office (RO) District land uses since August 5, 2002. The intent of the Residential-Office (RO) District is to allow for the conversion of older residential homes into low-intensity professional offices and/or retail businesses, which create a transition from the adjacent residential neighborhoods to more intense land uses or higher intensity thoroughfares. In addition, conversion of the homes in Planned Development District 50 (PD-50) would extend the economic life of these structures. With this being said, on June 3, 2019, the City Council approved a Specific Use Permit (SUP) [i.e. Ordinance No. 19-22] allowing for a restaurant less than 2,000 SF without a drive-through or drive-in to be established. Due to site constraints, the subject property was granted the ability to be classified as a limited service restaurant, which carried a parking requirement of one (1) parking space per 250 SF of building area. This equated to eight (8) parking spaces; however, after reviewing the floor plan for the restaurant only seven (7) parking spaces were required. On June 20, 2019, the Historic Preservation Advisory Board (HPAB) approved a Certificate of Appropriateness (COA) [i.e. H2019-006] for the proposed parking areas and changes to the exterior of the existing building. On June 25, 2019, the Planning and Zoning Commission approved a site plan [i.e. SP2019-015] for the proposed restaurant (i.e. Bonafide Betties Pie Company) on the subject property. This site plan officially converted the use of the property from residential to commercial; however, the restaurant never applied for a Certificate of Occupancy (CO). The property has remained vacant since the completion of the parking lot and changes to the exterior of the existing building.

#### **PURPOSE**

The applicant, Caroline Harklau of Southern Roots, LLC, has submitted a request for a Specific Use Permit (SUP) to allow for a *General Retail Store* within Planned Development District 50 (PD-50). According to the applicant the purpose of this request is to allow for the relocation of a clothing boutique (*i.e. Southern Roots*) from the downtown square to the subject property.

#### ADJACENT LAND USES AND ACCESS

The subject property is located at 505 N. Goliad Street. The land uses adjacent to the subject property are as follows:

- North: Directly north of the subject property is a local boutique (i.e. Hallie B's), situated on a 0.2296-acre parcel of land. This business is being operated under a Specific Use Permit (SUP) [Ordinance No. 20-28; S-229] allowing a General Retail Store and Hair Salon and/or Manicurist, and is zoned Planned Development District 50 (PD-50) for Residential Office (RO) District land uses. Beyond this property is a continuation of Planned Development District 50 (PD-50).
- South: Directly south of the subject property are two (2) parcels of vacant land (i.e. a 0.420-acre parcel of land identified as Lot 1, Block A, Hazel and Olive Addition and a 0.2065-acre parcel of land identified as Lot 21, Block 19C, of the Amick Addition). These properties are zoned Planned Development District 50 (PD-50) for Residential Office (RO) District land uses. Beyond this is the couplet or split dividing N. Goliad Street [SH-205] into N. Goliad Street and N. Alamo Street. This roadway is identified as a P3U (i.e. principal arterial, three [3] lane, divided roadway) -- in both directions -- on the Master Thoroughfare Plan contained in the OURHometown Vision 2040 Comprehensive Plan.
- East: Directly east of the subject property is N. Goliad Street [SH-205], which is identified as a M4U-M (i.e. modified major collector, four [4] lane, undivided roadway) on the Master Thoroughfare Plan contained in the OURHometown Vision 2040 Comprehensive Plan. East of this is a General Retail store (i.e. The Lakeside Florist) and a single-family residential home located along N. Goliad Street. Both properties are zoned Planned Development District 50 (PD-50) for Residential Office District (RO) land uses.
- <u>West</u>: Directly west of the subject property are two (2) single-family homes zoned Single-Family 7 (SF-7) District. Beyond this is N. Alamo Street, which is classified as a *Minor Collector* on the City's Master Thoroughfare Plan contained in the OURHometown Vision 2040 Comprehensive Plan. Beyond this are properties zoned Single-Family 10 (SF-10) District.

#### CHARACTERISTICS OF THE REQUEST

Southern Roots is currently located at 102 E. Rusk Street, and is planning to relocate to a larger facility at 505 N. Goliad Street. This location is located with Planned Development District 50 (PD-50), which has an underlying zoning of Residential Office (RO) District. According to Article 04, *Permissible Uses*, of the Unified Development Code (UDC), the Residential Office (RO) District requires a Specific Use Permit (SUP) for the *General Retail Store* land use. The parking requirement for a *General Retail Store* is calculated at one (1) parking space per 250 SF of area, which would require eight (8) parking spaces [i.e. 1916 SF/250 SF = 8 Parking Spaces]; however, based on floor plan provided by the applicant, staff was able to adjust the retail square footage to only require a total of seven (7) parking spaces for the site. This is similar to how the parking was calculated for the approved site plan [Case No. SP2019-015], which involved a limited service restaurant at the same parking ratio. Staff has included a copy of the floor plan and an operational condition to the Specific Use Permit (SUP) ordinance requiring that the second floor only be used for storage purposes.

#### **CONFORMANCE WITH THE CITY'S CODES**

Based on the approved site plan [Case No. SP2019-015] the subject property is in conformance with all density and dimensional requirements stipulated by the Unified Development Code (UDC).

#### INFRASTRUCTURE

The subject property will not require any additional infrastructure to be constructed as a result of the approval of this Specific Use Permit (SUP).

#### STAFF ANALYSIS

The intent of the Residential-Office (RO) District is to allow for the conversion of older residential homes into low-intensity professional office and/or retail businesses. This creates a transition from the adjacent residential neighborhoods to more intense land uses or higher intensity thoroughfares. In addition, conversion of this home would extend the economic life of the structure. The use as a *General Retail Store* is consistent with other properties in the district, and the property directly north of the subject property has successfully operated a similar business since 2013. Included in the attached packet is a concept plan, floor plan, and a draft ordinance containing regulations for the proposed land use. Based on staff's review, the

applicant's request does appear to be consistent with the intent of the district; however, the approval of a Specific Use Permit (SUP) is a discretionary decision for the City Council pending a recommendation from the Planning and Zoning Commission.

#### **NOTIFICATIONS**

On December 22, 2020, staff mailed 92 notices to property owners and residents within 500-feet of the subject property. There are no Home Owners Associations (HOA's) or Neighborhood Organizations within 1,500-feet of the subject property participating in the Neighborhood Notification Program. Additionally, staff posted a sign on the subject property, and advertised the public hearings in the Rockwall Herald Banner as required by the Unified Development Code (UDC). At the time this report was drafted, staff had received the following:

- (1) Four (4) property owner notifications from a six (6) property owners within the notification area (*i.e.* within the 500-foot buffer) in favor of the applicant's request.
- (2) One (1) online *Zoning & Specific Use Permit Input Form* from a property owner within the notification area (*i.e. within the 500-foot buffer*) in favor of the applicant's request.

#### **CONDITIONS OF APPROVAL**

If the City Council chooses to approve the applicant's request for a Specific Use Permit (SUP) allowing a *General Retail Store*, then staff would propose the following conditions of approval:

- (1) The applicant shall be responsible for maintaining compliance with the operational conditions contained in the SUP ordinance and summarized as follows:
  - a) The General Retail Store shall generally conform to the Concept Plan depicted in Exhibit 'B' of this ordinance;
  - b) The operation of the *General Retail Store* shall be limited to the area on the first floor and shall generally conform to the *Floor Plan* depicted in *Exhibit 'C'* of this ordinance;
  - c) The use of the second-floor area shall be limited to storage only. Any other use will require the approval of an amendment to this Specific Use Permit (SUP) and will require additional parking spaces to be added to the subject property;
  - d) Parking along, adjacent to, or in the right-of-way of N. Goljad Street [SH-205] shall be prohibited; and.
  - e) Parking in the front of the building (i.e. between the front façade of the building and the right-of-way of N. Goliad Street [SH-205]) shall be prohibited.
- (2) Any construction resulting from the approval of this Specific Use Permit (SUP) shall conform to the requirements set forth by the Unified Development Code (UDC), the International Building Code (IBC), the Rockwall Municipal Code of Ordinances, city adopted engineering and fire codes and with all other applicable regulatory requirements administered and/or enforced by the state and federal government.

#### PLANNING AND ZONING COMMISSION

On January 12, 2021, the Planning and Zoning Commission approved a motion to recommend approval of the Specific Use Permit (SUP) to allow for General Retail Store with the conditions of approval by a vote of 7-0.



#### **DEVELOPMENT APPLICATION**

City of Rockwall Planning and Zoning Department 385 S. Goliad Street Rockwall, Texas 75087

PLANNING & ZONING CASE NO.	22020-055
<b>NOTE:</b> THE APPLICATION IS NOT CO	ONSIDERED ACCEPTED BY THE
CITY UNTIL THE PLANNING DIRECT	
SIGNED BELOW.	

CITY ENGINEER:

Please check the appropriate box below to indicate the type of development request [SELECT ONLY ONE BOX]:

[ ] Preliminary Pl [ ] Final Plat (\$300.0 [ ] Replat (\$300.0 [ ] Amending or I [ ] Plat Reinstate Site Plan Applicat [ ] Site Plan (\$250	100.00 + \$15.00 Acre) <sup>1</sup> at (\$200.00 + \$15.00 Acre) <sup>1</sup> 0.00 + \$20.00 Acre) <sup>1</sup> 00 + \$20.00 Acre) <sup>1</sup> Winor Plat (\$150.00) ment Request (\$100.00)			X Specific Use PD Developr Other Application Tree Remov. Survival are a specific use Votes: I In determining the	ge (\$200.00 + \$15.00 Permit (\$200.00 + \$15.00 ment Plans (\$200.000 con Fees: al (\$75.00) quest (\$100.00) me fee, please use the expression	15.00 Acre) <sup>1</sup>
PROPERTY INFO	RMATION [PLEASE PRINT	ŋ				
Address	505 NOR	ETH GOL	IA	D		
Subdivision					Lot	Block
General Location						
ZONING, SITE P	LAN AND PLATTING I	NFORMATION [PL	EASE F	PRINT]		
Current Zoning				Current Use		
Proposed Zoning				Proposed Use		
Acreage		Lots [Curren	t]		Lots [Pro	posed]
[ ] SITE PLANS AND	PLATS: By checking this box yo	ou acknowledge that due	to the	passage of <u>HB3167</u>	the City no longer has	flexibility with regard to its approva
	re to address any of staff's com					
OWNER/APPLIC	CAROLINE H	MATION [PLEASE PRIN	T/CHE	120 20 00 000 0000	ITACT/ORIGINAL SIGN	IATURES ARE REQUIRED]
	CAROLINE H			[ ] Applicant  Contact Person		
Address	102 E. RUSK	IIIKKENO		Address		
	IOD L. KUDI					
City, State & Zip	ROCKWALL,	TX 75087	C	City, State & Zip		
Phone	972.333.384	44		Phone		
E-Mail	hersouthernro	ots@gmail.	or	) E-Mail		
NOTARY VERIFIC Before me, the undersig	CATION resources	^ '	2		Owner] the undersig	ned, who stated the information on
cover the cost of this app that the City of Rockwal	n the owner for the purpose of t dication, has been paid to the Ci I (i.e. "City") is authorized and p any copyrighted information sub	ity of Rockwall on this the permitted to provide infor	matio	_ day of	is application to the p	application fee of \$ \begin{aligned} \text{Q\subsets} & \text{\text{N}} \\ \text{L} & By signing this application, I agree ublic. The City is also authorized and d or in response to a request for public
	d seal of office on this the	day of Decem	our	, 2020.	THE R. Y. P. U.S.	DENISE A GANG
Motor Diskling	Owner's Signature	aflan	~		The state of the s	Notary Public STATE OF TEXAS ID# 12907165-3 My Comm. Exp. JUL. 30, 2024
-	nd for the State of Texas	Sin			Wy Commissi	on Expires





# City of Rockwall

Planning & Zoning Department 385 S. Goliad Street Rockwall, Texas 75032 (P): (972) 771-7745 (W): www.rockwall.com The City of Rockwall GIS maps are continually under development and therefore subject to change without notice. While we endeavor to provide timely and accurate information, we make no guarantees. The City of Rockwall makes no warranty, express or implied, including warranties of merchantability and fitness for a particular purpose. Use of the information is the sole responsibility of the user.

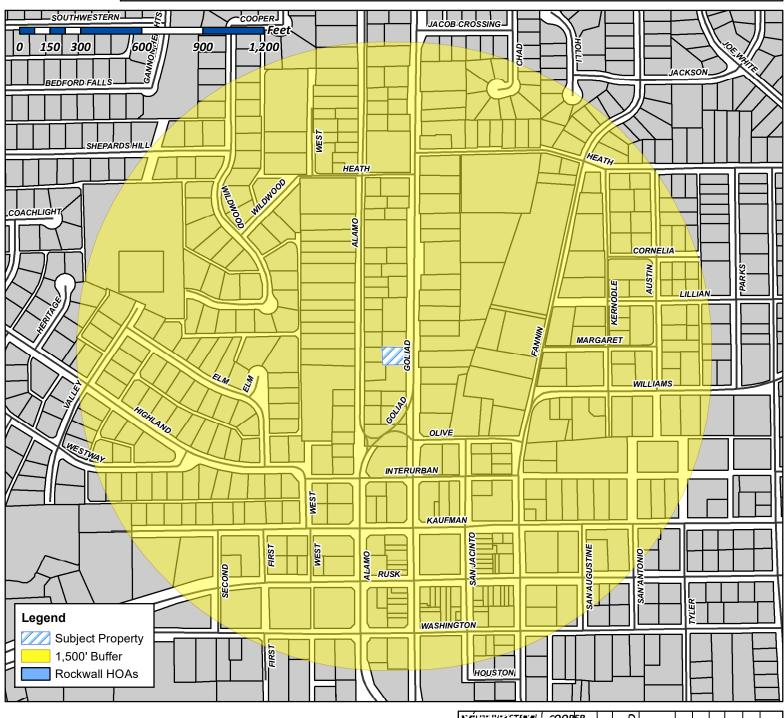




### City of Rockwall

Planning & Zoning Department 385 S. Goliad Street Rockwall, Texas 75087 (P): (972) 771-7745 (W): www.rockwall.com The City of Rockwall GIS maps are continually under development and therefore subject to change without notice. While we endeavor to provide timely and accurate information, we make no guarantees. The City of Rockwall makes no warranty, express or implied, including warranties of merchantability and fitness for a particular purpose. Use of the information is the sole responsibility of the user.





Case Number: Z2020-055

Case Name: SUP for a General Retail Store

Case Type: Zoning

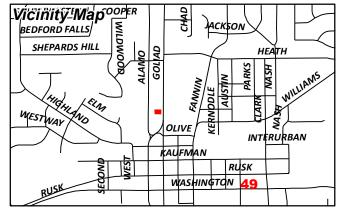
**Zoning:** Planned Development District 50

(PD-50)

Case Address: 505 N. Goliad Street

Date Created: 12/19/2020

For Questions on this Case Call (972) 771-7745

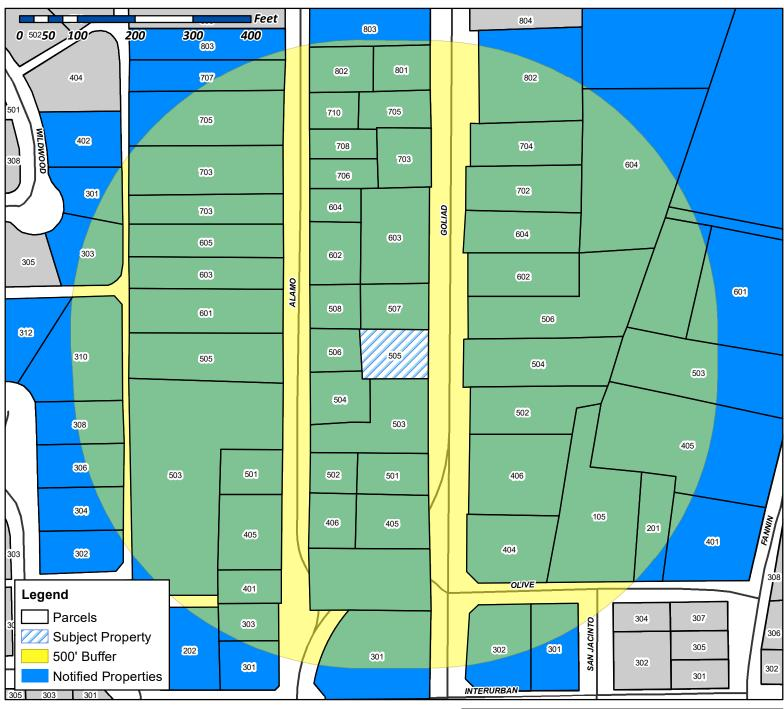




### City of Rockwall

Planning & Zoning Department 385 S. Goliad Street Rockwall, Texas 75087 (P): (972) 771-7745 (W): www.rockwall.com The City of Rockwall GIS maps are continually under development and therefore subject to change without notice. While we endeavor to provide timely and accurate information, we make no guarantees. The City of Rockwall makes no warranty, express or implied, including warranties of merchantability and fitness for a particular purpose. Use of the information is the sole responsibility of the user.





Case Number: Z2020-055

Case Name: SUP for a General Retail Store

Case Type: Zoning

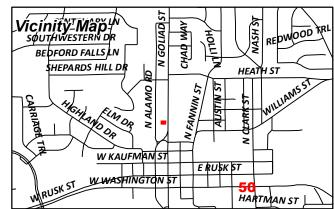
**Zoning:** Planned Development District 50

(PD-50)

Case Address: 505 N. Goliad Street

Date Created: 12/19/2020

For Questions on this Case Call (972) 771-7745





BARKER PERRY H & ELIZABETH D 104 SCENIC DR HEATH, TX 75032 R & S OPERATING CO LP 105 OLIVEST ROCKWALL, TX 75087 TEEL BRITTON & BARBARA 10925 ROCKSTONE DR BALCH SPRINGS, TX 75180

WAGNER GERALD P 112 LOS PECES GUN BARRELL, TX 75156 R & S OPERATING CO LP 11508 ROYALSHIRE DR DALLAS, TX 75230 WRIGHT JOHN M & SUSAN L 1605 SEASCAPE CT ROCKWALL, TX 75087

MEYERS STUART A & BRENDA S 1614 S LAKESHORE DR ROCKWALL, TX 75087 CRAWFORD STEVE 1709 GASLIGHT CT SEABROOK, TX 77586 BLACK SHIRLEY M 1924 PALMETTO ISLE DR MT. PLEASANT, SC 29466

ODOM JAY & ALISON 201 OLIVE ST ROCKWALL, TX 75087 DAVENPORT RENTAL PROPERTIES LLC 202 INTERURBAN ST ROCKWALL, TX 75087 PEOPLES DOSVILLE 208 W HEATH ST ROCKWALL, TX 75087

WARDELL JAKE P AND MEREDITH K 215 GRIFFIN AVE. ROYSE CITY, TX 75189 ROCKWALL RUSTIC RANCH LLC 240 WILLOWCREST ROCKWALL, TX 75032 BEDFORD TERRI W 301 N ALAMO RD ROCKWALL, TX 75087

FERRIS BETH 301 WILDWOOD LN ROCKWALL, TX 75087 WATCHMEN REAL ESTATE LLC 301 N GOLIAD ST ROCKWALL, TX 75087 JOY LUTHERAN CHURCH 301 N SAN JACINTO ROCKWALL, TX 75087

REILLY KELSEY AND DAVID 302 ELM DRIVE ROCKWALL, TX 75087 JOY LUTHERAN CHURCH 302 N GOLIAD ST ROCKWALL, TX 75087 LEAL CAROL RHEA & ROLAND 303 N ALAMO RD ROCKWALL, TX 75087

ANGLE GLENDA ANNE 303 WILDWOOD LN ROCKWALL, TX 75087 GLASS KATHLEEN J 304 ELM DR ROCKWALL, TX 75087 BELL MARY NELL 306 ELM DR ROCKWALL, TX 75087

WATCHMEN REAL ESTATE LLC 3077 N GOLIAD ROCKWALL, TX 75087 SCHWEIKERT FERN ELLEN 308 ELM DR ROCKWALL, TX 75087 GATES CHARLES H & BRENDA F 310 ELM DR ROCKWALL, TX 75087

SMITH MARY SUE 312 ELM DR ROCKWALL, TX 75087 SWIERCINSKY JOSHUA L 3922 MEDITERRANEAN ST ROCKWALL, TX 75087 KILLION OLIN R 401 N ALAMO ROCKWALL, TX 75087

J-PEG PROPERTIES LLC 401 N FANNIN ST ROCKWALL, TX 75087	MORENO ANTONIO AND SUZANNE T 402 WILDWOOD LANE ROCKWALL, TX 75087	LAND HEADQUARTERS COMPANY INC C/O FAIR ROAD PROPERTIES INC 404 N GOLIAD ROCKWALL, TX 75087
ODOM JAY & ALISON	KILLION OLIN R & AGATHA	STATE OF TEXAS
405 N FANNIN STREET	405 N ALAMO	405 N GOLIAD
ROCKWALL, TX 75087	ROCKWALL, TX 75087	ROCKWALL, TX 75087
JONES GERWYN AND JANE	ROCKWALL RUSTIC RANCH LLC	DAVENPORT RENTAL PROPERTIES LLC
406 N ALAMO ROAD	406 N GOLIAD	474 KEYSTONE BEND
ROCKWALL, TX 75087	ROCKWALL, TX 75087	HEATH, TX 75032
TREVINO BERTHA & LOUIS	MILDER SCOTT & LESLIE	ROMO SEAN R AND STACEY M
4917 SAINT JAMES CT	501 CAMP CREEK RD	501 N ALAMO
MESQUITE, TX 75150	ROCKWALL, TX 75087	ROCKWALL, TX 75087
STATE OF TEXAS	SMITH MARY SUE	CTC TEXAN PROPERTIES LLC
501 N GOLIAD	502 W RUSK ST	502 N ALAMO
ROCKWALL, TX 75087	ROCKWALL, TX 75087	ROCKWALL, TX 75087
BLACK SHIRLEY M	KILLION OLIN R	ODOM JAY & ALISON
502 N GOLIAD	503 N ALAMO	503 N FANNIN ST
ROCKWALL, TX 75087	ROCKWALL, TX 75087	ROCKWALL, TX 75087
CONSELMAN EQUITIES LLC	BYRUM RICKY CONN AND JO ANN	CRAWFORD STEVE
503 N GOLIAD ST	504 N ALAMO RD	504 N GOLIAD
ROCKWALL, TX 75087	ROCKWALL, TX 75087	ROCKWALL, TX 75087
TUCKER PAMELA 505 N ALAMO RD ROCKWALL, TX 75087	POINTER PRICE AND MANUEL LOZANO 505 N GOLIAD ROCKWALL, TX 75087	LAYTON ERIC A 506 N ALAMO ROCKWALL, TX 75087
MEYERS STUART A & BRENDA S	FLEMING HALLIE B	PATEL ASMINI BHAVIK
506 N GOLIAD	507 N GOLIAD	508 N ALAMO RD
ROCKWALL, TX 75087	ROCKWALL, TX 75087	ROCKWALL, TX 75087
RNDI COMPANIES INC	FANG PROPERTIES LLC	ROMO SEAN R AND STACEY M
519 E INTERSATE 30 # 157	536 LOMA VISTA	544 LAUREL LN
ROCKWALL, TX 75087	HEATH, TX 75032	FATE, TX 75087

HALL DOUGLAS A & MARCI	TREVINO BERTHA & LOUIS	CARDENAS CECILIO & CARMEN
601 N FANNIN ST	601 N ALAMO	602 N ALAMO ROAD
ROCKWALL, TX 75087	ROCKWALL, TX 75087	ROCKWALL, TX 75087
CRISWELL BARBARA	HAMILTON JOANN	WRIGHT JOHN M & SUSAN L
602 N GOLIAD	603 N ALAMO RD	603 N GOLIAD
ROCKWALL, TX 75087	ROCKWALL, TX 75087	ROCKWALL, TX 75087
DOMINGUEZ, JOSE AND JOHANNA	CRISWELL BARBARA	RNDI COMPANIES INC
604 N ALAMO RD	604 N GOLIAD	605 N ALAMO
ROCKWALL, TX 75087	ROCKWALL, TX 75087	ROCKWALL, TX 75087
CTC TEXAN PROPERTIES LLC	SMITH G DAVID	IRBY DENNIS
7005 CHASE OAKS BLVD SUITE 180	702 N GOLIAD ST	703 N GOLIAD ST
PLANO, TX 75025	ROCKWALL, TX 75087	ROCKWALL, TX 75087
PEOPLES DOSVILLE	BARKER PERRY H & ELIZABETH D	J-PEG PROPERTIES LLC
703 N ALAMO RD	703 N ALAMO RD	704 N GOLIAD
ROCKWALL, TX 75087	ROCKWALL, TX 75087	ROCKWALL, TX 75087
BARKER PERRY H & ELIZABETH D	WAGNER GERALD P	TEEL BRITTON & BARBARA
705 N ALAMO RD	705 N GOLIAD ST	706 N ALAMO
ROCKWALL, TX 75087	ROCKWALL, TX 75087	ROCKWALL, TX 75087
CALABRESE CORINNA RAE	WARDELL JAKE P AND MEREDITH K	SWIERCINSKY JOSHUA L
707 N ALAMO RD	708 N ALAMO	710 N ALAMO
ROCKWALL, TX 75087	ROCKWALL, TX 75087	ROCKWALL, TX 75087
CRISWELL BARBARA	CHRISTENSEN VALERIE	GUEVARA CARLOS & MONICA A
7110 HUNT LANE	801 N GOLIAD	802 N ALAMO RD
ROCKWALL, TX 75087	ROCKWALL, TX 75087	ROCKWALL, TX 75087
CONSELMAN EQUITIES LLC	KUCERA TIMOTHY M	MILDER SCOTT & LESLIE
802 N GOLIAD	803 N ALAMO RD	803 N GOLIAD ST
ROCKWALL, TX 75087	ROCKWALL, TX 75087	ROCKWALL, TX 75087
KILLION OLIN R & AGATHA 8709 DALROCK RD ROWLETT, TX 75089	POINTER PRICE AND MANUEL LOZANO 906 N GOLIAD STREET ROCKWALL, TX 75087	CONSELMAN EQUITIES LLC PO BOX 2284 ROCKWALL, TX 75087

LAND HEADQUARTERS COMPANY INC C/O FAIR ROAD PROPERTIES INC PO BOX 69 KEY BISCAYNE, FL 33149

LAYTON ERIC A PO BOX 998 ROCKWALL, TX 75087

You are hereby notified that the City of Rockwall Planning and Zoning Commission and City Council will consider the following application:

#### Case No. Z2020-055: Specific Use Permit for a General Retail Store

Hold a public hearing to discuss and consider a request by Caroline Harklau of Southern Roots, LLC for the approval of a Specific Use Permit (SUP) for a General Retail Store on a 0.23-acre parcel of land identified as Lot 1, Block A, TCB Addition, City of Rockwall, Rockwall County, Texas, zoned Planned Development District 50 (PD-50) for Residential-Office (RO) District land uses, situated within the North Goliad Corridor Overlay (NGC OV) District, addressed as 505 N. Goliad Street, and take any action necessary.

For the purpose of considering the effects of such a request, the Planning and Zoning Commission will hold a public hearing on <u>Tuesday, January 19, 2021 at 6:00 PM</u>, and the City Council will hold a public hearing on <u>Tuesday, January 19, 2021 at 6:00 PM</u>. These hearings will be held in the City Council Chambers at City Hall, 385 S. Goliad Street.

As an interested property owner, you are invited to attend these meetings. If you prefer to express your thoughts in writing please return the form to:

#### **David Gonzales**

Rockwall Planning and Zoning Dept. 385 S. Goliad Street Rockwall, TX 75087

You may also email your comments to the Planning Department at planning@rockwall.com. If you choose to email the Planning Department please include your name and address for identification purposes.

Your comments must be received by <u>Tuesday, January 19, 2021 at 4:00 PM</u> to ensure they are included in the information provided to the City Council.

Sincerely,

Ryan Miller, AICP
Director of Planning & Zoning

MORE INFORMATION ON THIS CASE CAN BE FOUND AT: https://sites.google.com/site/rockwallplanning/development/development-cases

TO GO DIRECTLY

TO THE WEBSITE

MORE IN ORIGINATION ON THIS GASE OAN BET GOND AT. https://sites.google.com/site/rockwaiplaining/development-cases
PLEASE RETURN THE BELOW FORM
Case No. Z2020-055: Specific Use Permit for a General Retail Store
Please place a check mark on the appropriate line below:
☐ I am in favor of the request for the reasons listed below.
☐ I am opposed to the request for the reasons listed below.
Name:
Address:

Tex. Loc. Gov. Code, Sec. 211.006 (d) If a proposed change to a regulation or boundary is protested in accordance with this subsection, the proposed change must receive, in order to take effect, the affirmative vote of at least three-fourths of all members of the governing body. The protest must be written and signed by the owners of at least 20 percent of either: (1) the area of the lots or land covered by the proposed change; or (2) the area of the lots or land immediately adjoining the area covered by the proposed change and extending 200 feet from that area.

PLEASE SEE LOCATION MAP OF SUBJECT PROPERTY ON THE BACK OF THIS NOTICE

You are hereby notified that the City of Rockwall Planning and Zoning Commission and City Council will consider the following application:

Case No. Z2020-055: Specific Use Permit for a General Retail Store

PLEASE RETURN THE BELOW FORM . - . - . - . - . - . -

Case No. Z2020-055: Specific Use Permit for a General Retail Store

702 N. GOLLAD

Hold a public hearing to discuss and consider a request by Caroline Harklau of Southern Roots, LLC for the approval of a Specific Use Permit (SUP) for a General Retail Store on a 0.23-acre parcel of land identified as Lot 1, Block A, TCB Addition, City of Rockwall, Rockwall County, Texas, zoned Planned Development District 50 (PD-50) for Residential-Office (RO) District land uses, situated within the North Goliad Corridor Overlay (NGC OV) District, addressed as 505 N. Goliad Street, and take any action necessary.

For the purpose of considering the effects of such a request, the Planning and Zoning Commission will hold a public hearing on <u>Tuesday, January 19, 2021 at 6:00 PM</u>, and the City Council will hold a public hearing on <u>Tuesday, January 19, 2021 at 6:00 PM</u>. These hearings will be held in the City Council Chambers at City Hall, 385 S. Goliad Street.

As an interested property owner, you are invited to attend these meetings. If you prefer to express your thoughts in writing please return the form to:

#### **David Gonzales**

Rockwall Planning and Zoning Dept. 385 S. Goliad Street Rockwall, TX 75087

You may also email your comments to the Planning Department at planning@rockwall.com. If you choose to email the Planning Department please include your name and address for identification purposes.

Your comments must be received by <u>Tuesday, January 19, 2021 at 4:00 PM</u> to ensure they are included in the information provided to the City Council.

Sincerely,

Address:

Ryan Miller, AICP Director of Planning & Zoning

MORE INFORMATION ON THIS CASE CAN BE FOUND AT: https://sites.google.com/site/rockwallplanning/development/development-cases

Please-place a check mark on the appropriate line below:

| I am in favor of the request for the reasons listed below.

| I am opposed to the request for the reasons listed below.

| THIS AREA/NEIGHBOR HOOD IS SUITABLE FOR THIS USE. NO REASON TO NOT MUCH THIS TO HAPPEN.

| Name: G.DAVID SMITH

Tex. Loc. Gov. Code, Sec. 211.006 (d) If a proposed change to a regulation or boundary is protested in accordance with this subsection, the proposed change must receive, in order to take effect, the affirmative vote of at least three-fourths of all members of the governing body. The protest must be written and signed by the owners of at least 20 percent of either: (1) the area of the lots or land covered by the proposed change; or (2) the area of the lots or land immediately adjoining the area covered by the proposed change and extending 200 feet from that area.

PLEASE SEE LOCATION MAP OF SUBJECT PROPERTY ON THE BACK OF THIS NOTICE

TO GO DIRECTLY

TO THE WERSITE

You are hereby notified that the City of Rockwall Planning and Zoning Commission and City Council will consider the following application:

#### Case No. Z2020-055: Specific Use Permit for a General Retail Store

Hold a public hearing to discuss and consider a request by Caroline Harklau of Southern Roots, LLC for the approval of a Specific Use Permit (SUP) for a General Retail Store on a 0.23-acre parcel of land identified as Lot 1, Block A, TCB Addition, City of Rockwall, Rockwall County, Texas, zoned Planned Development District 50 (PD-50) for Residential-Office (RO) District land uses, situated within the North Goliad Corridor Overlay (NGC OV) District, addressed as 505 N. Goliad Street, and take any action necessary.

For the purpose of considering the effects of such a request, the Planning and Zoning Commission will hold a public hearing on <u>Tuesday, January 19, 2021 at 6:00 PM</u>. These hearings will be held in the City Council Chambers at City Hall, 385 S. Goliad Street.

As an interested property owner, you are invited to attend these meetings. If you prefer to express your thoughts in writing please return the form to:

#### **David Gonzales**

Rockwall Planning and Zoning Dept. 385 S. Goliad Street Rockwall, TX 75087

You may also email your comments to the Planning Department at planning@rockwall.com. If you choose to email the Planning Department please include your name and address for identification purposes.

Your comments must be received by <u>Tuesday, January 19, 2021 at 4:00 PM</u> to ensure they are included in the information provided to the City Council.

Sincerely,

Ryan Miller, AICP
Director of Planning & Zoning

MORE INFORMATION ON THIS CASE CAN BE FOUND AT: https://sites.google.com/site/rockwallplanning/development/development-cases

PLEASE RETURN THE BELOW FORM	
Case No. Z2020-055: Specific Use Permit for a General Retail Store	
Please place a check mark on the appropriate line below:	
I am in favor of the request for the reasons listed below.	
☐ I am opposed to the request for the reasons listed below.	
Great use for this property. Rockwall should install sidewalks or east side of N. Goliad all the way to the Thoms Thums shopping ( + let N Goliad develop Organically as full retail.  Rockwall needs to expand the mon-residential tax base.  Name: Dr Strant Mayor  Address: 506 N. Goliad	1 the
east side of N. Goliad all the way to the Thoms Thums shopping	Enter
+ let N Golied develop Organically as full retail.	
Rockvall needs to expand the non-residential tax base.	er y
Name: Dr Strart Mayor	
Address: 506 N. Crolind	

Tex. Loc. Gov. Code, Sec. 211.006 (d) If a proposed change to a regulation or boundary is protested in accordance with this subsection, the proposed change must receive, in order to take effect, the affirmative vote of at least three-fourths of all members of the governing body. The protest must be written and signed by the owners of at least 20 percent of either. (1) the area of the lots or land covered by the proposed change; or (2) the area of the lots or land immediately adjoining the area covered by the proposed change and extending 200 feet from that area.

PLEASE SEE LOCATION MAP OF SUBJECT PROPERTY ON THE BACK OF THIS NOTICE

USE THIS QR CODE

TO THE WEBSITE

Case No. Z2020-055: Specific Use Permit for a General Retail Store  Please place a check mark on the appropriate line below:  I am in favor of the request for the reasons listed below.  I am opposed to the request for the reasons listed below.
We have property at 401, 405, 503 Alamo
Name: Olin + Agatha Killion  Address: 8709 Dalrock Rd. Rowlett TX.  Tex. Loc. Gov. Code, Sec. 211.006 (d) If a proposed change to a regulation or boundary is protested in accordance with this subsection, the proposed change must receive, order to take effect, the affirmative vote of at least three-fourths of all members of the governing body. The protect must be written and signed by the governing body.

Tex. Loc. Gov. Code, Sec. 211.006 (d) If a proposed change to a regulation or boundary is protested in accordance with this subsection, the proposed change must receive, in order to take effect, the affirmative vote of at least three-fourths of all members of the governing body. The protest must be written and signed by the owners of at least 20 percent of either: (1) the area of the lots or land covered by the proposed change; or (2) the area of the lots or land immediately adjoining the area covered by the proposed change and extending 200 feet from that area.

PLEASE SEE LOCATION MAP OF SUBJECT PROPERTY ON THE BACK OF THIS NOTICE

You are hereby notified that the City of Rockwall Planning and Zoning Commission and City Council will consider the following application:

#### Case No. Z2020-055: Specific Use Permit for a General Retail Store

Hold a public hearing to discuss and consider a request by Caroline Harklau of Southern Roots, LLC for the approval of a Specific Use Permit (SUP) for a General Retail Store on a 0.23-acre parcel of land identified as Lot 1, Block A, TCB Addition, City of Rockwall, Rockwall County, Texas, zoned Planned Development District 50 (PD-50) for Residential-Office (RO) District land uses, situated within the North Goliad Corridor Overlay (NGC OV) District, addressed as 505 N. Goliad Street, and take any action necessary.

For the purpose of considering the effects of such a request, the Planning and Zoning Commission will hold a public hearing on <u>Tuesday, January 19, 2021 at 6:00 PM</u>, and the City Council will hold a public hearing on <u>Tuesday, January 19, 2021 at 6:00 PM</u>. These hearings will be held in the City Council Chambers at City Hall, 385 S. Goliad Street.

As an interested property owner, you are invited to attend these meetings. If you prefer to express your thoughts in writing please return the form to:

#### **David Gonzales**

Rockwall Planning and Zoning Dept. 385 S. Goliad Street Rockwall, TX 75087

You may also email your comments to the Planning Department at planning@rockwall.com. If you choose to email the Planning Department please include your name and address for identification purposes.

Your comments must be received by <u>Tuesday, January 19, 2021 at 4:00 PM</u> to ensure they are included in the information provided to the City Council.

Sincerely,

Ryan Miller, AICP Director of Planning & Zoning USE THIS OR CODE
TO GO DIRECTLY
TO THE WEBSITE

MORE INFORMATION ON THIS CASE CAN BE FOUND AT: https://sites.google.com/site/rockwallplanning/development/development-cases

PLEASE RETURN THE BELOW FORM - •

Case No. Z2020-055: Specific Use Permit for a General Retail Store

Please place a check mark on the appropriate line below:

am in favor of the request for the reasons listed below.

□ I am opposed to the request for the reasons listed below.

# SO EXCITED WILL, BRING SO MUCH TO THE COMMUNITY & EXTEND THE FUN U

Name:

Address:

HARLIE Fleming 507 N Gollad 8+

Rolling (1

N 75087

Tex. Loc. Gov. Code, Sec. 211.006 (d) If a proposed change to a regulation or boundary is protested in accordance with this subsection, the proposed change must receive, in order to take effect, the affirmative vote of at least three-fourths of all members of the governing body. The protest must be written and signed by the owners of at least 20 percent of either: (1) the area of the lots or land covered by the proposed change; or (2) the area of the lots or land immediately adjoining the area covered by the proposed change and extending 200 feet from that area.

PLEASE SEE LOCATION MAP OF SUBJECT PROPERTY ON THE BACK OF THIS NOTICE

# Zoning & Specific Use Permit Input Form

Rustic Ranch, LLC

Case Number *  Please provide the Case Reference Number of the Zoning or Specific Use Permit (SUP) request that you are providing input on (Example: Z2019-001).  Z2020-055
Please place a check mark on the appropriate line below: *
✓ I am in favor of the request.
I am in opposition to the request.
Please provide any additional information concerning your support or opposition to the request.  Support
Respondent Information Please provide your information.
First Name *  Rockwall
Last Name *

Address *	
406 N Goliad	
City *	
Rockwall	
State *	
TX	
Zip Code *	
75087	
Email Address *	
capricemichelle@gmail.com	
Phone Number	
214-789-7364	

Please check all that apply: *
✓ I live nearby the proposed Zoning or Specific Use Permit (SUP) request.
✓ I work nearby the proposed Zoning or Specific Use Permit (SUP) request.
I own property nearby the proposed Zoning or Specific Use Permit (SUP) request.
I own a business nearby the proposed Zoning or Specific Use Permit (SUP) request.
Other:
How did you hear about this Zoning or Specific Use Permit (SUP) request? *
How did you hear about this Zoning or Specific Use Permit (SUP) request? *  I received a property owner notification in the mail.
I received a property owner notification in the mail.
<ul> <li>I received a property owner notification in the mail.</li> <li>I read about the request on the City's website.</li> </ul>
<ul> <li>I received a property owner notification in the mail.</li> <li>I read about the request on the City's website.</li> <li>I saw a zoning sign on the property.</li> </ul>

This content is neither created nor endorsed by Google.

Google Forms

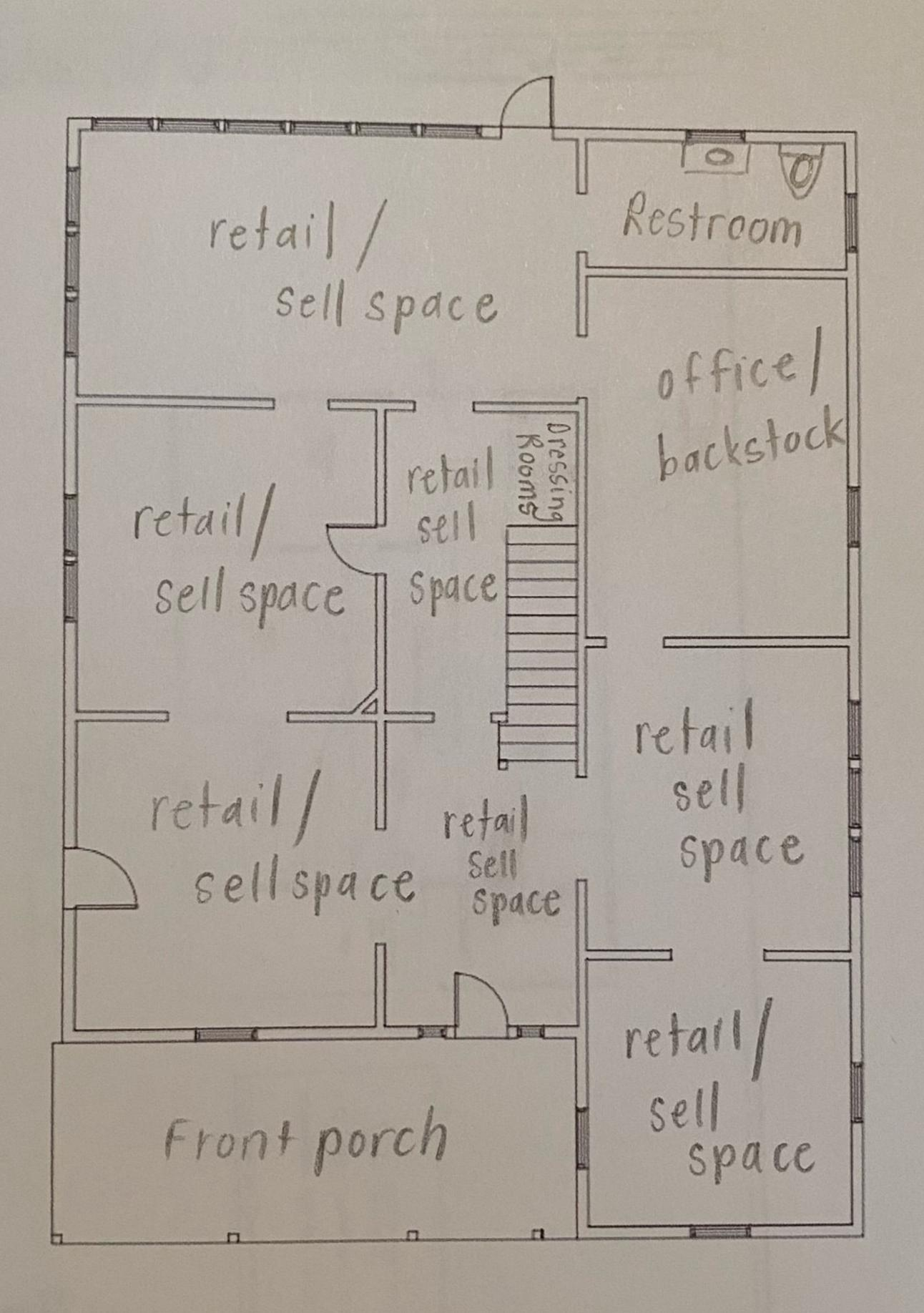


As the owner of Southern Roots during these unprecedented times, it is with great pride I can confirm our success during the year of 2020. We have not only seen growth but have been able to hire more employees and are looking to expand our growing business by moving to a new location. During this pandemic we have focused our efforts on social media marketing and our website. We opened our doors in 2014 in Rockwall and have seen continual growth and support from our community. Southern Roots prides itself on carrying exclusive brands that are not available outside of this area within 30 miles. We have developed a loyal customer base that chooses now more than ever to support local businesses. I am thrilled to see where the next chapter of my business is headed with the growth and community support we have seen during Covid-19 as well as the last 7 years in our Downtown Rockwall location. Now is the perfect time to move to a new building of our own and continue growing and supporting the Rockwall community.

My plan for the new location will create a specialized shopping environment that gives our customers more space to shop as well as parking specifically available to Southern Roots. I am so excited to create a bright and fun retail environment that customers will continue to enjoy and have the same but "upgraded" shopping experience. Southern Roots has grown so much in the last few years and we are in need of a larger back office space where we can receive merchandise and store extra inventory. Our ecommerce division has also grown and we will operate our website business including shipping procedures from our new location as well. Our social media and marketing team will also occupy the back office space. We will continue to focus on community and growth. We hope to hire more local students and create more jobs within our town. What an amazing time to grow in Rockwall. As a graduate from Rockwall High School it is an honor to see how my hometown has flourished. It is an honor to be a part of this community and to continue to expand my growing business in Rockwall Texas.

Thank you for your time and consideration.

Caroline Harklau



#### CITY OF ROCKWALL

#### ORDINANCE NO. 21-XX

#### SPECIFIC USE PERMIT NO. S-XXX

AN ORDINANCE OF THE CITY COUNCIL OF THE CITY OF ROCKWALL, TEXAS, AMENDING PLANNED DEVELOPMENT DISTRICT 50 (PD-50) AND THE UNIFIED DEVELOPMENT CODE [ORDINANCE NO. 20-02] OF THE CITY OF ROCKWALL, TEXAS, AS PREVIOUSLY AMENDED, SO AS TO GRANT A SPECIFIC USE PERMIT (SUP) TO ALLOW FOR A GENERAL RETAIL STORE ON A 0.23-ACRE PARCEL OF LAND. ZONED PLANNED DEVELOPMENT DISTRICT 50 (PD-50) FOR RESIDENTIAL OFFICE (RO) DISTRICT LAND USES, AND BEING IDENTIFIED AS BLOCK 20B OF THE AMICK ADDITION, CITY OF ROCKWALL, ROCKWALL COUNTY, TEXAS: PROVIDING FOR SPECIAL CONDITIONS: PROVIDING FOR A PENALTY OR FINE NOT TO EXCEED THE SUM OF TWO DOLLARS (\$2,000,00) FOR EACH THOUSAND PROVIDING FOR A SEVERABILITY CLAUSE: PROVIDING FOR A REPEALER CLAUSE; PROVIDING FOR AN EFFECTIVE DATE.

WHEREAS, a request has been made by Caroline Harklau of Southern Roots, LLC for the approval of a Specific Use Permit (SUP) for a *General Retail Store* on a 0.23-acre parcel of land, zoned Planned Development District 50 (PD-50) for Residential Office (RO) District land uses, situated within the North Goliad Corridor Overlay (NGC OV) District, and being identified as Block 20B of the Amick Addition, City of Rockwall, Rockwall County, Texas, addressed as 505 N. Goliad Street, and being more specifically depicted in *Exhibit 'A'* of this ordinance, which herein after shall be referred to as the *Subject Property* and incorporated by reference herein; and

WHEREAS, the Planning and Zoning Commission of the City of Rockwall and the governing body of the City of Rockwall, in compliance with the laws of the State of Texas and the ordinances of the City of Rockwall, have given the requisite notices by publication and otherwise, and have held public hearings and afforded a full and fair hearing to all property owners generally, and to all persons interested in and situated in the affected area and in the vicinity thereof, the governing body in the exercise of its legislative discretion has concluded that the Planned Development District 50 (PD-50) [Ordinance No. 17-19] and the Unified Development Code [Ordinance No. 20-02] of the City of Rockwall should be amended as follows:

# NOW, THEREFORE, BE IT ORDAINED BY THE CITY COUNCIL OF THE CITY OF ROCKWALL, TEXAS:

**SECTION 1.** That Planned Development District 50 (PD-50) [Ordinance No. 17-19] and the Unified Development Code [Ordinance No. 20-02] of the City of Rockwall, as heretofore amended, be and the same is hereby amended so as to grant a Specific Use Permit (SUP) allowing for the establishment of a General Retail Store as stipulated by Article 04, Permissible Uses, of the Unified Development Code [Ordinance No. 20-02] on the Subject Property; and

**SECTION 2.** That the *Subject Property* shall be used and developed only in the manner and for

the purposes described in this Specific Use Permit (SUP) ordinance and as specifically set forth in *Planned Development District 50 (PD-50)*, and *Subsection 01.01*, Use of Land and Buildings, of Article 04, Permissible Uses, and Subsection 04.02, Residential Office (RO) District, of Section 04, Commercial Districts, of Article 05, District Development Standards, and Subsection 06.04, North Goliad Corridor Overlay (NGC OV) District, of Section 06, Overlay Districts, of Article 05, District Development Standards, of the Unified Development Code [Ordinance No. 20-02] of the City of Rockwall as heretofore amended, as amended herein by the granting of this zoning change, and as my be amended in the future, and shall be subject to the following additional conditions:

#### 2.1 OPERATIONAL CONDITIONS

The following conditions pertain to the operation of a *General Retail Store* land use on the *Subject Property* and conformance to these requirements is necessary for continued operations:

- 1) The General Retail Store shall generally conform to the Concept Plan depicted in Exhibit 'B' of this ordinance;
- 2) The operation of the *General Retail Store* shall be limited to the area on the first floor and shall generally conform to the *Floor Plan* depicted in *Exhibit 'C'* of this ordinance;
- 3) The use of the second-floor area shall be limited to storage only. Any other use will require the approval of an amendment to this Specific Use Permit (SUP) and will require additional parking spaces to be added to the subject property;
- 4) Parking along, adjacent to, or in the right-of-way of N. Goliad Street [SH-205] shall be prohibited; and,
- 5) Parking in the front of the building (i.e. between the front façade of the building and the right-of-way of N. Goliad Street [SH-205]) shall be prohibited.

#### 2.2 COMPLIANCE

Approval of this ordinance in accordance with Subsection 02.02, *Specific Use Permits*, of Article 11, *Development and Review Procedures*, of the Unified Development Code (UDC) will require compliance to the following:

- 1) Upon obtaining a Certificate of Occupancy (CO), should any business or establishment operating under the guidelines of this ordinance fail to meet the minimum operational requirements set forth herein and outlined in the Unified Development Code (UDC), the City may (after proper notice) initiate proceedings to revoke the Specific Use Permit (SUP) in accordance with Subsection 02.02(F), Revocation, of Article 11, Development Applications and Revision Procedures, of the Unified Development Code (UDC) [Ordinance No. 20-02].
- **SECTION 3.** That the official zoning map of the City be corrected to reflect the changes in zoning described herein.
- **SECTION 4.** That all ordinances of the City of Rockwall in conflict with the provisions of this ordinance be, and the same are hereby repealed to the extent of that conflict.
- **SECTION 5.** Any person, firm, or corporation violating any of the provisions of this ordinance

shall be deemed guilty of a misdemeanor and upon conviction shall be punished by a penalty of fine not to exceed the sum of *TWO THOUSAND DOLLARS* (\$2,000.00) for each offence and each and every day such offense shall continue shall be deemed to constitute a separate offense.

**SECTION 6.** If any section or provision of this ordinance or the application of that section or provision to any person, firm, corporation, situation or circumstance is for any reason judged invalid, the adjudication shall not affect any other section or provision of this ordinance or the application of any other section or provision to any other person, firm, corporation, situation or circumstance, and the City Council declares that it would have adopted the valid portions and applications of the ordinance without the invalid parts and to this end the provisions of this ordinance shall remain in full force and effect.

**SECTION 7.** That this ordinance shall take effect immediately from and after its passage;

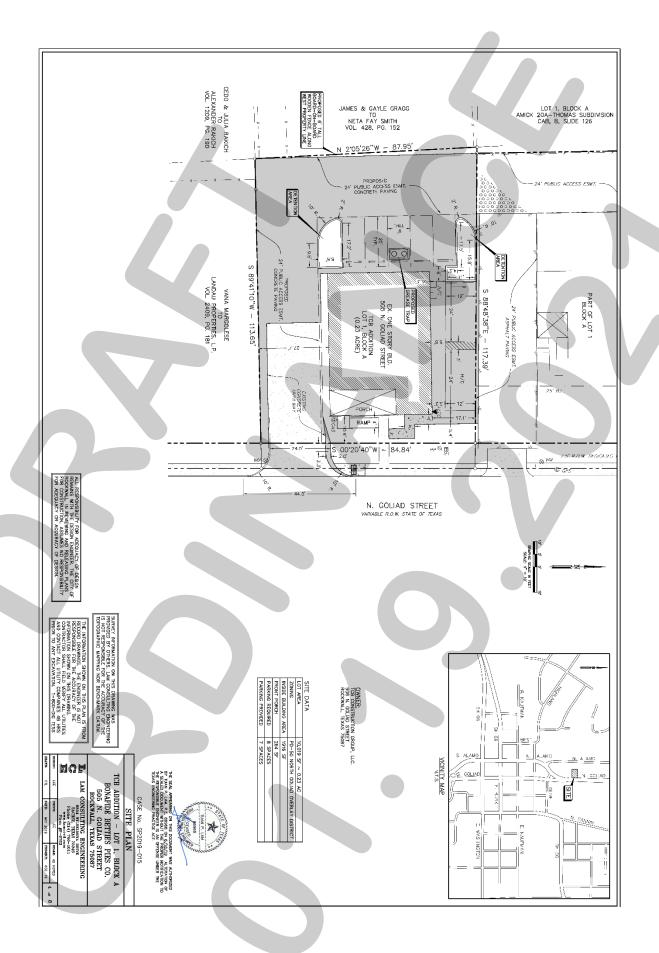
PASSED AND APPROVED BY THE CITY COUNCIL OF THE CITY OF ROCKWALL, TEXAS, THIS THE 1<sup>ST</sup> DAY OF FEBRUARY, 2021.

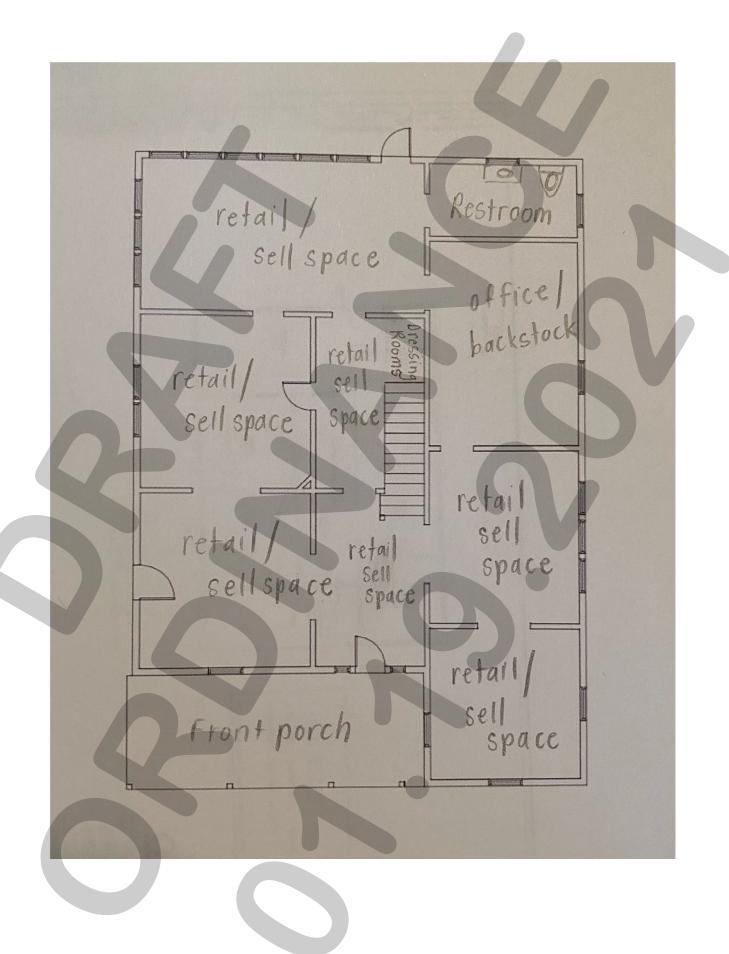
ATTEST:	Jim Pruitt, <i>Mayor</i>
Kristy Cole, City Secretary	
APPROVED AS TO FORM:	
Frank J. Garza, City Attorney	
1 <sup>st</sup> Reading: <u>January 19, 2021</u>	

2<sup>nd</sup> Reading: February 1, 2021

<u>Legal Description</u>: Block 20B, Amick Addition <u>Address</u>: 505 N. Goliad Street









#### **MEMORANDUM**

TO: Rick Crowley, City Manager

CC: Honorable Mayor and City Council

FROM: Ryan Miller, Director of Planning and Zoning

**DATE:** January 19, 2021

SUBJECT: Z2020-056; ZONING CHANGE (NS & SF-16 TO PD) FOR NELSON LAKE

**ESTATES** 

**Attachments** 

Case Memo

**Development Application** 

**Location Map** 

**HOA Notification Map** 

Neighborhood Notification Email

**Property Owner Notification Map** 

**Property Owner Notification List** 

**Public Notice** 

**Property Owner Notifications** 

Applicant's Letters

Survey

NRCS Easement

Concept Plan

Fiscal Impact Analysis

**Draft Ordinance** 

Z2005-007: Current Zoning Case Memo and Minutes

#### Summary/Background Information

Hold a public hearing to discuss and consider a request by Ryan Joyce of Michael Joyce Properties, LLC on behalf of Jen-Liang Wu of Unison Investment, LP for the approval of an **ordinance** for a *Zoning Change* from a Single-Family 16 (SF-16) District and Neighborhood Services (NS) District to a Planned Development District for Single-Family 10 (SF-10) District land uses on a 121.16-acre tract of land identified as Tract 2 of the J. M. Gass Survey, Abstract No. 88, City of Rockwall, Rockwall County, Texas, zoned Single-Family 16 (SF-16) District and Neighborhood Services (NS) District, generally located at the southeast corner of the intersection of FM-1141 and FM-552, and take any action necessary (1st Reading).

**Action Needed** 

The City Council is being asked to hold a public hearing and [1] approve, [2] approve with condition, or [3] deny the Zoning Change.



PHONE: (972) 771-7745 • EMAIL: PLANNING@ROCKWALL.COM

TO: Mayor and City Council DATE: January 19, 2021

**APPLICANT:** Ryan Joyce; *Michael Joyce Properties*, *LLC* 

CASE NUMBER: Z2020-056; Zoning Change (NS & SF-16 to PD) for Nelson Lake Estates

#### **SUMMARY**

Hold a public hearing to discuss and consider a request by Ryan Joyce of Michael Joyce Properties, LLC on behalf of Jen-Liang Wu of Unison Investment, LP for the approval of a <u>Zoning Change</u> form a Single-Family 16 (SF-16) District and Neighborhood Services (NS) District to a Planned Development District for Single-Family 10 (SF-10) District land uses on a 121.16-acre tract of land identified as Tract 2 of the J. M. Gass Survey, Abstract No. 88, City of Rockwall, Rockwall County, Texas, zoned Single-Family 16 (SF-16) District and Neighborhood Services (NS) District, generally located at the southeast corner of the intersection of FM-1141 and FM-552, and take any action necessary.

#### **BACKGROUND**

The subject property was annexed by the City Council on August 30, 1999 by *Ordinance No. 99-33*. At the time of annexation, the subject property was zoned Agricultural (AG) District. On April 4, 2005, the City Council approved *Ordinance No. 05-16* [Case No. Z2005-007] changing the zoning of the subject property from an Agricultural (AG) District to a Neighborhood Services (NS) District and a Single-Family 16 (SF-16) District. The concept plan included with *Ordinance No. 05-16* showed that the subject property would include 104.8-acres of land zoned Single-Family 16 (SF-16) District with the remainder of the subject property (*i.e. 16.36-acres*) being designated for Neighborhood Service (NS) District land uses. The residential portion of the concept plan also showed the provision of 106 single-family residential lots, and that ~56.00-acres of the 104.8-acres designated for residential land uses would be dedicated for open space. The overall proposed density of this development was <u>1.01</u> dwelling units per acre. Despite this plan being adopted by the City Council, the subject property has remained vacant since its annexation into the City. Staff has provided a copy of the case memo and minutes from the Planning and Zoning Commission and City Council meetings for this case in the attached packet.

On October 16, 2020, the applicant -- Ryan Joyce of Michael Joyce Properties, LLC -- submitted an application requesting to change the zoning of the subject property from a Neighborhood Services (NS) District and Single-Family 16 (SF-16) District to a Planned Development District for Single-Family 10 (SF-10) District land uses. Specifically, the applicant was proposing to entitle the subject property for a 264-lot single-family, residential subdivision that would incorporate lots that were 60' x 120' (i.e. a minimum of 7,000 SF) and 70' x 120' (i.e. a minimum of 8,400 SF). This request went before the Planning and Zoning Commission on November 10, 2020, and a motion to recommend denial of the case was approved by a vote of 4-3, with Commissioners Womble, Deckard, and Welch dissenting. Following this action -- on November 16, 2020 --, the City Council failed to approve a motion adopting the zoning change by a supermajority vote. The motion to approve failed by a vote of 5-2, with Councilmembers Campbell and Macalik dissenting. Since the motion to approve failed and no subsequent motion was made, the failure was considered to be a denial with prejudice.

In conformance with Subsection 02.05(C), Reapplication, of Article 11, Development Applications and Review Procedures, of the Unified Development Code (UDC) the applicant submitted a written request outlining changes to the lot mix, setbacks, and minimum area/dwelling unit square footages. In accordance with the procedures of the Unified Development Code (UDC), the Director of Planning and Zoning forwarded the request to the Planning and Zoning Commission for consideration, and on December 8, 2020 the Planning and Zoning Commission approved a motion to allow the applicant to resubmit an application by a vote of 6-1, with Commissioner Welch dissenting.

#### **PURPOSE**

On December 18, 2020, the applicant -- Ryan Joyce of Michael Joyce Properties, LLC -- resubmitted an application requesting to change the zoning of the subject property from a Neighborhood Services (NS) District and Single-Family 16 (SF-16) District to a Planned Development District for Single-Family 10 (SF-10) District land uses. Specifically, the applicant is proposing to entitle the subject property for a 260-lot single-family, residential subdivision that will incorporate lots that are 60' x 120' (i.e. a minimum of 7,000 SF), 70' x 120' (i.e. a minimum of 8,400 SF), and 72' x 120' (i.e. a minimum of 8,600 SF).

#### **ADJACENT LAND USES AND ACCESS**

The subject property is located at southeast corner of the intersection of FM-1141 and FM-552. The land uses adjacent to the subject property are as follows:

<u>North</u>: Directly north of the subject property is FM-552, which is identified as a TXDOT4D (*i.e. Texas Department of Transportation, four [4] lane, divided roadway*) on the City's Master Thoroughfare Plan contained in the OURHometown Vision 2040 Comprehensive Plan. Beyond this thoroughfare is a 47.31-acre portion of a larger 56.31-acre tract of land (*i.e. Tract 3 of the M. Simmons Survey, Abstract No. 194*), which is zoned Agricultural (AG) District. Currently situated on this property are two (2) agricultural accessory structures. Beyond this property is the corporate limits of the City of Rockwall.

South: Directly south of the subject property is North Country Lane, which is identified as a M4U (*i.e. major collector, four [4] lane, undivided roadway*) on the City's Master Thoroughfare Plan contained in the OURHometown Vision 2040 Comprehensive Plan. Beyond this thoroughfare are two (2) tracts of land (*i.e. Tract 14 of the J. M. Gass Survey*), which are zoned Agricultural (AG) District. The 48.267-acre tract of land is owned by the City of Rockwall, is currently vacant (*with the exception of the North Country Lane Water Tower*), and is the future site for the *Alma Williams Park*. The other tract of land is a 101.43-acre tract of land that currently has a 660 SF single-family home and multiple agricultural accessory structures situated on it.

<u>East</u>: Directly east of the subject property are the corporate limits of the City of Rockwall. Beyond this are residential properties that are situated within the City of Rockwall's Extraterritorial Jurisdiction (ETJ).

<u>West</u>: Directly west of the subject property is an Elementary School (*i.e. Celia Hays Elementary School*) on a 11.036-acre parcel of land (*i.e. Lot 5, Block C, Dalton Ranch, Phase 2 Addition*) that is owned by the Rockwall Independent School District (RISD). Also, adjacent to the subject property is Phase 1 of the Dalton Ranch Subdivision, which consists of 151 single-family residential lots on 62.33-acres. This subdivision is zoned Planned Development District 58 (PD-58) for Single-Family 10 (SF-10) District land uses. Beyond this is the Stoney Hollow Subdivision, which consists of 96 single-family residential lots on 41.88-acres. This subdivision is zoned Single-Family 16 (SF-16) District.

#### CHARACTERISTICS OF THE REQUEST

The applicant has submitted a concept plan and development standards for the proposed residential subdivision. The concept plan shows that the 121.16-acre subject property will consist of 260 single-family residential lots that will be broken down into three (3) lot types (*i.e.* 60' x 120', 70' x 120', and 72' x 120'). More specifically, the development will incorporate 134, 60' x 120' (*i.e.* a minimum of 7,200 SF) lots; 68, 70' x 120' (*i.e.* a minimum of 8,400 SF) lots; and 58, 72' x 120' (*i.e.* a minimum of 8,600 SF) lots. This would translate to a density of 2.15 dwelling units per acre for the total development. The minimum dwelling unit size (*i.e.* air-condition space) will be 2,200 SF. According to the applicant, the proposed housing product will be similar to the product that was constructed in Phases IIA & IIB of the Breezy Hill Subdivision (*i.e.* the Type 'A', 60' x 120' and Type 'B', 70' x 120' lot products from Planned Development District 74 [PD-74]) [see example



<u>FIGURE 1</u>: EXAMPLE HOUSING PRODUCT FROM BREEZY HILL, PHASE IIA

in Figure 1]; however, in addition to the *J-Swing* or *Traditional Swing* driveway configuration the applicant will be requesting 35% of the homes (*i.e.* 40% of the Type 'A' Lots and 30% of the Type 'B' & 'C' Lots -- as identified in Table 1: Lot Composition below) be allowed to be constructed with Flat Front Entry garages. The proposed housing product will incorporate a minimum masonry requirement of 90% (*with a minimum of 85% on each façade*), and be subject to the upgraded anti-monotony requirements that were adopted by the City Council in September of 2019. Staff should to point out that this is significant because after the approval of HB2439 (*i.e. the building materials bill which prohibited City's from regulating building materials*), the current Single-Family 16 (SF-16) District does not have any material requirements (*i.e. the buildings could be built out of any materials allowed by the International Building Code [IBC]); however, by the applicant consenting to the material requirements through the Planned Development District, the City could then hold the applicant to the 90% minimum masonry requirement. The proposed Planned Development District will also be subject to the land uses and requirements stipulated for the Single-Family 10 (SF-10) District unless specifically called out in the Planned Development District ordinance. The following is a summary of the lot composition and density and dimensional standards contained in the proposed Planned Development District ordinance:* 

TABLE 1: LOT COMPOSITION

Lot Type	Minimum Lot Size (FT)	Minimum Lot Size (SF)	Dwelling Units (#)	Dwelling Units (%)
Α	60′ x 120′	7,000 SF	134	51.54%
В	70' x 120'	8,400 SF	68	26.15%
С	72' x 120'	8,600 SF	58	22.31%

260

Maximum Permitted Units:

100.00%

#### TABLE 2: LOT DIMENSIONAL REQUIREMENTS

	Lot Type (see Concept Plan) ▶	Α	В	С
Minimum Lot Width (1)		60′	70′	72′
Minimum Lot Depth		120′	120′	120′
Minimum Lot Area		7,000 SF	8,400 SF	8,600 SF
Minimum Front Yard Setback (2), (5)	& (6)	20′	20′	20′
Minimum Side Yard Setback		5′	6′	6′
Minimum Side Yard Setback (Adja	cent to a Street) <sup>(2) &amp; (5)</sup>	20′	20'	20′
Minimum Length of Driveway Pave	ement	20′	20′	20′
Maximum Height <sup>(3)</sup>		36′	36′	36′
Minimum Rear Yard Setback (4)		10′	10′	10′
Minimum Area/Dwelling Unit (SF) [	[Air-Conditioned Space]	2,200 SF	2,200 SF	2,200 SF
Maximum Lot Coverage		65%	65%	65%

#### General Notes:

- 1: Lots fronting onto curvilinear streets, cul-de-sacs and eyebrows may have the front lot width reduced by 20% as measured at the front property line provided that the lot width will be met at the *Front Yard Building Setback*. Additionally, the lot depth on lots fronting onto curvilinear streets, cul-de-sacs and eyebrows may be reduced by up to ten (10) percent, but shall meet the minimum lot size for each lot type referenced in *Table 1*.
- 2: The location of the *Front Yard Building Setback* as measured from the front property line.
- 3: The Maximum Height shall be measured to the eave or top plate (whichever is greater) of the single-family home.
- 4: The location of the *Rear Yard Building Setback* as measured from the rear property line.
- 5: Sunrooms, porches, stoops, bay windows, balconies, masonry clad chimneys, eaves and similar architectural features may encroach beyond the *Front Yard Building Setback* by up to ten (10) feet for any property; however, the encroachment shall not exceed five (5) feet on *Side Yard Setbacks*. A sunroom is an enclosed room no more than 15-feet in width that has glass on at least 50% of each of the encroaching faces.
- 6: Flat front entry garage configurations are permitted on up to 35% (*i.e. a maximum of 91 lots*) of the total number of lots provided that: [7] no more than 45% (*i.e. a maximum of 60 lots*) of the lots for *Lot Type 'A'* have a flat front entry garage, [2] no more than 25% (*i.e. a maximum of 31 lots*) of the combined total of the *Lot Type 'B'* and *Lot Type 'C'* may have a flat front entry garage, and [3] the front yard building setback for all lots with a flat front entry garage is increased to a minimum of 25-feet.

With regard to the proposed amenities, the concept plan provided by the applicant shows that the proposed development will provide [1]  $\sim$ 50.34-acres of open space (17.62-acres will be outside of the floodplain -- after reclamation -- and the development will be credited with 33.98-acres of open space [i.e. 32.72-acres x  $\frac{1}{2}$  = 16.36-acres + 17.62-acres = 33.98-acres]), [2] a one (1)

acre amenity center, and [3] a trail system. The open space required for this development is 24.232-acres, and the applicant is exceeding this by 9.748-acres (or 8.04%). The proposed trail system will be constructed along the edge of the floodplain running north and south, and utilize the required sidewalks along FM-552 and FM-1141 to create a loop through the development. In addition, pedestrian paths connecting the north side of the development to the amenities center via a trail will also be incorporated.

#### <u>INFRASTRUCTURE</u>

Based on the applicant's concept plan and the proposed density, the following infrastructure is required to be constructed to provide adequate public services for the proposed development:

- (1) <u>Roadways</u>. The applicant shall verify the right-of-way width of FM-1141 and ensure there is 85-feet of right-of-way, and dedicate any area that is within 42.50-feet of the centerline of the roadway. The applicant will also need to verify the current right-of-way width of North Country Lane, and dedicate any area within 32.50-feet of the centerline of the roadway. The applicant shall also verify the right-of-way along FM-552, which currently has approved construction plans per the Texas Department of Transportation (TXDOT).
- (2) <u>Water</u>. The applicant shall be required to construct an eight (8) inch looped water line through the site. In addition, the applicant must install a 12-inch water line along FM-552 and FM-1141 per the Master Water Plan.
- (3) <u>Wastewater</u>. The applicant shall install the required eight (8) inch sewer line through the subject property and connect it to the 15-inch sanitary sewer line that is currently located on the westside of FM-1141. In addition -- and in accordance with the Master Wastewater Plan --, a 20-foot sewer line easement with a 30-foot temporary construction easement shall be dedicated along Nelson Creek. The applicant will be required to perform an infrastructure study to determine there is capacity in the Stoney Hollow lift station basin and -- if so -- what appurtenances will be required to be upgraded or constructed with the proposed development. The applicant will also be required to pay the required pro-rata on the existing Stoney Hollow basin infrastructure.
- (4) <u>Drainage</u>. The applicant shall be required to perform a flood study to delineate the fully developed 100-year floodplain for all ponds, creeks or streams, and draws on the subject property. Detention will be required and sized per the required detention study. The applicant will also be required to perform a Wetlands and Waters of the United States (WOTUS) study for the existing pond, and receive written permission from the Natural Resources Conservation Service (NRCS) regarding any encroachment or construction around Nelson Lake.

#### CONFORMANCE TO THE CITY'S CODES

The proposed Planned Development District conforms to the majority of the City's code requirements; however, it should be noted that the development standards contained within the Planned Development District ordinance deviate from the requirements of the Unified Development Code (UDC) and the Engineering Department's *Standards of Design and Construction Manual* in the following ways:

- (1) <u>Alleyways</u>. The Engineering Department's Standards of Design and Construction Manual stipulates that "(a)lleys shall be provided in all residential areas and shall be paved with steel reinforced concrete..." The code does grant the City Council the ability to "... waive the residential alley requirement, if it is in the best interest of the City." [Page 14; Section 2.11 of the Standards of Design and Construction Manual]
- (2) <u>Garage Configuration</u>. The Unified Development Code (UDC) requires that, "(i)n single-family or duplex districts, parking garages must be located at least 20-feet behind the front building façade for front entry garages unless it is a *J-Swing* [or traditional swing] garage where the garage door is perpendicular to the street."

Applicant's Response to (1) & (2): In lieu of providing the required alleyways, the applicant is proposing to provide 65% *J-Swing* or *Traditional Swing* and 35% *Flat Front Entry* (i.e. where the garage is even with the front façade). This translates to 40% of the *Type 'A' Lots* (i.e. 60' x 120' lots) and 20% of the *Type 'B'* & 'C' Lots (i.e. Type 'B': 70' x 120' lots and Type 'C': 72' x 120' lots) being in *Flat Front Entry* garage configuration. As a compensatory measure the applicant is proposing to increase the front yard building setback from 20-feet to 25-feet for homes that have a *Flat Front Entry* garage

configuration. The applicant is also proposing to provide decorative wood garage doors or garage doors that incorporate a wood overlay on an insulated metal door. All garage doors will also incorporate carriage style hardware. In addition, the applicant will also have the ability to provide *Recessed Front Entry* (i.e. where the front of the garage is setback a minimum of 20-feet from the front façade of the house).

(3) <u>Landscape Buffers</u>. According to Subsection 02.01, *General Standards for Planned Development Districts*, of Article 10, *Planned Development Regulations*, of the Unified Development Code (UDC), "(a) minimum of a 30-foot landscape buffer shall be provided adjacent to all perimeter roadways (*outside of and beyond any required right-of-way dedication*), and shall incorporate ground cover, a built-up berm and shrubbery along the entire length of the frontage."

<u>Applicant's Response to (3)</u>: In this case, the proposed Planned Development District ordinance adheres to this requirement along both FM-552 and FM-1141; however, along North Country Lane the applicant is proposing a ten (10) foot landscape buffer with four (4) inch caliper evergreen trees being planted on 15-foot centers adjacent to where homes will back to the roadway. Staff should point out that the applicant has incorporated language that will allow the Planning and Zoning Commission the ability to review an alternative screening plan making use of the existing trees at the time of PD Site Plan; however, any changes from the stated requirement is a discretionary approval for the Planning and Zoning Commission.

#### CONFORMANCE WITH OURHOMETOWN VISION 2040 COMPREHENSIVE PLAN

According to the *Land Use Plan* contained in the OURHometown Vision 2040 Comprehensive Plan, the subject property is located within the *Northeast Residential District* and is designated for *Commercial/Retail* and *Low Density Residential* land uses on the Future Land Use Plan. The applicant's request will necessitate that the portion of the subject property that is designated for *Commercial/Retail* land uses be changed to *Low Density Residential* land uses on the Future Land Use Plan. This change is discretionary to the City Council; however, staff should point out that this change will bring the land use ratios closer to the desired 80% residential/ 20% commercial land uses called for by the Comprehensive Plan [*Goal 01, Policy 1; Section 02.01 of Chapter 1*]. Specifically, the proposed zoning change will shift the residential/commercial ratio from 75.92%/24.08% to 76.24%/23.76%. Should the City Council choose to approve this request staff has added a condition of approval that would make the necessary change to the Future Land Use Map.

According to the Comprehensive Plan, *Low Density Residential* land uses are defined as "... residential subdivisions that are two (2) units per gross acre or less; however, a density of up to two and one-half (2½) units per gross acre may be permitted for developments that incorporate increased amenity and a mix of land uses ..." In addition, the Comprehensive Plan defines amenity as, "... developments that provide some of the following: [1] open space beyond the required 20%, [2] a golf course and/or other comparable recreation facilities, [3] amenity/recreation facilities, [4] school site integration, [5] dedication or development of park land beyond the required park land dedication, [6] additional development of trails, [7] other amenities deemed appropriate by the City Council." In this case, the applicant is requesting a 2.15 dwelling units per gross acre, and is proposing to construct [1] an amenity center, [2] open space in excess of 20% (i.e. 24.232-acres of open space), and [3] a trail system. The proposed amenities do appear to justify the requested density; however, density under any Planned Development District request is a discretionary decision for the City Council.

According to the <u>Northeast Residential District</u>, the district "... is characterized by its established low-density residential subdivisions and rural/estate style lots ... [and] is anticipated to be a future growth center for the City, having several large vacant tracts of land suitable for low-density, residential development." In addition, under the *District Strategies* for *Suburban Residential* (i.e. the correct designation for the proposed development according to the Comprehensive Plan), "(a)ny new Suburban Residential developments should include a mix of larger to mid-sized lots. Lots in these developments should not be smaller than existing Suburban Residential in this district." In this case, the applicant is proposing lot products that range from 60' x 120' (or a minimum of 7,200 SF) to 72' x 120' (or a minimum of 8,600 SF). After reviewing the district, staff has identified the following Suburban Residential developments that have similar lot sizes:

- (1) <u>Ladera of Rockwall</u>. This development is platted as one (1) large lot, but calls out *Artificial Lots* (i.e. setup like a condominium regime) that consist of the following lot products: 20, 44.5' x 80'; 31, 42' x 77'; 41, 54' x 60'; and 6, 64' x 50'.
- (2) Saddle Star. 143, 70' x 125' and 33, 80' x 125'.
- (3) Dalton Ranch. 75' x 120' and 80' x 125'.
- (4) Gideon Grove. 45, 80' x 125' and 27, 100' x 150'.

Staff should point out that since the applicant is proposing a lot size less than 70' x 125' (or a minimum of 8,750 SF), the request does not conform to the district strategy; however, as with all zoning cases this is discretionary to the City Council.

With regard to the policies for residential development contained in the Comprehensive Plan, staff has identified the following non-conformities and provided the following recommendations to the applicant:

<u>RED</u>: NOT INCORPORATED INTO THE PLANNED DEVELOPMENT DISTRICT ORDINANCE.

<u>BLUE</u>: INCORPORATED INTO THE PLANNED DEVELOPMENT DISTRICT ORDINANCE.

- (1) <u>CH. 08 | Sec. 02.03 | Goal 1; Policy 2</u>: To maximize the value of properties that are directly adjacent to or across the street from a park and/or public open space, the house on the property should face onto the park and/or public open space, and should not back or side to the park and/or open space. If homes face onto a park and/or public open space and there is no public street, then the homes should be accessed via a mew-type street design.
  - <u>Staff Response</u>: The houses at the end of each block face should be turned to front onto the open space areas as opposed to siding to them as currently depicted. <u>The applicant has chosen not to incorporate this into the Planned Development District ordinance.</u>
- (2) <u>CH. 08 | Sec. 02.03 | Goal 1; Policy 5</u>: Design neighborhoods utilizing the <u>Housing Tree Model</u> (a method of laying of single-family lots so that the largest lots are located adjacent to main entries or perimeter streets, and smaller lots are located internal to the subdivision).
  - <u>Staff Response</u>: The concept plan should be rearranged so that larger lots (*i.e.* 70' x 120' lots) are adjacent to the major roadways (*i.e.* FM-552, FM-1141, and North Country Lane). This will reduce the number of lots backing to these roadways and bring the plan into conformance with the <u>Housing Tree Model</u>. Additionally, a larger lot product (*e.g.* 80' x 120' lots) could be incorporated to bring the concept plan into to closer compliance with the Comprehensive Plan. <u>The applicant has incorporated the Housing Tree Model into the concept plan, but has chosen not to incorporate an additional larger lot product.</u>
- (3) <u>CH. 08 | Sec. 02.03 | Goal 3; Policy 4</u>: Require a larger separation between homes to make neighborhoods feel more spacious. This separation should be no less than 12-feet (*i.e. six* [6] foot side yard building setback) and should be scaled to the height of the home.
  - <u>Staff Response</u>: Increase the side yard setbacks to six (6) feet on both lot types to create a greater separation between structures. <u>The applicant has chosen to incorporate this on Lot Types 'B' & 'C' (i.e. 70' x 120' and 72' x 120' lots), but has continued to keep the five (5) foot setbacks on Lot Type 'A' (i.e. 60' x 120').</u>
- (4) <u>CH. 08 | Sec. 02.02 | Goal 3; Policy 4</u>: All parks and open space should provide an integrated trail system that serves the adjacent neighborhood areas.
  - <u>Staff Response</u>: Provide a trail system that connects to the sidewalks along FM-552 and North Country Lane, and that runs through the open space area adjacent to Nelson Lake. <u>The applicant has incorporated this recommendation into the proposed Planned Development District ordinance.</u>
- (5) CH. 08 | Sec. 02.03 | Goal 3; Policy 3: In cases where flat front entry garages (i.e. even with the front façade of the primary structure) are requested as part of a development no greater than 20% should be incorporated into the development. In addition, flat front entry garages should have a minimum of a 25-foot front yard building setback to allow vehicles to be parked in the driveway without overhanging public right-of-way. This type of garage may not be appropriate for all developments and should be generally discouraged.
  - <u>Staff Response</u>: If a Flat Front Entry Garage configuration is being requested it should be limited to 20% and the front building setback of these properties should be increased to 25-feet. <u>The applicant has chosen to request 35% Flat Front Entry Garages</u>, but has consented to upgraded garage door requirements and a minimum of a 25-foot front yard building setbacks on all Flat Front Entry Garages.

Taking all of this into account, the concept plan does maintain general conformance to the residential policies and guidelines contained in the OURHometown Vision 2040 Comprehensive Plan; however, the approval of the applicant's request remains a discretionary decision for the City Council pending a recommendation from the Planning and Zoning Commission.

#### **NOTIFICATIONS**

On December 19, 2020, staff mailed 37 notices to property owners and occupants within 500-feet of the subject property. Staff also sent a notice to the Dalton Ranch Homeowner's Association (HOA), which is the only HOA or Neighborhood Organization within 1,500-feet of the subject property participating in the Neighborhood Notification Program. Additionally, staff posted a sign on the subject property, and advertised the public hearings in the Rockwall Herald Banner as required by the Unified Development Code (UDC). At the time this report was drafted, staff had received the following:

- (1) One (1) property owner notification from a property owner within the notification area (*i.e.* within the 500-foot buffer) opposed to the applicant's request.
- (2) Eight (8) emails from property owners outside of the notification area, but within the City limits of the City of Rockwall opposed to the applicant's request.
- (3) Six (6) emails from people who live outside of the City limits.

#### CONDITIONS OF APPROVAL

If the City Council chooses to approve the applicant's request to rezone the subject property from a Neighborhood Services (NS) District and Single-Family 16 (SF-16) District to a Planned Development District for Single-Family 10 (SF-10) District land uses, then staff would propose the following conditions of approval:

- (1) The applicant shall be responsible for maintaining compliance with the conditions contained in the Planned Development District ordinance;
- (2) By approving this zoning change, the City Council will effectively be approving changes to the Comprehensive Plan and Future Land Use Map. Specifically, this will change the designation of portions of the subject property from <a href="Commercial/Retail">Commercial/Retail</a> and <a href="Low Density Residential">Low Density Residential</a> designation to a <a href="Low Density Residential">Low Density Residential</a> designation; and,
- (3) Any construction resulting from the approval of this zoning change shall conform to the requirements set forth by the Unified Development Code (UDC), the International Building Code (IBC), the Rockwall Municipal Code of Ordinances, city adopted engineering and fire codes and with all other applicable regulatory requirements administered and/or enforced by the state and federal government.

#### PLANNING AND ZONING COMMISSION

On January 12, 2021 the Planning and Zoning Commission approved the applicant's request to rezone the subject property from Neighborhood Services (NS) District and Single-Family 16 (SF-16) District to a Planned Development District for Single-Family 10 (SF-10) District land uses by a vote of 6-1, with Commissioner Chodun dissenting.



Platting Application Fees:

## **DEVELOPMENT APPLICATION**

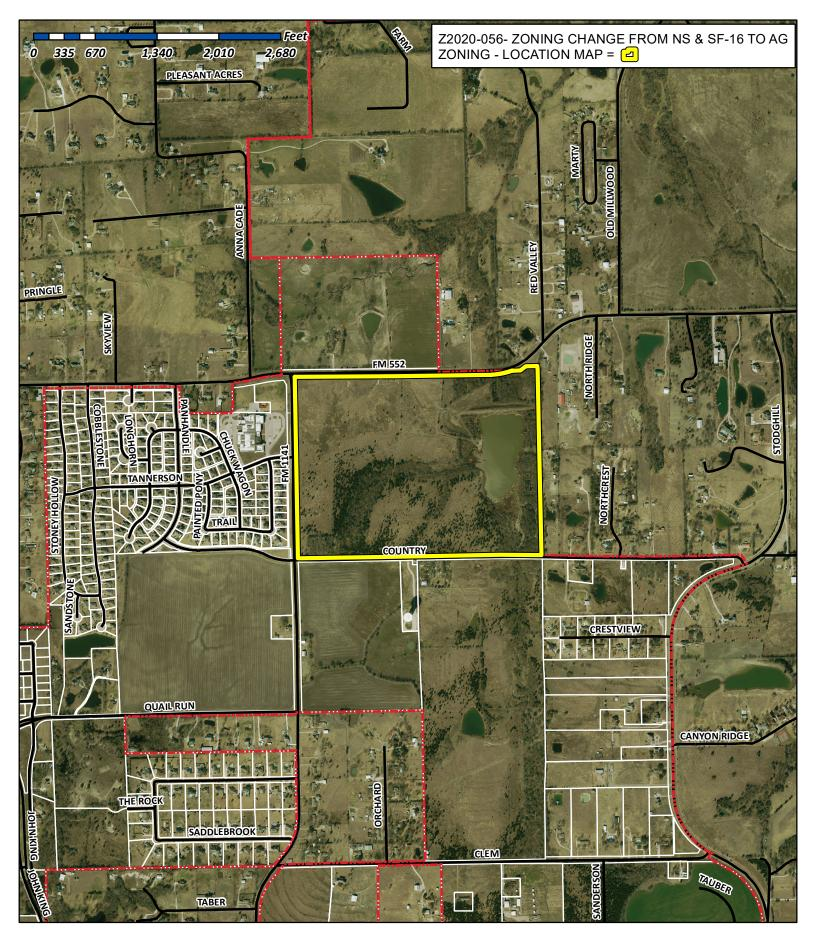
City of Rockwall Planning and Zoning Department 385 S. Goliad Street Rockwall, Texas 75087

PLANNING & ZONING CASE	NO.
	NOT CONSIDERED ACCEPTED BY THE DIRECTOR AND CITY ENGINEER HAVE
DIRECTOR OF PLANNING:	
CITY FAICINIFED.	THE RESERVE THE PARTY OF THE PA

Zoning Application Fees:

Please check the appropriate box below to indicate the type of development request [SELECT ONLY ONE BOX]:

[ ] Preliminary Pl [ ] Final Plat (\$300.0 [ ] Replat (\$300.0 [ ] Amending or I [ ] Plat Reinstate Site Plan Applicat [ ] Site Plan (\$250	100.00 + \$15.00 Acre) <sup>1</sup> at (\$200.00 + \$15.00 Acre) <sup>1</sup> 10.00 + \$20.00 Acre) <sup>1</sup> 10.00 + \$20.00 Acre) <sup>1</sup> Minor Plat (\$150.00) ment Request (\$100.00)  thon Fees:  0.00 + \$20.00 Acre) <sup>1</sup> Plan/Elevations/Landscaping Plan (\$100.00)	[ ] Specific Us    Develop   Other Applicate   ] Tree Remo   ] Variance R   Notes:   1: In determining	e Permit (\$200 pment Plans (\$ tion Fees: val (\$75.00) equest (\$100.0 the fee, please u	+ \$15.00 Acre) 1 0.00 + \$15.00 Acre 2200.00 + \$15.00 00) se the exact acreage less than one acre, r	Acre) <sup>1</sup>	
[ ] Amended Site	Fiany Elevationsy Landscaping Fiant (\$100.00)	per acre amount.	For requests on	iess than one acre, r	ound up to o	ne (1) acre.
PROPERTY INFO	DRMATION [PLEASE PRINT]					
Address	1447 FM 1141, Rockwall, TX 75087				Aver 17	
Subdivision	J. M. Glass Survey		Lot	N/A	Block	N/A
General Location	Southeast corner of FM 552 and FM	1 1141		14120		
ZONING, SITE P	LAN AND PLATTING INFORMATION [PLEAS	SE PRINT]				
Current Zoning	NS and SF-16	Current Use	AG			
Proposed Zoning	PD - SF - 7	Proposed Use	se Residential subdivision			
Acreage	Partition and the partition of the parti	Lots [Current] 109 Lots [Proposed] 262				
process, and foild	<u>OPLATS:</u> By checking this box you acknowledge that due to use to oddress any of staff's comments by the date provided of CANT/AGENT INFORMATION [PLEASE PRINT/OUT OF INVESTMENT, a California LP	n the Development Cal	endar will result	in the denial of you	ur case. RE REQUIRE	D]
Contact Person	JEN-LIANG WU, General Partner		Ryan Joyo	CHIEFONITY CONTROL COMMON	The sale	
Address	23545 Crenshaw Blvd	Address	1189 Wa	ters Edge D	r	TOTAL AND
	Ste 201					
City, State & Zip	Torrance, CA 90505	City, State & Zip	Rockwall	, TX 75087		
Phone	310-325-0300	Phone	512-965-			
E-Mail	Uniinv@aol.com	E-Mail	Ryan@n	nichaeljoyce	propert	ies.com
Before me, the undersig	CATION [REQUIRED] gned authority, on this day personally appeared ue and certified the following:	10NG WU	[Owner] the	undersigned, who	stated the	information on
over the cost of this ap	m the owner for the purpose of this application; all information plication, has been paid to the City of Rockwall on this the ill (i.e. "City") is authorized and permitted to provide information submitted in conjunction with the conj	day of ation contained within	this application	, 20 By sign to the public. The associated or in resp	ning this app e City is also ponse to a re	olication, I agree authorized and equest for public
Given under my hand ar	Owner's Signature	1 20		Notary Los Comm	LLY KANAMOT / Public - Calif Angeles Coun nission # 2317 1. Expires Jan 3	fornia sty
Notary Public in	and for the State of Texas	Xana	/ My C	Commission Expires	01/3	318000y
DEVELOPM	ENT APPLICATION . CITY OF ROCKWALL . 385 SOUTH GOTLA	D STREET • ROCKWALL	., TX 75087 • [P]	(972) 771-7745 • [	F) (972) 771	-7727





# City of Rockwall

Planning & Zoning Department 385 S. Goliad Street Rockwall, Texas 75032 (P): (972) 771-7745 (W): www.rockwall.com The City of Rockwall GIS maps are continually under development and therefore subject to change without notice. While we endeavor to provide timely and accurate information, we make no guarantees. The City of Rockwall makes no warranty, express or implied, including warranties of merchantability and fitness for a particular purpose. Use of the information is the sole responsibility of the user.

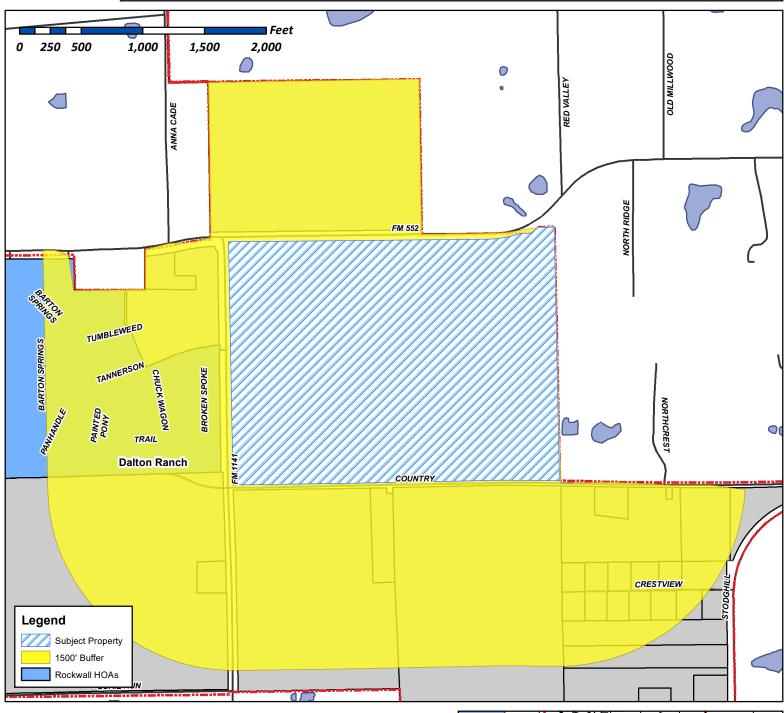




# City of Rockwall

Planning & Zoning Department 385 S. Goliad Street Rockwall, Texas 75087 (P): (972) 771-7745 (W): www.rockwall.com The City of Rockwall GIS maps are continually under development and therefore subject to change without notice. While we endeavor to provide timely and accurate information, we make no guarantees. The City of Rockwall makes no warranty, express or implied, including warranties of merchantability and fitness for a particular purpose. Use of the information is the sole responsibility of the user.





Case Number: Z2020-045

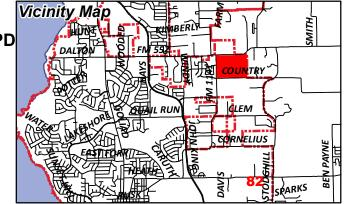
Case Name: Zoning Change from NS & SF-16 to PD

Case Type: Zoning Zoning: NS & SF-16

Case Address: SEC of FM 552 and FM 1141

Date Created: 12/19/2020

For Questions on this Case Call (972) 771-7745



#### Miller, Ryan

From: Gamez, Angelica

Sent: Tuesday, December 22, 2020 12:13 PM
Cc: Miller, Ryan; Gonzales, David; Lee, Henry
Subject: Neighborhood Notification Program [Z2020-056]

Attachments: Public Notice (12.21.2020).pdf; HOA Map (12.19.2020).pdf

HOA/Neighborhood Association Representative:

Per your participation in the <u>Neighborhood Notification Program</u>, you are receiving this notice to inform your organization that a zoning case has been filed with the City of Rockwall that is located within 1,500-feet of the boundaries of your neighborhood. As the contact listed for your organization, you are encouraged to share this information with the residents of your subdivision. Please find the attached map detailing the property requesting to be rezoned in relation to your subdivision boundaries. Additionally, below is the summary of the zoning case that will be published in the Rockwall Herald Banner on <u>December 25, 2020</u>. The Planning and Zoning Commission will hold a public hearing on <u>Tuesday</u>, <u>January 12, 2021 at 6:00 PM</u>, and the City Council will hold a public hearing on <u>Tuesday</u>, <u>January 19, 2021 at 6:00 PM</u>. Both hearings will take place at 6:00 PM at City Hall, 385 S. Goliad, Rockwall, TX 75087.

All interested parties are encouraged to submit public comments via email to <a href="Planning@rockwall.com">Planning@rockwall.com</a> at least 30 minutes in advance of the meeting. Please include your name, address, and the case number your comments are referring to. These comments will be read into the record during each of the public hearings. Additional information on all current development cases can be found on the City's website:

https://sites.google.com/site/rockwallplanning/development/development-cases.

#### Z2020-056 Zoning Change from SF-16 & NS to PD

Hold a public hearing to discuss and consider a request by Ryan Joyce of Michael Joyce Properties, LLC on behalf of Jen-Liang Wu of Unison Investment, LP for the approval of a *Zoning Change* from a Single-Family 16 (SF-16) District and Neighborhood Services (NS) District to a Planned Development District for Single-Family 10 (SF-10) District land uses on a 121.16-acre tract of land identified as Tract 2 of the J. M. Gass Survey, Abstract No. 88, City of Rockwall, Rockwall County, Texas, zoned Single-Family 16 (SF-16) District and Neighborhood Services (NS) District, generally located at the southeast corner of the intersection of FM-1141 and FM-552, and take any action necessary.

Thank you,

## Angelica Gamez

Planning & Zoning Coordinator City of Rockwall 972.771.7745 Office 972.772.6438 Direct http://www.rockwall.com/planning/

TI- : -	 	les e Diseale	. f		

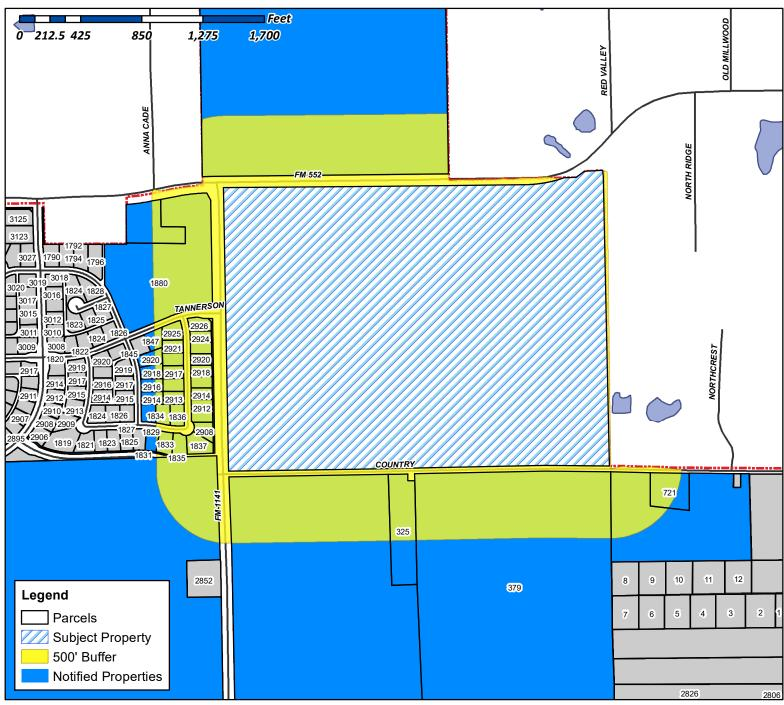
This email was scanned by Bitdefender



# City of Rockwall

Planning & Zoning Department 385 S. Goliad Street Rockwall, Texas 75087 (P): (972) 771-7745 (W): www.rockwall.com The City of Rockwall GIS maps are continually under development and therefore subject to change without notice. While we endeavor to provide timely and accurate information, we make no guarantees. The City of Rockwall makes no warranty, express or implied, including warranties of merchantability and fitness for a particular purpose. Use of the information is the sole responsibility of the user.





Case Number: Z2020-056

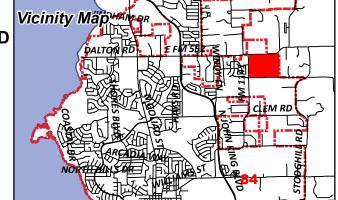
Case Name: Zoning Change from NS & SF-16 to PD

Case Type: Zoning Zoning: NS & SF-16

Case Address: SEC of FM 552 and FM 1141

Date Created: 12/18/2020

For Questions on this Case Call (972) 771-7745





WEIR JAMES B & CRYSTAL 1831 TRAIL DR ROCKWALL, TX 75087 OLIVER MICHAEL 1832 TRAIL DRIVE ROCKWALL, TX 75087 MILLER ANGELA KAY & JOHN RAY 1833 TRAIL DRIVE ROCKWALL, TX 75087

FOSTER BRIAN AND DEIDRE 1834 TRAIL DRIVE ROCKWALL, TX 75087 ALLEN JAMES JR & BARBARA A 1835 TRAIL DRIVE ROCKWALL, TX 75087 SANTOSO HARDJO AND SENDYTIAWATI KURNIAWAN 1836 TRAIL DR ROCKWALL, TX 75087

REAMSBOTTOM DELAYNE 1837 TRAIL DRIVE ROCKWALL, TX 75087

STOVALL KEVIN 1847 TANNERSON DRIVE ROCKWALL, TX 75087 ROCKWALL I S D 1880 TANNERSON ROCKWALL, TX 75087

ERWIN KARL DANIEL EXECUTOR KARL W ERWIN ESTATE 2030 CROSSWOOD LANE IRVING, TX 75063

CITY OF ROCKWALL 205 W RUSK ST ROCKWALL, TX 75087 UNISON INVESTMENT 23545 CRENSHAW BLVD STE 201 TORRANCE, CA 90505

EIDT WILLIAM H AND MARGARET E SHEEHAN/JOHN EIDT 2728 MCKINNON ST APT 1902 DALLAS, TX 75201

KIM BUNNA 2908 BROKEN SPOKE LN ROCKWALL, TX 75087 LIPSEY RANDALL L AND KAREN M 2910 BROKEN SPOKE LN ROCKWALL, TX 75087

RODRIQUEZ MONICA CANO & ISRAEL A JR 2912 BROKEN SPOKE LANE ROCKWALL, TX 75087 FRANCIS SHELBY & KRISTI 2913 BROKEN SPOKE LANE ROCKWALL, TX 75087 KOZLOWSKI BRIAN STEPHEN & JULIE 2914 BROKEN SPOKE LANE ROCKWALL, TX 75087

CONFIDENTIAL 2914 CHUCK WAGON DR ROCKWALL, TX 75087 MARTIN JEFFREY MICHAEL & ELIZABETH DIANE 2915 BROKEN SPOKE LANE ROCKWALL, TX 75087 CURRY JOANNA & SHAWN 2916 BROKEN SPOKE LN ROCKWALL, TX 75087

LOGWOOD DANA CELESTE 2916 CHUCK WAGON DR ROCKWALL, TX 75087 DE MASELLIS ADAM CLAUDE & STEPHANIE DENISE 2917 BROKEN SPOKE LANE ROCKWALL, TX 75087 2018 S M TAYLOR REVOCABLE TRUST STEVEN EUGENE TAYLOR AND MICHELLE DIANE TAYLOR- TRUSTEES 2918 BROKEN SPOKE LANE ROCKWALL, TX 75087

DORROUGH JEFFREY 2918 CHUCK WAGON DR ROCKWALL, TX 75087 GAY VINCENT NEIL AND KERRI L 2919 BROKEN SPOKE LN ROCKWALL, TX 75087 SANTIAGO ABE D AND ROCIO D SIMENTAL 2920 BROKEN SPOKE LANE ROCKWALL, TX 75087

BOYD JOEY D 2920 CHUCK WAGON DR ROCKWALL, TX 75087 RANNIGAN MICHAEL R & RACHELLE LE ANN 2921 BROKEN SPOKE LANE ROCKWALL, TX 75087 DENNISON BOBBY & RAMONA 2922 BROKEN SPOKE LN ROCKWALL, TX 75087 JONAS CHAD & JOANA 2924 BROKEN SPOKE LANE ROCKWALL, TX 75087 BUNCH LLOYD M & LINDA G 2925 BROKEN SPOKE LANE ROCKWALL, TX 75087 QUINTERO JORGE & DELILAH 2926 BROKEN SPOKE LANE ROCKWALL, TX 75087

ERWIN KARL DANIEL EXECUTOR
KARL W ERWIN ESTATE
379 N COUNTRYLN
ROCKWALL, TX 75087

DALTON RANCH OWNERS ASSOC C/O VISION COMMUNITIES MANAGEMENT INC 5757 ALPHA RD STE 680 DALLAS, TX 75240

PEARCE CAROL ALLEY 721 N COUNTRY LN ROCKWALL, TX 75087

ROCKWALL I S D 801 E WASHINGTON ST ROCKWALL, TX 75087 Property Owner and/or Resident of the City of Rockwall:

You are hereby notified that the City of Rockwall Planning and Zoning Commission and City Council will consider the following application:

#### Case No. Z2020-056: Zoning Change from SF-16 & NS to PD

Hold a public hearing to discuss and consider a request by Ryan Joyce of Michael Joyce Properties, LLC on behalf of Jen-Liang Wu of Unison Investment, LP for the approval of a <u>Zoning Change</u> from a Single-Family 16 (SF-16) District and Neighborhood Services (NS) District to a Planned Development District for Single-Family 10 (SF-10) District land uses on a 121.16-acre tract of land identified as Tract 2 of the J. M. Gass Survey, Abstract No. 88, City of Rockwall, Rockwall County, Texas, zoned Single-Family 16 (SF-16) District and Neighborhood Services (NS) District, generally located at the southeast corner of the intersection of FM-1141 and FM-552, and take any action necessary.

For the purpose of considering the effects of such a request, the Planning and Zoning Commission will hold a public hearing on <u>Tuesday, January 19, 2021 at 6:00 PM</u>, and the City Council will hold a public hearing on <u>Tuesday, January 19, 2021 at 6:00 PM</u>. These hearings will be held in the City Council Chambers at City Hall, 385 S. Goliad Street.

As an interested property owner, you are invited to attend these meetings. If you prefer to express your thoughts in writing please return the form to:

#### Ryan Miller

Rockwall Planning and Zoning Dept. 385 S. Goliad Street Rockwall. TX 75087

You may also email your comments to the Planning Department at planning@rockwall.com. If you choose to email the Planning Department please include your name and address for identification purposes.

Your comments must be received by <u>Tuesday, January 19, 2021 at 4:00 PM</u> to ensure they are included in the information provided to the City Council.

USE THIS QR CODE TO GO DIRECTLY

TO THE WEBSITE

Sincerely,

Ryan Miller, AICP Director of Planning & Zoning

MORE INFORMATION ON THIS CASE CAN BE FOLIND AT: https://sites.google.com/site/rockwallplanning/development/development-cases

MORE INFORMATION ON THIS CASE CAN BE FOUND AT. https://sites.google.com/site/fockwaiipiariniing/development-cases
PLEASE RETURN THE BELOW FORM
Case No. Z2020-056: Zoning Change from SF-16 & NS to PD
Please place a check mark on the appropriate line below:
☐ I am in favor of the request for the reasons listed below.
☐ I am opposed to the request for the reasons listed below.
Name:
Address:

Tex. Loc. Gov. Code, Sec. 211.006 (d) If a proposed change to a regulation or boundary is protested in accordance with this subsection, the proposed change must receive, in order to take effect, the affirmative vote of at least three-fourths of all members of the governing body. The protest must be written and signed by the owners of at least 20 percent of either: (1) the area of the lots or land covered by the proposed change; or (2) the area of the lots or land immediately adjoining the area covered by the proposed change and extending 200 feet from that area.

PLEASE SEE LOCATION MAP OF SUBJECT PROPERTY ON THE BACK OF THIS NOTICE

Property Owner and/or Resident of the City of Rockwall:

You are hereby notified that the City of Rockwall Planning and Zoning Commission and City Council will consider the following application:

Case No. Z2020-056: Zoning Change from SF-16 & NS to PD

Hold a public hearing to discuss and consider a request by Ryan Joyce of Michael Joyce Properties, LLC on behalf of Jen-Liang Wu of Unison Investment, LP for the approval of a Zoning Change from a Single-Family 16 (SF-16) District and Neighborhood Services (NS) District to a Planned Development District for Single-Family 10 (SF-10) District land uses on a 121.16-acre tract of land identified as Tract 2 of the J. M. Gass Survey, Abstract No. 88, City of Rockwall, Rockwall County, Texas, zoned Single-Family 16 (SF-16) District and Neighborhood Services (NS) District, generally located at the southeast corner of the intersection of FM-1141 and FM-552, and take any action necessary.

For the purpose of considering the effects of such a request, the Planning and Zoning Commission will hold a public hearing on <u>Tuesday, January 19, 2021 at 6:00 PM</u>, and the City Council will hold a public hearing on <u>Tuesday, January 19, 2021 at 6:00 PM</u>. These hearings will be held in the City Council Chambers at City Hall, 385 S. Goliad Street.

As an interested property owner, you are invited to attend these meetings. If you prefer to express your thoughts in writing please return the form to:

Ryan Miller

Rockwall Planning and Zoning Dept. 385 S. Goliad Street Rockwall, TX 75087

You may also email your comments to the Planning Department at planning@rockwall.com. If you choose to email the Planning Department please include your name and address for identification purposes.

Your comments must be received by <u>Tuesday, January 19, 2021 at 4:00 PM</u> to ensure they are included in the information provided to the City Council.

Sincerely,

Ryan Miller, AICP Director of Planning & Zoning

MORE INFORMATION ON THIS CASE CAN BE FOUND AT: https://sites.google.com/site/rockwallplanning/development/development-cases

PLEASE RETURN THE BELOW FORM

Case No. Z2020-056: Zoning Change from SF-16 & NS to PD

Please place a check mark on the appropriate line below:

- ☐ I am in favor of the request for the reasons listed below.
- I am opposed to the request for the reasons listed below.

I AM OPPOSED TO THE REQUEST. IT IS NOT IN AGREEMENT WITH THE CITY'S COMPREHENSIVE PLAN. ALSO, THE HIGH DENSITY NEIGHBORHOOD WOULD ADD ADDITIONAL OVERBURDED TO FM 1141, OFTEN BACKED UP WITH HAY'S ELEM. QUEUE UND.

Name: KEUIN STOVALL

Address: 1847 TANNERSON DR. ROCKWALL, TX 75087

Tex. Loc. Gov. Code, Sec. 211.006 (d) If a proposed change to a regulation or boundary is protested in accordance with this subsection, the proposed change must receive, in order to take effect, the affirmative vote of at least three-fourths of all members of the governing body. The protest must be written and signed by the owners of at least 20 percent of either: (1) the area of the lots or land covered by the proposed change; or (2) the area of the lots or land immediately adjoining the area covered by the proposed change and extending 200 feet from that area.

PLEASE SEE LOCATION MAP OF SUBJECT PROPERTY ON THE BACK OF THIS NOTICE

TO GO DIRECTLY

TO THE WEBSITE

## 748 MONTEREY DRIVE (LAKEVIEW SUMMIT SUBDIVISION) - OUTSIDE OF 500' BUFFER

## Miller, Ryan

From:

Sent: Tuesday, December 29, 2020 1:09 PM

To: Miller, Ryan

Subject: Development at 552 and 1141

Sir,

It is with high respect that I address this situation. Our traffic at 205 and Lakeshore Dr. is well above capacity, and allowing this new dense development will further destroy our established communities by increasing accidents and massive traffic.

Please refuse this poorly planned atrocity, it will bring the worst out of what already is a tight situation.

Many lives are at stake here.

Respectfully,

Al Estrada 748 Monterey Drive ROCKWALL Tx 75087-6639

This email was scanned by Bitdefender

## 3009 PANHANDLE DRIVE (DALTON RANCH SUBDIVISION) - OUTSIDE OF 500' BUFFER

## Miller, Ryan

From:

Sent: Tuesday, December 29, 2020 12:43 PM

To: Miller, Ryan

Subject: Proposed development 552/1141

Follow Up Flag: Follow Up Flag Status: Follow Up

Due to Covid 19 we prefer not to come to the meeting tonight but, as a family living in Dalton Ranch we want it known that we are opposed to any residential development going in on the corner of 1141 and 552. There are far too many residences going in on this side of Rockwall and the roads, schools and shopping cannot possibly handle more people and more houses. Look at all the houses going in off John King alone. There is an entire development ready to start building more houses across from Stonecreek and Stonecreek is still actively building. Already it is difficult to eat out in North Rockwall, too few restaurants, and grocery shopping on the weekend is a nightmare. North Rockwall needs more shopping and more restaurant choices, get a Trader Joe's, concentrate on giving the people who live here more rather than giving us more people!

Heather Lee

Sent from my iPhone

This email was scanned by Bitdefender

CAUTION: This email originated from outside of the organization. Do not click links or open attachments unless you recognize the sender and know the content is safe.

#### 3025 BARTON SPRINGS (DALTON RANCH) - OUTSIDE OF 500' BUFFER

## Miller, Ryan

From:

Sent: Tuesday, December 29, 2020 1:31 PM

To: Miller, Ryan

Subject: Development on 552 and 1141

#### Good Afternoon,

The proposed development on 552 and 1141 does not fit the area. Rockwall is growing too fast. If we continue to take away the beautiful land and mature trees the appeal of Rockwall will get lost in a sea of houses. The appeal of North Rockwall is the large estates on large lots, not maximized housing profit- that is Frisco!!

I have first hand experience to how these new housing developments have effected the existing residents. My daughter attends Hays Elementary. In 2nd grade she had to take her lunch at 10:45 to accommodate all of the students to get through the lunch line. In 3rd grade the school got rid of their pre-k program and to accommodate a influx of students that all enrolled last minute the school put my daughter in a classroom in the pre-k hall Isolated away from the 3rd grade hall. Nearly 50% of the class were new students. My daughter was in the only self contained classroom Isolated in the pre-k hall because there was no room for the extra kids to switch classrooms like the other 3rd grade classes for different subjects during the day. She saw none of her friends and was pretty miserable. It felt so unfair considering I live 6 houses away from the school. This is our neighborhood school and there was no room for us.

There needs to be consideration for existing residents when these profit hungry builders come through our town. Their actions affect our quality of life.

Me and my family are opposed to this new development.

Janae McMillan

Sent via the Samsung Galaxy S9, an AT&T 5G Evolution capable smartphone Get Outlook for Android

This email was scanned by Bitdefender

#### 3018 PANHANDLE DRIVE (DALTON RANCH) - OUTSIDE OF 500' BUFFER

## Miller, Ryan

From: julie barrow <julie\_barrow@sbcglobal.net>
Sent: Saturday, January 2, 2021 9:59 PM

To: Planning Subject: Z2020-056

Dear planning and Zoning - my email is to document my opposition to the current proposed development. As a homeowner in Dalton Ranch the number of houses being proposed is not in keeping with the city's master plan of estate sized lots. The developer is attempting to count the over 30 acres of flood plain for density purposes and I'm sure you can agree that is shady. The home lot sizes will not be estate sized and the look and feel will not be what the master plan outlines. Lastly - the number of students that will result from this proposed number of homes will cause a significant strain to the already over populated schools of RiSD. We have seen trailers down the street erected to accommodate children and my now freshman attended Hays during the "trailer" years and it is not the best situation for student and / or teachers. We couldn't begin to social distance during the pandemic at the high school so I think it would be prudent to hold off on creating more new students than the plan calls for by the city approved master plan.

Please vote no the proposed increase deviation of the plan and keep the look and feel that the tax paying residents desire.

Sincerely, Julie Hall-Barrow 3018 Panhandle Dr. 501-950-4932

This email was scanned by Bitdefender

CAUTION: This email originated from outside of the organization. Do not click links or open attachments unless you recognize the sender and know the content is safe.

#### 3323 ROYAL RIDGE DRIVE (BREEZY HILL SUBDIVISION) - OUTSIDE OF 500' BUFFER

Gamez, Angelica

From: Sent: Kate Wells <katenricky@aol.com> Friday, January 8, 2021 9:57 AM

To: Subject: Planning Z2020-056

No reply necessary- I just wanted to share my insight as a fairly new to Rockwall (17 months here now) resident. I have 2 areas of concern and opposition to this proposed project/plan. Coming from the Houston area and seeing what over-building (small lots, lots of houses and concrete) without the infrastructure to support the increased residents, lack of drainage and runoff issues does to not only that direct area but the areas around it I can say if this occurs we will be moving from the area. You can look up Longwood subdivision in Cypress, Tx and see a (once upscale) neighborhood with a "small creek" that has a golf course as a flood plain area. After living there for years nearby neighborhood/development overbuilding resulted in our small creek to start flooding all of the homes that were at the time in a 500 year flood plain. We won't stick around to have that happen here. Second we have 2 children at Hays elementary. Even if I wasn't concerned with the roads and traffic and overbuilding/flooding, a development this size across from the school is going to fill it up quickly. We knew that there would be one year of overcrowding before Hamm Elementry opened but it's been a drastic change in class sizes since.

All that to say, I'm not opposed to this being developed in a way that would be far less houses on larger lots resulting in less vehicles traveling the already overcrowded roads as well as the developer (not tax \$) making adjustments to drainage and flooding concerns.

Thanks in advance.

Kate Wells

This email was scanned by Bitdefender

CAUTION: This email originated from outside of the organization. Do not click links or open attachments unless you recognize the sender and know the content is safe.

#### NO ADDRESS PROVIDED (SADDLEBROOK SUBDIVISION) - OUTSIDE OF 500' BUFFER

## Miller, Ryan

From:

Sent: Tuesday, December 29, 2020 11:26 PM

To: Miller, Ryan

Subject: Planned dev corner 1141 & 552

Regarding the above planned development I would like to voice my disproval on this. Our city is becoming over populated with new developments. That results in more traffic with roads that can't accommodate the number of cars!

Also FM 552 and 1141 are too small for the amount of traffic this development will bring to the area.

I live on Saddlebrook off 1141. This area of Rockwall still has the country feel but with this development and others around that country feel is slipping away!

Martha Griffey

Sent from AT&T Yahoo Mail on Android

This email was scanned by Bitdefender

## 809 CALM CREST DRIVE (BREEZY HILL SUBDIVISION) - OUTSIDE OF 500' BUFFER

Gamez, Angelica

From:

Natalie Roberts < nataliejroberts 71@icloud.com>

Sent:

Monday, January 4, 2021 8:39 AM

To: Subject:

Z2020-056

I am writing in regard to the proposed plan to build 262 houses on the north side of Rockwall by Hayes. I am strongly against this proposal. This area is out in the country part of Rockwall where we don't need City density. The homes should be built on larger half acre plus lots to maintain the country feel of the area just like Heath does. Land is very valuable in Rockwall and houses on lots this small would harm the overall value of the area. Thank you.

**Natalie Roberts** 

Sent from my iPhone

This email was scanned by Bitdefender

## 609 AMHERST DRIVE (STONE CREEK SUBDIVISION) - OUTSIDE OF 500' BUFFER

## Miller, Ryan

From: jimsmithtexas@aol.com

**Sent:** Monday, January 11, 2021 4:06 PM

To: Planning; Miller, Ryan

**Subject:** Z2020-056

Importance: High

This e-mail is in regards to Z2020-056.

This developer is using 33.15 acres of floodplain area to calculate the 2.162 density.

To prevent developers from using unbuildable land to circumvent the density set forth in the Comprehensive Plan, I am wondering if P& Z could establish a precedent that no matter what the total average acreage is in the project, all lots must be 16,000s.f. or greater.

If this is not desirable, could the use of floodplain acreage or unbuildable acreage used to calculate lot density be limited to a percentage, possibly 10%?

Allowing the developer to use over 33 acres (over 27% of the total project acreage) of floodplain to calculate density is not in the best interest of Rockwallians.

Thanks,

Jim & Shirley Smith 609 Amherst Drive Rockwall, TX 75087

This email was scanned by Bitdefender

#### OUTSIDE OF CITY LIMITS (844 OLD MILLWOOD ROAD)

## Miller, Ryan

From: Ajsmith890 <ajsmith890@gmail.com>
Sent: Saturday, January 2, 2021 10:18 PM

To: Planning

Subject: Subject: Z2020-056

To whom it may concern,

I live off of Old Millwood road ... and Camp Creek bisects my property. A decade ago, it would take 11 inches of rain for the creek to swell and breach.... flooding the land at Beth Talleys place and my place and on down.

Today, with half that, the creek breaches. The continual development of the North side of town has increased the run off to a point where those of us impacted by flood plains are being washed away. The rain absorbing pasture land is being stripped away and replaced with concrete and the waters pushed on to camp creek and those of us down stream.

Rockwall has a thousand or more lots available for building. This plat of land is mostly flood plain and would be wise to be developed as a green belt or park like Harry Meyers. A housing development would add to the existing flooding issue as well as impact traffic to 552 as well as the school.

Celia Hays is finally not popping at the seams from Overcrowding. Please veto this proposal and keep North Rockwall with the country and Ag feel that those of us that have been here a long time made it to be

AJ Smith 844 Old Millwood Rd

Sent from my iPhone

This email was scanned by Bitdefender

CAUTION: This email originated from outside of the organization. Do not click links or open attachments unless you recognize the sender and know the content is safe.

## OUTSIDE OF CITY LIMITS (329 FARM LANE IN ROCKWALL COUNTY)

## Miller, Ryan

From:

Sent: Tuesday, December 29, 2020 1:35 PM

To: Miller, Ryan

Subject: 1141 and 552 project

Please include this Email as part of the packet for the city review tonight of the project At the intersection of 5 52 and 11 41 area my name is Doug pritchard and I live at 3 6 to farm lane rockwall 750873 this is basically around the corner from where that project will be located. The city has done nothing to Decrease traffic congestion in this area particularly as relates to that intersection. As it is right now it is very dangerous interaction it will only get more dangerous with a significant vehicle traffic increase. A traffic signal is not the only solution.

This email was scanned by Bitdefender

## **OUTSIDE OF CITY LIMITS (254 MARTY CIRCLE)**

## Miller, Ryan

From: Elizabeth A C Talley <canchaser16000@me.com>

**Sent:** Sunday, January 3, 2021 12:00 PM

To: Planning Subject: Z2020-056

I am opposing the developer that is trying to add 262 houses to a small piece of land across from Hays Elementary School on 1141. My understanding is the issue that they are using 33 acres of flood plain land to calculate housing density. Building in and around the flood plain will result in even more flooding of Camp Creek and land in the Anna Cade/ Camp Creek/ Old Millwood area.

The high home density development causes a lot of problems for those of us along the creek.

Please contact me, Beth Talley, as I would like to have information for the next meeting for this developer.

Beth Talley 214-460-2818

This email was scanned by Bitdefender

#### OUTSIDE OF CITY LIMITS (747 CAMP CREEK ROAD)

## Miller, Ryan

From: jdaleale@yahoo.com

Sent: Tuesday, January 5, 2021 7:54 PM

To: Planning Subject: Z2020-056

#### Sir/Madam

I am very concerned about the proposed development being considered on FM1141 across from Hays Elementary School.

In addition to the massive increase in traffic on the sub standard roads in the area, it will also increase the velocity of the drainage into Camp Creek, resulting in increased flooding on Old Millwood and Camp Creek Residences who already have problems during heavy rain. Many times, even recently the road has been closed due to flooding. Adding these residences along with the concrete run off will decrease the seepage into the soil and increase the runoff into the creek.

I urge you to vote down this proposal until a more detailed plan can be developed to accommodate the concerns of the existing home owners in the area.

Sincerely

John Dale

Camp Creek Resident.

This email was scanned by Bitdefender

## OUTSIDE OF CITY LIMITS (200 CAMP CREEK ROAD)

## Miller, Ryan

From: Rick Wells <r\_wells@sbcglobal.net>
Sent: Sunday, January 3, 2021 12:45 PM

To: Planning Subject: Z2020-056

The density calculations of this development appears to include the flood zone area. That is misleading the density calculations. At 262 homes, 121 acres minus 33 for flood supports 2.9 houses per acres. Those smaller lots in the middle of the development are to small. To maintain proposed density of 2.16, total home count should be 190.

Rick Wells 200 camp creek rd Rockwall

This email was scanned by Bitdefender

CAUTION: This email originated from outside of the organization. Do not click links or open attachments unless you recognize the sender and know the content is safe.

## 2007 SLEEPY HOLLOW LANE (CITY OF HEATH)

## Miller, Ryan

From:

Sent: Tuesday, December 29, 2020 1:55 PM

To: Miller, Ryan

Subject: Item number 8 for public hearing

This question was asked, addressed and answered in November 2020. The same issues exist today as then.

One additional consideration; how will the City answer the future residents (voters and tax payers) of that new development when the creek floods? Will the City's answer be the HOA is responsible for flood damage repair to common areas?

Steve Taylor

This email was scanned by Bitdefender

October 16, 2020

City of Rockwall Attn: Ryan Miller, AICP 385 S Goliad St Rockwall, TX 75087

Dear Mr. Miller,

Michael Joyce Properties, LLC is requesting that our project be taken to the November 10<sup>th</sup>, 2020 Planning and Zoning Meeting. This project is the development of 121.16 Acres in the J.M. Glass Survey, Tract 2 Abstract 88, City of Rockwall, Rockwall County, located at the Southeast corner of F.M. 552 and F.M. 1141.

The property is currently zoned NS and SF - 16. We are proposing a development of Single-Family Residential homes on 7,000 - 8,400 square foot lots. This community will provide for a greater variety of housing that the market demands and will still reflect the beautiful aesthetic of the surrounding communities like Stone Creek and Breezy Hill, and the City of Rockwall as a whole.

We look forward to working with the City once again to develop another gorgeous development.

Cordially Yours,

Ryan Joyce

## Miller, Ryan

From: Adam Buczek <abuczek@skorburgcompany.com>

Sent: Tuesday, January 5, 2021 3:06 PM

To: Miller, Ryan

Cc: Kevin Harrell; JR Johnson

**Subject:** Nelson Lakes - revised PD mark ups and concept plan

Attachments: Draft Ordinance Mark-ups\_(1.05.2021).pdf; Nelson Lake Concept Plan\_1-5-2021.pdf

Ryan,

Please see attached Nelson Lakes edits / revisions.

Highlighted / summary of the concept plan changes to even more follow P&Z guidance:

- Removed 2 more lots (so we've reduced total lot count by 5 lots from the initial submittal)
- We further reduced the 60' lot type from 57% to 51.5% (5 fewer 60's from the work session version)
- We increased the 70's by 7 lots (from 23.2% to 26.1% of the total lots)
- We increased the 72's by 5 lots (from 19.8% to 22.2% of the total lots)

So now – this is now in all material respects a plan that has essentially half of all lots being 70' wide or greater. As an aside – there are several 60's on end / corner lots that are wider than 70' but are still yellow because they couldn't meet the 70' side setback requirement, but from a streetscape standpoint – they will look and feel like 70's because of their extra lot width.

Best Regards,

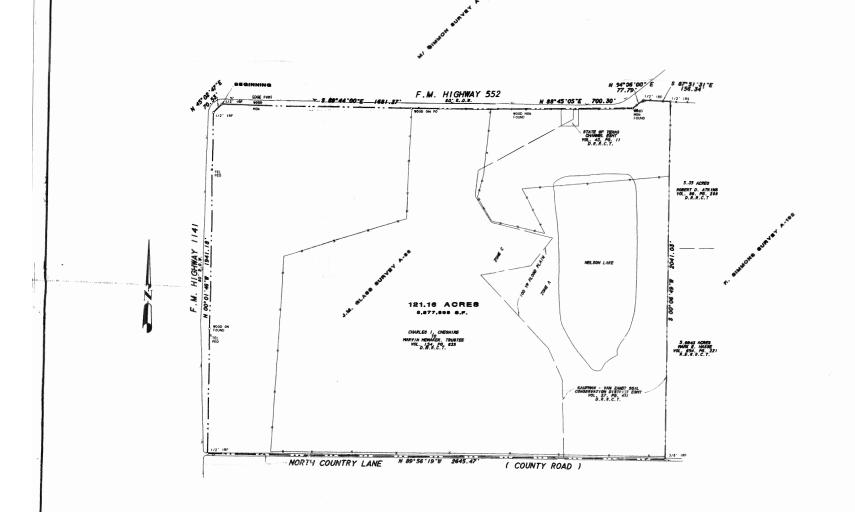
Adam J. Buczek
Development Partner
Skorburg Company

024 4 14/2 - 1 - 1 - 1 - 1 - 1 - 1

8214 Westchester Drive, Suite 900 Dallas, Texas 75225

Ph: (214) 888-8843 Cell: (817) 657-5548 Fax: (214) 888-8861

This email was scanned by Bitdefender



#### DESCRIPTION

All that certain lot, tract or percel of tend situated in the J.M. GLASS SURVEY, ABSTRACT NO. 88, received County, Teass, and being all of that tract of land as described in a Warrante deed from Charles I. Charles by Marrich Manhalmater, Trustee, detect April 23, 1850, and being recorded in Volume 131, April 63, of the Deed Records of Rockwell County, Teass, and being more particularly described as

BEGINNING at a 1/2" iron rod found for corner at the East cut back corner at the terrection of the East cipits of way, line of F.M. Highway 1141 (80" R.O.W.) with the South right of way for the property of the Corner of the Co

THENCE along the South right-of-way line of said F.M. Highway 552 the following

S. 69 deg. 44 min. 00 sec. E. ( Controlling bearing ) a distance of 1681.27 feet to a 1/2" iron rod found for corner;

N. 88 deg. 45 min. 05 sec. E. a distance of 700.30 feet to a tack found in wood monument for corner:

N. 54 deg, 06 mln. 00 sec. E. a distance of 77.79 feet to a 1/2" iron rod found for corner:

THENCE 8, 87 deg. 51 min. 31 sec. E. leaving the South line of said F.M. Highwa

THENCE S. 00 deg. 06 min. 49 sec. E. atong the East line of said Menaker tract a listance of 2041,03 feet to a 3/6" from rod found for corner in the center of

North Country Laine (country road);
THENCE N. 89 deg. 86 min. 19 sec. W. along and near said center of North Coun

THENCE N. 00 deg. 01 min. 46 sec. W. with the East right-of-way line of said F.M.

THENCE N. 45 deg. 02 min. 47 sec. E. along the East right-of-way line of said highway a distance of 70.50 feet to the POINT OF BEGINNING and containing 121 acres of 5.277.595 auture feet of land.

#### NOTE

 According to F.E.M.A. Flood Insurance Rate Map. Community Panel No. 480543 0035 B dated SEPT 17, 1980, this property lies in Zones A & C. Part of this property does appear to lie within a 10Bayes flood relain.

2) BEARING SOURCE IS RECORDED DEED IN VOL. 154, PG. 625, D.R.R.C.T.

#### SURVEYOR'S CERTIFICAT

I, Harold D. Fetty, III, Registered Profresional Land Surveyor No. 5034, 6b hereby certify first the above plant of the properly surveyed for ROCKWALL COUNTY ABSTRACT & IIII. LE COMPAN 14 123 Acres on PM 552 and PM 1541. Rockwall County, Texes, is the result of a careful collection of the best exidence evaluates to the end my opinion is based on the feats as liquid at the time of survey. This surveness the requirements of the Minimum Canadards of Practice are graved and published by the Tops Board of Rockwall Land Surveying, efficience September 1, the 15th contents of the Minimum Canadards of Practice are graved and published by the Tops Board of Rockwall Land Surveying, efficience September 1, the 15th contents of the Minimum Canadards of Practice are graved and published by the Tops and Practice a



THIS INDENTURE, made this 27 day of april, 1956, by and between his wife, residents of the County of Rockwall, State of Texas, hereinafter referred to as the hereinafter referred to as the second party,

#### WITNESSETH THAT:

WHEREAS, The Secretary of Agriculture, United States Department of Agriculture, has been authorized by the Congress to carry out a program of assistance to local agencies and organizations in planning and installing works and measures for watershed protection, flood prevention, and agricultural phases of the conservation, development, utilization and disposal of water, and

WHEREAS, the second party is cooperating in said program in the <u>Trinity River</u>
Upper Fast Fork Javerals watershed, State of Texas, in connection with which
the second party desires to secure certain rights in, over and upon the hereinafter described land of the first party.

THEREFORE, for and in consideration of One Dollar (\$1.00) and the benefits accruing to the first party from the installation of said program and other good and valuable considerations, the receipt whereof is hereby acknowledged, the first party does hereby grant and convey unto the second party an easement in, over and upon the following described land situated in the County of Rockwall ..., State of Texas, to-wit:

125.76 ac. tract of land deeded to J.M. Nelson by S.R. McGreary in the J.M. Goss survey and recorded in Book 10 page 299 of the Rockwall Tounty, Texas Deed Records.

- land for the installation, operation, maintenance and inspection of the following described works and measures, and for the storage of waters that may be impounded by any dam or other reservoir structure described below. Floodwater retarding structure, including dam, emergency spillway, adjacent work areas, find portion of the sediment and detention pools. Trees and brush will be cleared from dam, spillway and sediment pool area as determined necessary by the second party. Fill materially will be taken from the sediment pool and spillway if needed and suitable. Project involves acres, more or less of the above described lands.
  - \*-3. The first party reserves the right to use said land or any part thereof at any time and for any purpose, provided such use does not damage the structure or interfere with the full enjoyment by the second party of the easement herein conveyed.

ing in good repair the works and measures herein described.

- 4. The second party shall have the right to construct fences and gates around the structures, and such fences and gates shall not be changed in any way except by the consent of the second party.
- 5. This easement shall include the right of ingress and egress at any time over and upon said land and any adjoining land camed by the first party.
- 6. This easement shall include all easements, rights-of-way, rights, privileges and appurtenances in or to said land that may be necessary, useful or convenient for the full enjoyment of the easement herein conveyed.
- 7. The first party hereby releases the second party from any and all claims for damages arising out of or in connection with the installation, operation and maintenance of the works and measures herein described:

Floodwater Retarding Structure Site 3 E

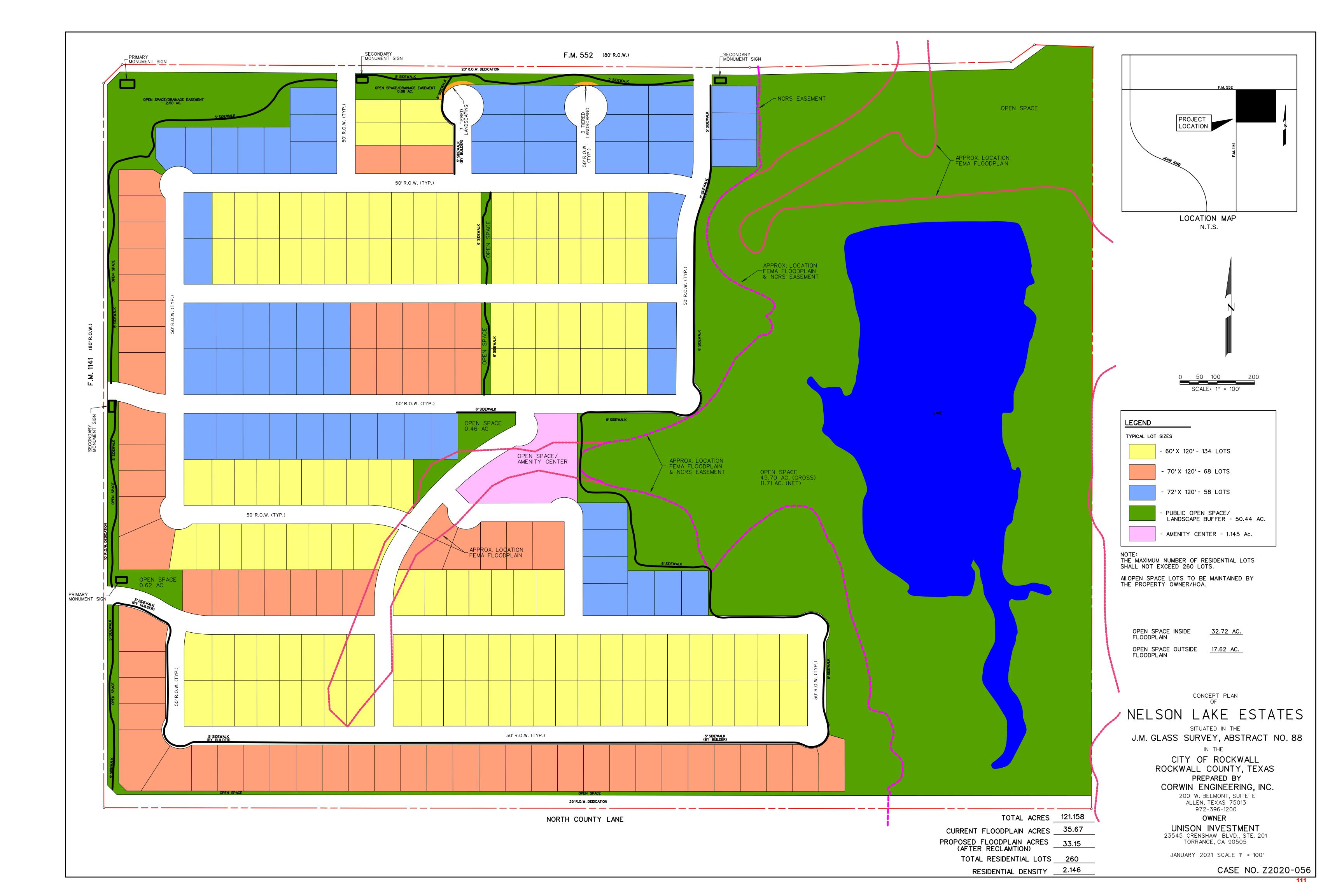
8. The first party hereby warrants the title to said land; however, the easement herein conveyed shall be subject to any essements, rights-of-way, or mineral reservations or rights now outstanding in third persons. This easement shall not pass, nor shall same be construed to pass, to the second party any fee simple interest or title to the above described lands.

9. In the event the easement described herein is abandoned, the rights, privileges, and authority granted hereunder to the second party shall cease and determine.
IN WITNESS HEREOF, the parties hereto have hereunto subscribed their names and affixed their seals as of the day and year first above written.
2 James R. Anusphier
an Oburn I to others of mon onelson
James R. Dudney (B) (Styneture of first party)
4 Mrs. Lennis, Holyan Connelly Kaufman Van Zandt Soil Conservation District
May Dee Melson V To I leave the Many Dee Melson V To I leave the Menson of the Melson V To I leave the Menson of the Melson V To I leave the Menson of the Melson V To I leave the Mels
Chairman, Board of Supervisors
THE STATE OF COUNTY OF
BEFORE ME, the undersigned, a Notary Public in and for said County and State, on this day personally appeared
names are subscribed to the foregoing instrument and acknowledged to me that they each executed the same for the purposes and consideration therein expressed, and the said
from her husband, and having the same fully explained to her, she, the said acknowledged such instrument to be
her act and deed, and she declared that she had willingly signed the same for the purposes and consideration therein expressed, and that she did not wish to retract it.
A. D. 1986.
Notary Public in and for
SEAL
My Commission Expires: 4 - /- 37 County,
THE STATE OF Texas
COUNTY OF Rockwall
BEFORE ME, the undersigned, a Notary Public in and for said County and State, on this day personally appeared Mrs. J.M. Nelson known to me to be the person whose name is subscribed to the foregoing instrument, and acknowledged to me that she executed the same for the purposes and consideration therein expressed.
GIVEN UNDER MY HAND AND SEAL OF OFFICE this, the 27 day of April A. D. 196.
Notary Public in and for Rockwall
Rockwall County Toxas
SEAL My Commission Expires: June 1, 1957

THE STATE OF
COUNTY OF
BEFORE ME, the undersigned, a Notary Public in and for said County and State, on this day personally appeared Allow (1980) and whose names are subscribed to the foregoing instrument and acknowledged
to me that they each executed the same for the purposes and consideration therein expressed, and the said Mary Dec Nelson wife of the said.
Alton A. Nelson having been examined by me privily and apart from her husband, and having the same fully explained to her, she, the said  Mary Doe Nelsonacknowledged such instrument to be
her act and deed, and she declared that she had willingly signed the same for the purposes and consideration therein expressed, and that she did not wish to retract it.
GIVEN UNDER MY HAND AND SEAL OF OFFICE this, the day of, A. D. 1957
BETTY ARBANT, Rethe arant.
SEAL  My commission expires: une 1957 Edan County, Odeson Villas)
THE STATE OF
COUNTY OF Sosque
BEFORE ME, the undersigned, a Notary Public in and for said County and State, on this day personally appeared
and Mrs. Lennie Melson Cars, his wife, both known to re to be the persons whose names are subscribed to the foregoing instrument and acknowledged to me that they each executed the same for the purposes and consideration therein expressed, and the said <u>Lennie Nelson Carr</u> , wife of the said
Henry A. Carr having been examined by me privily and apart
Lennie Nelson Carr acknowledged such instrument to be her act and deed, and she declared that she had willingly signed the same for the
purposes and consideration therein expressed, and that she did not wish to retract it.
GIVEN UNDER MY HAND AND SEAL OF OFFICE THIS, the 13 day of Feb.
A. D. 1957.
Notary Public in and for
Basque, County Duc
SEAL:
My commission expires:
THE STATE OF TEXAS.
COUNTY OF Rockwall
, in and for said County, Texas, on this day personally appeared  Jennie Nelson Rodgers, wife of K, Barto Rodgers
known to me to be the person whose name is subscribed to the foregoing instrument, and having been examined by me
privily and apart from her husband, and having the same fully explained to her, she, the said Jennie Nelson Rodgersacknowledged such instrument to be her act and deed, and
she declared that she had willingly signed the same for the purposes and consideration therein expressed, and that she did not wish to retract it.
Trank Danagh
(L.S.) Rockwall Co. Texas

THE STATE OF Texas
COVENING OF
COUNTY OF
BEFORE ME, the undersigned, a Notary Public in and for said County and State, on this day personally appeared
and <u>(uslee Nelson Watkens)</u> his wife, both known to me to be the persons whose names are subscribed to the foregoing instrument and acknowledged to me that they each executed the same for the purposes and consideration therein expressed, and the said <u>Asloe Nelson Watkins</u> , wife of the said
Melbunn I Watkins  having been examined by me privily and apart  from her husband, and having the same fully explained to her, she, the said  Aslee Nelson Watkins  acknowledged such instrument to be her act  and deed, and she calared that she had willingly signed the same for the  purposes and consideration therein expressed, and that she did not wish to  retract it.  GIVEN UNDER MY HAND AND SEAL OF OFFICE THIS, the 27 day of January,
GIVEN UNDER MY HAND AND SEAL OF OFFICE THIS, the 29 day of January,
A. D. 195. 7.
Notary Jublic in and of a sollow
, County
SEAL: My commission expires: 4/57
THE STATE OFTexas
COUNTY OF BEFORE ME, the undersigned, a Notary Public in and for said Gounty and
State, on this day personally appeared Cames R. Menpful and
Sons whose names are subscribed to the foregoing instrument and acknowledged to me that they each executed the same for the purposes and consideration
therein expressed, and the said Omaree Nelson Murphyee of the said
having been examined by me privily and apart from
her husband, and having the same fully explained to her, she, the said  Omaree Nelson Murphree acknowledged such instrument to be
omaree Nelson Murphree acknowledged such instrument to be her act and deed, and she declared that she had willingly signed the same for the purposes and consideration therein expressed, and that she did not wish to retract it.
Umasee Delson Murphice
A. D. 195
Durudle has dis
SEAL Notary Public in and for Dalla
My commission expires: 6-1-3 County, Teyco

THE STATE OF
COUNTY OF Rockwall
BEFORE ME, the undersigned, a Notary Public in and for said County and State, on this day personnally appeared
known to me to be the person whose name is subscribed to the foregoing instrument, and acknowledged to me that he executed the same for the purposes and consideration therein expressed.
GIVEN UNDER MY HAND AND SEAL OF OFFICE this, the /// day of Jan. A. D. 195 7.
Netary Public in and for Rockwall
Tockewall, County, Texas
THE STATE OF TEXAS
COUNTY OF ROCKWALL
BEFORE ME, the undersigned, a Notary Public in and for said County and State on this day personally appeared ANMIS A MANNEY and and State of the persons whose parent are the state of the persons whose parent are the state of the persons whose parent are the state of the state of the persons whose parent are the state of the persons whose parent are the state of the s
sons whose names are subscribed to the foregoing instrument and acknowledged to me that they each executed the same for the purposes and consideration therein expressed, and the said
While K budney having been examined by me privily and apart from the husband, and having the same fully explained to her, she, the said acknowledged such instrument to be
her act and deed, and she declared that she had willingly signed the same for the purposes and consideration therein expressed, and that she did not wish to retract it.  SIGNED: Tames & Dudney  SIGNED: Was I Sele, Dudney
GIVEN UNDER MY HAND AND SEAL OF OFFICE this, the 28th day of June A. D. 195 5
IT Legland
My commission expires: 6-1-1957 Rackwall County, Joseph
THE STATE OF Texas Julian X
COUNTY OF Rockwall 1
BEFORE ME, the undersigned, a Notary Public in and for said County and State, on this day personally appeared K, Barto Rodgers known to me to be the person whose name is subscribed to the foregoing instrument, and acknowledged to me that he executed the same for the purposes and consideration therein expressed.
GIVEN UNDER MY HAND AND SEAL OF OFFICE this, the 3 day of Jan. 4. D. 19_57
Notary Public in and for Rockwall County Texas
SEAL Ny Commission Expires: 6-1-1957
FILED FOR RECORD /6 DAY OF Oppie A.D. 1958, AT 2-30 M.
DERWOOD WIMPEE, CLERK COUNTY COURT, ROCKWALL COUNTY, TEXAS.
DERWOOD WIMPEE, CLERK COUNTY COURT, ROCKWALL COUNTY, TEXAS.



### FISCAL IMPACT ANALYSIS TOOL

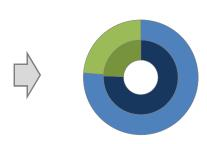
ASSUMPTIONS: (1) All values are based on the Appraised Value and <u>not</u> the Market Value; (2) All Agricultural (AG) District land is assumed to be residential under Current Zoning and zoned in accordance to the Future Land Use Map under Current Zoning at Build Out. <u>DISCLAIMER</u>: The information provided below is not a reasonable basis for the approval or denial of any zoning case. This is a general tool that is meant to assist elected and appointed officials in the understanding the potential fiscal impacts of a zoning request, and to track conformance to the Comprehensive Plan's targeted land use ratios of 80% residential to 20% commercial land use, which is intended to yield a 67% residential value to 33% commercial value.

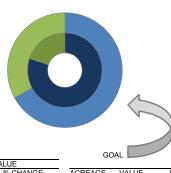
<u>SUMMARY OF METHODOLOGY:</u> The methods used in this study are based on a rough fiscal impact analysis, and involve reducing the City's land values down to a per square footage cost to estimate potential impact on existing property value. The cost of service model is constructed around the City's current fiscal year costs versus the percentage of land area that is currently residential and non-residential. A per capita multiplier and average cost method were used to estimate sales tax.

CASE NO.: Z2020-045

<u>CASE NAME:</u> Zoning Change (SF-16 & NS to PD) [Nelson Lake Estates]








	PRESENT						
•	LAND USE			LAND VAI	LUE		
-	ACRES	%		EST. PROP. VALUE	%		
RESIDENTIAL	10,934.11	75.49%		\$ 4,086,072,836.39	75.92%		
NON-RESIDENTIAL	3,550.31	24.51%		\$ 1,296,229,067.61	24.08%		
	14,484.42	100.00%		\$ 5,382,301,904.00	100.00%		
OPEN SPACE	2,487.57			\$ 380,531,381.26			

\$ 5,762,833,285.26




CHANGE						
LAN	D USE		LAND V	ALUE		
CH. ACRES	% CHANGE		CHANGE IN VALUE	% CHANGE		
15.36	0.11%		73,672,929.38	1.37%		
(16.36)	-0.11%		(117,478.46)	0.00%		
			73,555,450.92	1.37%		

CHANGE

<b>ACREAGE</b>	VALUE	DIFFERENCE
80%	67%	-9.24%
20%	33%	-9.24%
100%	100%	

	PRE	SENT	
•	ACRES	%	
RESIDENTIAL	19,697.30	80.41%	
NON-RESIDENTIAL	4,799.77	19.59%	
-	24,497.07	100.00%	
-			
OPEN SPACE	6,114.49		
-	<u>-</u>		
TOTAL	30,611.56		
•			

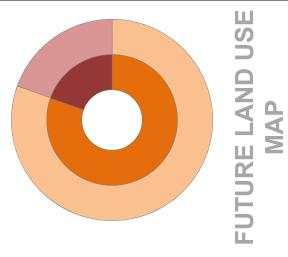
TOTAL 16,971.99



OPEN SPACE 6,098.36

TOTAL 30,611.56

	CHANGE			
	ACRES	%		
RESIDENTIAL		0.13%		
NON-RESIDENTIAL	(16.36)	-0.07%		



### **ESTIMATED COST/REVENUES**

BENCHMARKS	С	<i>[A]</i> urrent Zoning	F	[B] Current Zoning Potential @ BO	Pr	[C] oposed Zoning @ BO	Pro	[B] - [C] Difference of oposed vs. Current
Residential Value	\$	402,557.62		39,692,435.04	\$	73,672,929.38	\$	33,980,494.35
Non-Residential Value	\$	117,478.46	\$	9,527,246.00	\$	-	\$	(9,527,246.00)
Residential Acreage		56.06		56.06	\$	71.42	\$	15.36
Non-Residential Acreage		16.36		16.36	\$	-	\$	(16.36)
ANNUAL REVENUES								
Residential Revenues	\$	1,489.46	\$	147,034.16	\$	272,684.08	\$	125,649.91
Non-Residential Revenues		434.67	\$	56.519.64	\$		\$	(56,519.64)
Direct Sales Tax Increase	\$ \$	-	\$	229,556.40	\$		\$	(229,556.40)
Indirect Sales Tax Increase	\$	-	\$	179,187.05	\$	309,948.52	\$	130,761.47
Total Revenues	\$	1,924.13	\$	612,297.26	\$	582,632.60	\$	(29,664.66)
ANNUAL EXPENDITURES								
Cost of Community Service for Residential	\$	-	\$	(345,644.92)	\$	(715,566.98)	\$	(369,922.06)
Cost of Community Service for Non-Residential	\$	-	\$	(78,815.93)	\$	- 1	\$	78,815.93
Total Estimated Expenditures	\$	-	\$	(424,460.84)	\$	(715,566.98)	\$	(291,106.14)
EST. ANN. COST/REVENUES	\$	1,924.13	\$	187,836.42	\$	(132,934.38)	\$	(320,770.80)
OTHER BENCHMARKS								
Additional Citizens Added to Population			_	438		758		320
Estimated Non-Resident Consumers in City				147		-		(147)

#### CITY OF ROCKWALL

### **ORDINANCE NO. 21-XX**

AN ORDINANCE OF THE CITY COUNCIL OF THE CITY OF ROCKWALL, TEXAS, AMENDING THE UNIFIED DEVELOPMENT CODE [ORDINANCE NO. 04-38] OF THE CITY OF ROCKWALL, AS HERETOFORE AMENDED, SO AS TO CHANGE THE ZONING FROM A NEIGHBORHOOD SERVICES (NS) DISTRICT AND A SINGLE-FAMILY 16 (SF-16) DISTRICT TO PLANNED DEVELOPMENT DISTRICT XX (PD-XX) FOR SINGLE-FAMILY 10 (SF-10) DISTRICT LAND USES ON THE SUBJECT PROPERTY, BEING A 121.16-ACRE TRACT OF LAND IDENTIFIED AS TRACT 2 OF THE J. M. GASS SURVEY, ABSTRACT NO. 88, CITY OF ROCKWALL, ROCKWALL COUNTY, TEXAS AND MORE FULLY DESCRIBED HEREIN BY EXHIBIT 'A' AND DEPICTED HEREIN BY EXHIBIT 'B'; PROVIDING FOR SPECIAL CONDITIONS; PROVIDING FOR A PENALTY OF FINE NOT TO EXCEED THE SUM OF TWO THOUSAND DOLLARS EACH OFFENSE; (\$2,000.00) FOR **PROVIDING** SEVERABILITY CLAUSE; PROVIDING FOR A REPEALER CLAUSE; PROVIDING FOR AN EFFECTIVE DATE.

WHEREAS, the City has received a request by Ryan Joyce of Ryan Michael Joyce Properties, LLC on behalf of Jen-Liang Wu of Unison Investment, LP for the approval of a zoning change from a Neighborhood Services (NS) District and a Single-Family 16 (SF-16) District to a Planned Development District for Single-Family 10 (SF-10) District land uses, on a 121.16-acre tract of land identified as Tract 2 of the J. M. Gass Survey, Abstract No. 88, City of Rockwall, Rockwall County, Texas and more fully described in *Exhibit 'A'* and depicted in *Exhibit 'B'* of this ordinance, which hereinafter shall be referred to as the *Subject Property* and incorporated by reference herein; and

**WHEREAS**, the Planning and Zoning Commission of the City of Rockwall and the governing body of the City of Rockwall in compliance with the laws of the State of Texas and the ordinances of the City of Rockwall have given the requisite notices by publication and otherwise, and have held public hearings and afforded a full and fair hearing to all property owners generally and to all persons interested in and situated in the affected area, and in the vicinity thereof, and the governing body in the exercise of its legislative discretion, has concluded that the Unified Development Code [*Ordinance No. 04-38*] should be amended as follows:

# NOW, THEREFORE, BE IT ORDAINED BY THE CITY COUNCIL OF THE CITY OF ROCKWALL, TEXAS:

**SECTION 1.** That the *Subject Property* shall be used only in the manner and for the purposes authorized by this Planned Development District Ordinance and the Unified Development Code [*Ordinance No. 04-38*] of the City of Rockwall as heretofore amended, as amended herein by granting this zoning change, and as maybe amended in the future;

**SECTION 2.** That development of the *Subject Property* shall generally be in accordance with the *Concept Plan*, depicted in *Exhibit 'C'* of this ordinance, attached hereto and incorporated herein by reference as *Exhibit 'C'*, which is deemed hereby to be a condition of approval of the amended zoning classification for the *Subject Property*;

**SECTION 3.** That development of the *Subject Property* shall generally be in accordance with

the *Density and Development Standards*, outlined in *Exhibit 'D'* of this ordinance, attached hereto and incorporated herein by reference as *Exhibit 'D'*, which is deemed hereby to be a condition of approval of the amended zoning classification for the *Subject Property*;

**SECTION 4.** That a *Master Parks and Open Space Plan* for the *Subject Property*, prepared in accordance with this ordinance and consistent with the *Planned Development Concept Plan* described in *Exhibit 'C'* of this ordinance, shall be considered for approval by the City Council following recommendation of the Parks and Recreation Board.

**SECTION 5.** That development of the *Subject Property* shall be in conformance with the schedule listed below (*except as set forth below with regard to simultaneous processing and approvals*).

- (a) The procedures set forth in the City's subdivision regulations on the date this ordinance is approved by the City, as amended by this ordinance [including Subsections 5(b) through 5(g) below], shall be the exclusive procedures applicable to the subdivision and platting of the Subject Property.
- (b) The following plans and plats shall be required in the order listed below (except as set forth below with regard to simultaneous processing and approvals). The City Council shall act on an application for a Master Parks and Open Space Plan in accordance with the time period specified in Section 212.009 of the Texas Local Government Code.
  - (1) Master Parks and Open Space Plan
  - (2) Master Plat
  - (3) Preliminary Plat
  - (4) PD Site Plan
  - (5) Final Plat
- (c) Master Parks and Open Space Plan. A Master Parks and Open Space Plan for the Subject Property, as depicted in Exhibit 'C' of this ordinance, prepared in accordance with this ordinance, shall be considered for approval by the City Council following recommendation of the Parks and Recreation Board.
- (d) Master Plat. A Master Plat for the Subject Property, as depicted in Exhibit 'C' of this ordinance, shall be submitted and shall identify the proposed timing of each phase of the proposed development. A Master Plat application may be processed by the City concurrently with a Master Parks and Open Space Plan application for the development.
- (e) Preliminary Plat. A Preliminary Plat for each phase of the Subject Property, as depicted in Exhibit 'C' of this ordinance, shall be submitted in accordance with the phasing plan established by the Master Plat and shall include a Treescape Plan for the phase being Preliminary Platted. A Preliminary Plat application may be processed by the City concurrently with a Master Plat and a Master Parks and Open Space Plan application for the development.
- (f) PD Site Plan. A PD Site Plan for each phase of the development of the Subject Property, as depicted in Exhibit 'C' of this ordinance, shall be submitted and shall identify all site/landscape/hardscape plan(s) for all open space, neighborhood parks, trail systems, street buffers and entry features. A PD Site Plan application may be processed by the City concurrently with a Final Plat application for the development.

(g) Final Plat. Prior to the issuance of any building permits, a Final Plat, conforming to the Preliminary Plat, shall be submitted for approval.

**SECTION 6.** That any person, firm, or corporation violating any of the provisions of this ordinance shall be deemed guilty of a misdemeanor and upon conviction shall be punished by a penalty of fine not to exceed the sum of *Two Thousand Dollars* (\$2,000.00) for each offense and each and every day such offense shall continue shall be deemed to constitute a separate offense;

**SECTION 7.** That if any section, paragraph, or provision of this ordinance or the application of that section, paragraph, or provision to any person, firm, corporation or situation is for any reason judged invalid, the adjudication shall not affect any other section, paragraph, or provision of this ordinance or the application of any other section, paragraph or provision to any other person, firm, corporation or situation, nor shall adjudication affect any other section, paragraph, or provision of the Unified Development Code, and the City Council declares that it would have adopted the valid portions and applications of the ordinance without the invalid parts and to this end the provisions for this ordinance are declared to be severable:

**SECTION 8.** The standards in this ordinance shall control in the event of a conflict between this ordinance and any provision of the Unified Development Code or any provision of the City Code, ordinance, resolution, rule, regulation, or procedure that provides a specific standard that is different from and inconsistent with this ordinance. References to zoning district regulations or other standards in the Unified Development Code (including references to the *Unified Development Code*), and references to overlay districts, in this ordinance or any of the Exhibits hereto are those in effect on the date this ordinance was passed and approved by the City Council of the City of Rockwall, Texas;

**SECTION 9.** That this ordinance shall take effect immediately from and after its passage;

PASSED AND APPROVED BY THE CITY COUNCIL OF THE CITY OF ROCKWALL, TEXAS, THIS THE 1<sup>ST</sup> DAY OF FEBRUARY, 2021.

ATTEST:	Jim Pruitt, Mayor
Kristy Cole, City Secretary	
APPROVED AS TO FORM:	
Frank J. Garza, City Attorney	
1 <sup>st</sup> Reading: <u>January 19, 2021</u>	

2<sup>nd</sup> Reading: February 1, 2021

All that certain lot, tract or parcel of land situated in the *J.M. GLASS SURVEY, ABSTRACT NO.* 88, Rockwall County, Texas, and being all of that tract of land as described in a Warranty Deed from Charles I. Cheshire to Marvin Menaker, *Trustee*, dated April 23, 1980, and being recorded in *Volume 154, Page 625* of the *Deed Records* of Rockwell County, Texas, and being more particularly described as follows:

**BEGINNING** at a ½-inch iron rod found for corner at the east cut back corner at the intersection of the east right-of-way line of FM-1141 (80' ROW) with the South right-of-way line of FM-552 (80' ROW);

**THENCE** along the south right-of-way line of said FM-552 the following:

S. 89 DEG. 44 MIN. 00 SEC. E. (Controlling Bearing) a distance of 1681.27-feet to a ½-inch iron rod found for corner;

N. 88 DEG. 45 MIN. 05 SEC. E. a distance of 700.30-feet to a tack found in wood monument for corner;

N. 54 DEG. 06 MIN. 00 SEC. E. a distance of 77.79-feet to a ½-inch iron rod found for corner;


**THENCE** S. 87 DEG. 51 MIN. 31 SEC. E. leaving the South line of said FM-552, a distance of 156.34-feet to a ½-inch iron rod set for corner at the base of a fence corner post for corner at the northeast corner of said *Meneker Tract*;

**THENCE** S. 00 DEG. 06 MIN. 49 SEC. E. along the east line of said *Meneker Tract* a distance of 2,041.03-feet to a 3/8-inch iron rod found for corner in the center of North Country Lane;

**THENCE** N. 89 DEG. 56 MIN. 19 SEC. W. along and near said center of North Country Lane a distance of 2,645.47-feet to a ½-inch iron rod found for corner at the southwest corner of said *Meneker Tract* at the intersection of the center of said road with the east right-of-way line of said FM-1141;

**THENCE** N. 00 DEG. 01 MIN.46 SEC. W. with the east right-of-way line of said FM-1141 a distance of 1,941.18-feet to a ½-inch iron rod found for corner;

**THENCE** N.45 DEG. 02 MIN. 47 SEC. E. along the east right-of-way line of said highway a distance of 70.50-feet to the *POINT OF BEGINNING* and containing 121.16-acres or 5,277,595 SF of land.





### Density and Development Standards.

- (1) <u>Permitted Uses</u>. Unless specifically provided by this Planned Development District ordinance, only those uses permitted within the Single Family 10 (SF-10) District, as stipulated by the *Permissible Use Charts* contained in Article 04, *Permissible Uses*, of the Unified Development Code (UDC), are allowed on the *Subject Property*.
- (2) <u>Lot Composition and Layout</u>. The lot layout and composition shall generally conform to the Concept Plan depicted in Exhibit 'C' and stated in Table 1, which is as follows:

Table 1: Lot Composition

	Lot Type	Minimum Lot Size (	FT) Minimum Lot Size (SF)	Dwelling Units (#)	Dwelling Units (%)	
	Α	60' x 120'	7,000 SF	134	51.54%	
	В	70' x 120'	8,400 SF	68	26.15%	
	С	72' x 120'	8,600 SF	58	22.31%	
_			Maximum Permitted Units:	260	100.00%	

Density and Dimensional Requirements. Unless specifically provided by this Planned Development District ordinance, the development standards stipulated by the Single Family 10 (SF-10) District, as specified by Article 05, District Development Standards, of the Unified Development Code (UDC) are applicable to all development on the Subject Property. The maximum permissible density for the Subject Property shall not exceed 2.15 dwelling units per gross acre of land; however, in no case should the proposed development exceed 260 units. All lots shall conform to the standards depicted in Table 2, which are as follows:

Table 2: Lot Dimensional Requirements

Lot Type (see Concept Pla	n) ► A	В	С
Minimum Lot Width (1)	60'	70'	72'
Minimum Lot Depth	120'	120'	120'
Minimum Lot Area	7,000 SF	8,400 SF	8,600 SF
Minimum Front Yard Setback (2), (5) & (6)	20'	20'	20'
Minimum Side Yard Setback	5'	6'	6'
Minimum Side Yard Setback (Adjacent to a Street) (2)	& <b>(5)</b> 20'	20'	20'
Minimum Length of Driveway Pavement	20'	20'	20'
Maximum Height <sup>(3)</sup>	36'	36'	36'
Minimum Rear Yard Setback (4)	10'	10'	10'
Minimum Area/Dwelling Unit (SF) [Air-Conditioned Sp	ace] 2,200 SF	2,200 SF	2,200 SF
Maximum Lot Coverage	65%	65%	65%

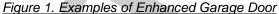
### General Notes:

- 1: Lots fronting onto curvilinear streets, cul-de-sacs and eyebrows may have the front lot width reduced by 20% as measured at the front property line provided that the lot width will be met at the *Front Yard Building Setback*. Additionally, the lot depth on lots fronting onto curvilinear streets, cul-de-sacs and eyebrows may be reduced by up to ten (10) percent, but shall meet the minimum lot size for each lot type referenced in *Table 1*.
- 2: The location of the Front Yard Building Setback as measured from the front property line.
- 3: The *Maximum Height* shall be measured to the eave or top plate (*whichever is greater*) of the single-family home.
- 4: The location of the Rear Yard Building Setback as measured from the rear property line.
- 5: Sunrooms, porches, stoops, bay windows, balconies, masonry clad chimneys, eaves and similar architectural features may encroach beyond the Front Yard Building Setback by up to ten (10) feet for any property; however, the encroachment shall not exceed five (5) feet on Side Yard Setbacks. A sunroom is an enclosed room no more than 15-feet in width that has glass on at least 50% of each of

- the encroaching faces.
- 6: Flat front entry garage configurations are permitted on up to 35% (i.e. a maximum of 91 lots) of the total number of lots provided that: [1] no more than 45% (i.e. a maximum of 60 lots) of the lots for Lot Type 'A' have a flat front entry garage, [2] no more than 25% (i.e. a maximum of 31 lots) of the combined total of the Lot Type 'B' and Lot Type 'C' may have a flat front entry garage, and [3] the front yard building setback for all lots with a flat front entry garage is increased to a minimum of 25-feet.
- (4) Building Standards. All development shall adhere to the following building standards:
  - (a) <u>Masonry Requirement</u>. The minimum masonry requirement for the total exterior façade area of all buildings shall be 90% (excluding dormers and walls over roof areas); however, no individual façade shall be less than 85% masonry. For the purposes of this ordinance, the masonry requirement shall be limited to full width brick, natural stone, and cast stone. Cementitious fiberboard horizontal lap-siding (e.g. HardiBoard or Hardy Plank) and stucco (i.e. three [3] part stucco or a comparable -- to be determined by staff) may be used for up to 50% of the masonry requirement; however, stucco (i.e. three [3] part stucco or a comparable -- to be determined by staff) shall be permitted through a Specific Use Permit (SUP) only. Excluding dormers and walls over roof areas, siding products (e.g. HardiBoard or Hardy Plank) shall not be visible on homes abutting any major thoroughfare (i.e. FM-552 and FM-1141 as shown on Exhibit 'C' of this ordinance).
  - (b) <u>Roof Pitch</u>. A minimum of an 8:12 roof pitch is required on all structures with the exception of dormers, sunrooms and porches, which shall have a minimum of a 4:12 roof pitch.
  - (c) <u>Garage Orientation and Garage Doors</u>. This development shall adhere to the following garage design and orientation requirements:
    - (1) <u>Type 'A' Lots</u>. Garages shall be oriented in a *traditional swing* (or *j-swing*) -- where the two (2) car garage is situated facing the side property line and the driveway swings into the garage in a 'J' configuration -- or in a flat front entry configuration (i.e. even with the front façade of the primary structure). On traditional swing (or *j-swing*) garage configurations, a second single garage door facing the street is permitted if it is located behind the width of the double garage door. Garages configured in a flat front entry configuration shall be allowed on a maximum of 45% of the lots (i.e. a maximum of 60 lots) provided that the front yard building setback is increased to 25-feet. All garage configurations not conforming to this section shall meet the requirements of Article 09, Parking and Loading, of the Unified Development Code (UDC).
    - (2) Type 'B' and 'C' Lots. Garages shall be oriented in a traditional swing (or j-swing) -- where the two (2) car garage is situated facing the side property line and the driveway swings into the garage in a 'J' configuration -- or in a flat front entry configuration (i.e. even with the front façade of the primary structure). On traditional swing (or j-swing) garage configurations, a second single garage door facing the street is permitted if it is located behind the width of the double garage door. Garages configured in a flat front entry configuration shall be allowed on a maximum of 25% of the lots (i.e. a maximum of 31 lots of the combined total of the Lot Type 'B' and Lot Type 'C' Lots) provided that the front yard building setback is increased to 25-feet. All garage configurations not

conforming to this section shall meet the requirements of Article 09, *Parking and Loading*, of the Unified Development Code (UDC).

All garage doors shall be required to have decorative wood doors or wood overlays on insulated metal doors. The design between the garage door and home shall use the same or complementary colors and materials. All garages shall include carriage style hardware. An example of carriage style hardware is depicted in *Figure 1*.





Carriage Hardware

(5) <u>Anti-Monotony Restrictions</u>. The development shall adhere to the Anti-Monotony Matrix depicted in Table 3 below (for spacing requirements see Figures 3 & 4 below).

Table 3: A	nti-Monoton	v Matrix
------------	-------------	----------

Lot Type	Minimum Lot Size	Elevation Features
Α	60' x 120'	(1), (2), (3), (4)
В	70' x 120'	(1), (2), (3), (4)
C	72' x 120'	(1), (2), (3), (4)

- (a) Identical brick blends or paint colors may not occur on adjacent (*side-by-side*) properties along any block face without at least five (5) intervening homes of differing materials on the same side of the street beginning with the adjacent property and six (6) intervening homes of differing materials on the opposite side of the street.
- (b) Front building elevations shall not repeat along any block face without at least five (5) intervening homes of differing appearance on the same side of the street and six (6) intervening homes of differing appearance on the opposite side of the street. The rear elevation of homes backing to open spaces, FM-552, FM-1141, or North Country Lane shall not repeat without at least five (5) intervening homes of differing appearance. Homes are considered to have a differing appearance if any of the following two (2) items deviate:

- (1) Number of Stories
- (2) Permitted Encroachment Type and Layout
- (3) Roof Type and Layout
- (4) Articulation of the Front Façade
- (c) Permitted encroachment (*i.e.* porches and sunroom) elevations shall not repeat or be the same along any block face without at least five (5) intervening homes of sufficient dissimilarity on the same side of the street beginning with the home adjacent to the subject property and six (6) intervening homes beginning with the home on the opposite side of the street.
- (d) Each phase of the subdivision will allow for a maximum of four (4) compatible roof colors, and all roof shingles shall be an architectural or dimensional shingle (3-Tab Roofing Shingles are prohibited).

Figure 3: Properties line up on the opposite side of the street. Where RED is the subject property.



Figure 4: Properties do not line up on opposite side of the street. Where RED is the subject property.



- (6) <u>Fencing Standards</u>. All individual residential fencing and walls shall be architecturally compatible with the design, materials and colors of the primary structure on the same lot, and meet the following standards:
  - (a) Front Yard Fences. Front yard fences shall be prohibited.

- (b) <u>Wood Fences</u>. All solid fencing shall be constructed utilizing standard cedar fencing materials (*spruce fencing is prohibited*) that are a minimum of ½-inch or greater in thickness. Fences shall be *board-on-board* panel fence that is constructed a minimum of six (6) feet in height and a maximum of eight (8) feet in height. Posts, fasteners, and bolts shall be formed from hot dipped galvanized or stainless steel. All cedar pickets shall be placed on the public side (*i.e. facing streets, alleys, open space, parks, and/or neighboring properties*). All posts and/or framing shall be placed on the private side (*i.e. facing towards the home*) of the fence. All wood fences shall be smooth finished, free of burs and splinters, and be stained and sealed on both sides of the fence. Painting a fence with oil or latex based paint shall be prohibited.
- (c) <u>Wrought Iron/Tubular Steel</u>. Lots located along the perimeter of roadways (*i.e. FM-552, FM-1141 and North Country Lane*), abutting open spaces, greenbelts and parks shall be required to install a wrought iron or tubular steel fence. Wrought iron/tubular steel fences can be a maximum of six (6) feet in height.
- (d) <u>Corner Lots</u>. Corner lots fences (i.e. adjacent to the street) shall provide masonry columns at 45-feet off center spacing that begins at the rear of the property line. A maximum of six (6) foot solid board-on-board panel fence constructed utilizing cedar fencing shall be allowed between the masonry columns along the side and/or rear lot adjacent to a street. In addition, the fencing shall be setback from the side property line adjacent to a street a minimum of five (5) feet. The property owner shall be required to maintain both sides of the fence.
- (e) <u>Solid Fences (including Wood Fences)</u>. All solid fences shall incorporate a decorative top rail or cap detailing into the design of the fence.

### (7) Landscape and Hardscape Standards.

- (a) <u>Landscape</u>. Landscaping shall be reviewed and approved with the *PD Site Plan*. All *Canopy/Shade Trees* planted within this development shall be a minimum of four (4) caliper inches in size and all *Accent/Ornamental/Under-Story Trees* shall be a minimum of four (4) feet in total height.
- (b) <u>Landscape Buffers</u>. All landscape buffers and plantings located within the buffers shall be maintained by the Homeowner's Association (HOA).
  - (1) <u>Landscape Buffer and Sidewalks (FM-552)</u>. A minimum of a 30-foot landscape buffer shall be provided along FM-552 (*outside of and beyond any required right-of-way dedication*), that shall incorporate ground cover, a *built-up* berm and shrubbery along the entire length of the frontage. Berms and/or shrubbery shall have a minimum height of 30-inches and a maximum height of 48-inches. In addition, three (3) canopy trees and four (4) accent trees shall be planted per 100-feet of linear frontage. A meandering five (5) foot sidewalk shall be constructed within the 30-foot landscape buffer. In addition, additional three (3) tiered landscaping (*i.e. small to mid-sized shrubs, large shrubs or accent trees, and canopy trees*) shall be required adjacent to the cul-de-sacs along FM-552 as depicted in *Exhibit 'C'* of this ordinance.

- (2) <u>Landscape Buffer and Sidewalks (FM-1141)</u>. A minimum of a 30-foot landscape buffer shall be provided along FM-1141 (*outside of and beyond any required right-of-way dedication*), and shall incorporate ground cover, a *built-up* berm and shrubbery along the entire length of the frontage. Berms and/or shrubbery shall have a minimum height of 30-inches and a maximum height of 48-inches. In addition, three (3) canopy trees and four (4) accent trees shall be planted per 100-feet of linear frontage. A meandering five (5) foot sidewalk shall be constructed within the 30-foot landscape buffer.
- (3) <u>Landscape Buffers (North Country Lane)</u>. A minimum of a 10-foot landscape buffer shall be provided along North Country Lane (*outside of and beyond any required right-of-way dedication*). This landscape buffer shall incorporate a solid living screen utilizing evergreen trees -- either Eastern Red Cedar or Leland Cypress unless approved otherwise approved by the Director of Planning and Zoning --, a minimum of four (4) caliper inches in size, that will be planted on 15-foot centers along the entire frontage of North Country Lane. An alternative screening plan proposing the use of existing trees, for the area directly adjacent to North Country Lane, may be submitted by the developer with the PD Site Plan. This alternative plan can be approved by the Planning and Zoning Commission upon a finding that the proposed plan will provide adequate screening that is equal to or exceeds the standards stated in this section.
- (c) <u>Street Trees</u>. The Homeowner's Association (HOA) shall be responsible for the maintenance of all street trees and will be required to maintain a minimum of 14-feet vertical clearance height for any trees overhanging a public right-of-way. Street trees shall be planted a minimum of five (5) feet from public water, sanitary sewer and storm lines. All street trees shall be reviewed with the *PD Site Plan*.
- (d) <u>Irrigation Requirements</u>. Irrigation shall be installed for all required landscaping located within common areas, landscape buffers and/or open space. Irrigation installed in these areas shall be designed by a Texas licensed irrigator or landscape architect and shall be maintained by the Homeowner's Association (HOA).
- (e) <u>Hardscape</u>. Hardscape plans indicating the location of all sidewalks and trails shall be reviewed and approved with the *PD Site Plan*.
- (8) <u>Street</u>. All streets (excluding drives, fire lanes and private parking areas) shall be built according to City street standards.
- (9) <u>Lighting</u>. Light poles shall not exceed 20-feet in total height (i.e. base and lighting standard). All fixtures shall be directed downward and be positioned to contain all light within the development area.
- (10) <u>Sidewalks</u>. All sidewalks adjacent to a street shall be a maximum of two (2) feet inside the right-of-way line and be five (5) feet in overall width.

- (11) <u>Buried Utilities</u>. New distribution power-lines required to serve the <u>Subject Property</u> shall be placed underground, whether such lines are located internally or along the perimeter of the <u>Subject Property</u>, unless otherwise authorized by the City Council. Temporary power-lines constructed across undeveloped portions of the <u>Subject Property</u> to facilitate development phasing and looping may be allowed above ground, but shall not be considered existing lines at the time the area is developed, and if they are to become permanent facilities, such lines shall be placed underground pursuant to this paragraph. Franchise utilities shall be placed within a ten (10) foot public utility easement behind the sidewalk, between the home and the property line.
- (12) Open Space. The development shall consist of a minimum of 20% open space (or a minimum of 24.232-acres -- as calculated by the formula stipulated in the Comprehensive Plan), and generally conform to the Concept Plan contained in Exhibit 'C' of this ordinance. All open space areas (including landscape buffers) shall be maintained by the Homeowner's Association (HOA).
- (13) <u>Trails</u>. A concrete trail system shall be constructed in generally the same areas and of the same sizes as what is depicted in *Exhibit 'C'* of this ordinance.
- (14) Neighborhood Signage and Enhancements. Permanent subdivision identification signage shall be permitted at all major entry points for the proposed subdivision. Final design and location of any entry features shall be reviewed and approved with the PD Site Plan. The developer shall provide enhanced landscaping areas at all entry points to the Subject Property. The final design of these areas shall be provided on the PD Site Plan.
- (15) <u>Homeowner's Association (HOA)</u>. A Homeowner's Association shall be created to enforce the restrictions established in accordance with the requirements of *Section 38-15* of the *Subdivision Regulations* contained within the Municipal Code of Ordinances of the City of Rockwall. The HOA shall also maintain all private neighborhood parks, trails, open space and common areas (*including drainage facilities*), floodplain areas, irrigation, landscaping, screening fences and neighborhood signage associated with this development.
- (16) <u>Variances</u>. The variance procedures and standards for approval that are set forth in the Unified Development Code (UDC) shall apply to any application for variances to this ordinance.

# CITY OF ROCKWALL CITY COUNCIL MEMO

**AGENDA DATE:** 3/21/2005

**APPLICANT:** Kimley-Horn & Associates

**AGENDA ITEM: Z2005-007**; Nelson Lake - (Ag) to (SF-16) & (NS)

Hold a public hearing and consider a request from Jason Faigle of Kimley-Horn & Associates to rezone 104.8-acres from (Ag) Agricultural district to (SF-16) Single Family Residential district, and 16.4-acres from (Ag) Agricultural district to (NS) Neighborhood Service district. The subject property is located at the southeast corner of FM 1141 and FM 552, and currently described as Tract 2, Abstract 88, J.M. Gass Survey.

### **BACKGROUND INFORMATION:**

The applicant has submitted a zoning request to zone property, containing approximately 121.16 acres, from (Ag) Agricultural district to (SF-16) Single Family Residential and (NS) Neighborhood Service. The proposed SF-16 zoning will contain approximately 104.8 acres and the NS zoning will contain approximately 16.4 acres. The property is located at the southeast corner of the intersection of F.M. 1141 and F.M. 552. The vacant property located across FM 552 directly to the north of this site was recently annexed into the City and is zoned (Ag) Agricultural. Property to the south is also zoned (Ag) Agricultural and is currently used for agricultural purposes along with a few residential homes. The property to west (i.e. Dalton Ranch) has been zoned (PD-58) Planned Development and preliminary platted for single family residential development with a density of less than two units per acre, and also incorporates an elementary school site.

The zoning exhibit illustrates a plan for 111 total lots with 106 residential lots, 4 open space areas and 1 retail lot (Neighborhood Service area). As indicated on the exhibit, the SF-16 portion of the zoning proposal yields a density level of 1.01 units per acre. The Land Use Plan indicates this area to be Single Family Low Density Residential. Low density is defined within the Comprehensive Plan as less than two units per acre of land.

The Comprehensive Plan also states that all residential lots which are 16,000 square feet in area or less should be served by an alley. However, the applicant's request is for minimum 16,000-sf lots (concept plan indicates an average lot size of 19,509-sf), and the plan indicates no alleys. The development pattern for SF-16 and greater has been the elimination of the alley requirement.

The Comprehensive Plan states that in determining appropriate zoning, existing surrounding conditions such as lot size, house styles and existing development patterns should be considered. The Dalton Ranch development to the west of this property has

been preliminary platted and zoned for a minimum 10,000 square foot lot area with lots ranging from over 10,000 square foot up to 30,000 square foot in area. The applicant's proposal meets the recommendations of the Comprehensive Plan in terms of density, and is comparable land within the general area.

This proposal also indicates approximately 56 acres of open space which includes Nelson Lake as an amenity to the proposed development. The applicant has indicated the open space and lake area will be private and maintained by a Homeowner's Association. In conjunction with the open space, the applicant has proposed 16 acres of Neighborhood Service zoning which is the most restrictive retail-type district within the Unified Development Code. The Land Use Plan does indicate this intersection as commercial/retail land use. We have included a list of uses that are allowed within the Neighborhood Service District for review. The overall amount of open space being proposed, primarily required because of the lake and flood plain, and the proposed NS zoning will regulate the residential density to less than 2 units per acre. In conjunction with the zoning request, the applicant has also submitted a preliminary plat of the property. Issues dealing with landscape buffers along F.M. 552 and F.M. 1141 and entry features will be taken up with approval of the preliminary plat.

Notices were mailed to eight (8) property owners located in the City within 200-ft of the subject tract, and at this time, none had been returned.

### **RECOMMENDATIONS:**

Staff Recommends approval of the request.

On 3/8/05 the Planning and Zoning Commission recommended approval the zoning change to (SF-16) and (NS) by a vote of 5 to 0 (Jackson and Smith absent).

Tract 134-12, Abstract 207, E. Teal Survey (2.564-acres), located along the south side of Henry M. Chandler Drive and immediately east of the Chandler's Landing Marina.

The motion failed due to a lack of a second.

Burgamy made a motion to deny the request by Austin Lewis of Lewis Real Estate Investments to amend (PD-8) Planned Development district, specifically on a vacant, 6.889-acre tract comprised of Spyglass Hill #4 Addition (4.324-acres) and Tract 134-12, Abstract 207, E. Teal Survey (2.564-acres), located along the south side of Henry M. Chandler Drive and immediately east of the Chandler's Landing Marina.

Langdon seconded the motion. The motion was voted on and passed by a vote of 3 to 1 (Lucas against; Carroll abstaining; Jackson and Smith absent).

Carroll returned to the meeting.

### Z2005-007

Hold a public hearing and consider a request from Jason Faigle of Kimley-Horn & Associates to rezone 104.8-acres from (Ag) Agricultural district to (SF-16) Single Family Residential district, and 16.4-acres from (Ag) Agricultural district to (NS) Neighborhood Services district. The subject property is located at the southeast corner of FM 1141 and FM 552, and currently described as Tract 2, Abstract 88, J.M. Gass Survey.

Hampton outlined the request stating the applicant has submitted a zoning request to zone property, containing approximately 121.16 acres, from (Ag) Agricultural district to (SF-16) Single Family Residential and (NS) Neighborhood Service. The proposed SF-16 zoning will contain approximately 104.8 acres and the NS zoning will contain approximately 16.4 acres. The property is located at the southeast corner of the intersection of F.M. 1141 and F.M. 552. The vacant property located across FM 552 directly to the north of this site was recently annexed into the City and is zoned (Ag) Agricultural. Property to the south is also zoned (Ag) Agricultural and is currently used for agricultural purposes along with a few residential homes. The property to west (i.e. Dalton Ranch) has been zoned (PD-58) Planned Development and preliminary platted for single family residential development with a density of less than two units per acre, and also incorporates an elementary school site.

The zoning exhibit illustrates a plan for 111 total lots with 106 residential lots, 4 open space areas and 1 retail lot (Neighborhood Service area). As indicated on the exhibit, the SF-16 portion of the zoning proposal yields a density level of 1.01 units per acre. The Land Use Plan indicates this area to be Single Family Low Density Residential. Low density is defined within the Comprehensive Plan as less than 2 units per acre of land.

The Comprehensive Plan also states that all residential lots which are 16,000 square feet in area or less should be served by an alley. However, the applicant's request is for minimum 16,000-sf lots (concept plan indicates an average lot size of 19,509-sf), and the plan indicates no alleys. The development pattern for SF-16 and greater has been the elimination of the alley requirement.

The Comprehensive Plan states that in determining appropriate zoning, existing surrounding conditions such as lot size, house styles and existing development patterns should be considered. The Dalton Ranch development to the west of this property has been preliminary platted and zoned for a minimum 10,000 square foot lot area with lots ranging from over 10,000 square foot up to 30,000 square foot in area. The applicant's proposal meets the recommendations of the Comprehensive Plan in terms of density, and is comparable land within the general area.

This proposal also indicates approximately 56 acres of open space which includes Nelson Lake as an amenity to the proposed development. The applicant has indicated the open space and lake area will be private and maintained by a Homeowner's Association. In conjunction with the open space, the applicant has proposed 16 acres of Neighborhood Service zoning which is the most restrictive retail-type district within the Unified Development Code. The Land Use Plan does indicate this intersection as commercial/retail land use. We have included a list of uses that are allowed within the Neighborhood Service District for review. The overall amount of open space being proposed, primarily required because of the lake and flood plain, and the proposed NS zoning will regulate the residential density to less than 2 units per acre. In conjunction with the zoning request, the applicant has also submitted a preliminary plat of the property. Issues dealing with landscape buffers along F.M. 552 and F.M. 1141 and entry features will be taken up with approval of the preliminary plat.

Notices were mailed to eight (8) property owners located in the City within 200-ft of the subject tract, and at this time, none had been returned.

Herbst opened the public hearing.

Rob Whittle, applicant addressed requesting approval of the request and to answer questions.

Herbst closed the public hearing.

Carroll made a motion to approve the request from Jason Faigle of Kimley-Horn & Associates to rezone 104.8-acres from (Ag) Agricultural district to (SF-16) Single Family Residential district, and 16.4-acres from (Ag) Agricultural district to (NS) Neighborhood Services district. The subject property is located at the southeast corner of FM 1141 and FM 552, and currently described as Tract 2, Abstract 88, J.M. Gass Survey.

Langdon seconded the motion. The motion was voted on and passed by a vote of 5 to 0.

### P2005-011

Discuss and consider a request from Jason Faigle of Kimley-Horn & Associates for approval of a preliminary plat of Nelson Lake Addition, a 121.2-acre tract comprised of 106 single-family residential lots (104.8-acres) and one lot designated for "NS" Neighborhood Services uses (16.4-acres). The subject property is located at the southeast corner of FM 1141 and FM 552, and currently described as Tract 2, Abstract 88, J.M. Gass Survey.

Hampton outlined the request stating the preliminary plat for Nelson Lake lays out 106 single-family residential lots, four (4) open space and/or drainage easements, one (1) lot designated for a sewer lift station and one (1) lot designated for future non-residential development. The preliminary plat application is running concurrently with a zoning application to rezone the 121.2-acre subject tract from (Ag) Agricultural to (SF-16) Single-Family Residential (104.8-acres) and (NS) Neighborhood Services (16.4-acres).

### Right-of-way and Access

The site is bordered by FM 552 to the north, FM 1141 to the west, N. Country Lane to the south and the City limits to the east. Access for the residential portion of the development is proposed via "Street A" from FM 1141 and via "Street G" from FM 552. A Traffic Impact Analysis will be required as part of the engineering review. Each of these proposed street connections will require TXDOT approval, and there is some concern from Staff that TXDOT will require "Street A" to align with the proposed street (Limestone Way) in Dalton Ranch.

A 10-ft ROW dedication is provided along FM 1141 and a 20-ft ROW dedication along FM 552 for the future widening of those arterials. Left-turn lanes and/or deceleration lanes will be required as per Engineering standards and TXDOT requirements. Access to the proposed 16.4-acre (NS) site will be provided subject to TXDOT and City engineering standards, and will be reviewed at the time of final platting and/or site plan approval for that property. No access is proposed to N. Country Lane; however, the developer will be responsible for the dedication of 32.5-ft of Right-of-way and improvement of a minimum 24-ft street section of this road as it abuts the subject tract.

### Utilities and Engineering Issues

The subject tract currently is situated within Mt. Zion's water district, and it is believed there are not adequate fire flows or capacity to support the proposed development. However, the developer has agreed to participate in a facilities agreement with the City to acquire the right to serve this area, which will be finalized during engineering review/final platting. Development of this tract will require extensions of water and sewer lines to and along the subject tract, as well as installation of a lift station in the northeastern quadrant (i.e. Lot 57, Block C). The Preliminary Utility Layout outlines the proposal; however, the City Engineer has

**Bi Bi** 

Bill Bradshaw (Applicant)
Bradshaw stated that this would be their 5<sup>th</sup> consecutive year at this location.

There being no one further to address the Council, Mayor Jones closed the public hearing.

Councilmember Raulston made a motion to approve the request with Staff recommendations and Councilmember Cotti seconded the motion. The ordinance was read as follows:

AN ORDINANCE OF THE CITY OF ROCKWALL, TEXAS, AMENDING THE UNIFIED DEVELOPMENT CODE OF THE CITY OF ROCKWALL, TEXAS, AS PREVIOUSLY AMENDED, SO AS TO GRANT A SPECIFIC USE PERMIT TO ALLOW A TEMPORARY PORTABLE BEVERAGE SERVICE FACILITY ON A TRACT OF LAND KNOWN AS LOTS 4 AND 5, CANUP ADDITION, LOCATED AT 907 S. GOLIAD; PROVIDING FOR SPECIAL CONDITIONS; PROVIDING FOR A PENALTY OF FINE NOT TO EXCEED THE SUM OF TWO THOUSAND DOLLARS (\$2,000.00) FOR EACH OFFENSE; PROVIDING FOR A SEVERABILITY CLAUSE; PROVIDING FOR A REPEALER CLAUSE; PROVIDING FOR AN EFFECTIVE DATE.

The motion passed by a vote of 6 ayes and 1 absent [King].

f. Z2005-007 — Hold a public hearing and consider approval of an Ordinance a request from Jason Faigle of Kimley-Horn & Associates to rezone 104.8-acres from (Ag) Agricultural district to (SF-16) Single Family Residential district, and 16.4-acres from (Ag) Agricultural district to (NS) Neighborhood Services district. The subject property is located at the southeast corner of FM 1141 and FM 552, and currently described as Tract 2, Abstract 88, J.M. Gass Survey and take any action necessary. [1st Reading]

Michael Hampton discussed the background of the request and stated Rob Whittle was the landowner. Mayor Jones opened the public hearing and the following persons came forward to address the Council:

Jason Faigle (Applicant) and Rob Whittle
Whittle stated that this will be a custom home community and believes it
will be a catalyst for development of the north area.

There being no one further to address the Council, Mayor Jones closed the public hearing.

Councilmember Raulston made a motion to approve the request with Staff recommendations and Councilmember Cecil seconded the motion. The ordinance was read as follows:

AN ORDINANCE OF THE CITY COUNCIL OF THE CITY OF ROCKWALL, TEXAS, AMENDING THE UNIFIED DEVELOPMENT CODE OF THE CITY OF ROCKWALL AS PREVIOUSLY AMENDED SO AS TO APPROVE A CHANGE IN ZONING FROM (AG), AGRICULTURAL DISTRICT TO (SF-16) SINGLE FAMILY RESIDENTIAL DISTRICT AND (NS), NEIGHBORHOOD SERVICE DISTRICT, ON A TRACT OF LAND CONTAINING 121.2 ACRES AND KNOWN AS TRACT 2, ABSTRACT 88, J.M. GASS SURVEY, AND MORE SPECIFICALLY DESCRIBED HEREIN AS EXHIBIT "A"; PROVIDING FOR SPECIAL CONDITIONS; PROVIDING FOR A PENALTY OF FINE NOT TO EXCEED THE SUM OF TWO THOUSAND DOLLARS (\$2,000.00) FOR EACH OFFENSE; PROVIDING FOR A SEVERABILITY CLAUSE; PROVIDING FOR A REPEALER CLAUSE; PROVIDING FOR AN EFFECTIVE DATE.

The motion passed by a vote of 6 ayes and 1 absent [King].

#### **MINUTES** 45 ROCKWALL CITY COUNCIL 46 47 April 4, 2005 48 6:00 p.m. Regular Meeting 49 City Hall, 385 S. Goliad, Rockwall, Texas 75087 50 CALL TO ORDER 51 1. 52 53 Mayor Jones called the meeting to order at 5:00 p.m. Present were Mayor Ken Jones and 54 Councilmembers Bob Cotti, Stephen Straughan, Tim McCallum, Bill Cecil and John King. 55 Councilmember Terry Raulston was absent. Also present were City Manager Julie Couch and City Attorney Pete Eckert. Mayor Jones immediately adjourned the meeting into 56 57 **Executive Session.** 58 59 2. INVOCATION AND PLEDGE OF ALLEGIANCE - COUNCILMEMBER STEPHEN 60 STRAUGHAN 61 62 3. **PROCLAMATIONS** 63 64 Miss Teen Rockwall - Sabra Davis a. 65 4. 66 **OPEN FORUM** 67 Mayor Jones advised the audience that the floor was open to anyone who wished to 68 address the Council on any subject not on tonight's agenda. The following persons 69 70 came forward to address the Council: 71 72 Linda Jaresh - Spoke about the Ms. Teen Texas competition. 73 74 Sam Buffington - Requested that the Southside Coalition Association be 75 put on the next agenda to discuss the land at Davy Crockett & Ross. 76 77 There being no one further to address the Council, Mayor Jones closed the open forum. 78 79 5. **CONSENT AGENDA** 80 81 Consider approval of the Minutes from the March 7, 2005 City Council a. 82 meeting and take any action necessary. 83 b. Consider approval of the Minutes from the March 21, 2005 City Council 84 meeting and take any action necessary. 85 C. Consider approval of the Annual Contract for Street Maintenance Materials and take any action necessary. 86

d. Consider approval of an *Ordinance* for a request by Maureen Green (Z2005-009) for a change in zoning from (SF-7) Single-family Residential district to (PD-50) Planned Development No. 50 district on a 0.23-acre tract being part of Block 20, Amick Addition, situated at 603 North Goliad and take any action necessary. [2<sup>nd</sup> Reading]

87

88

89

90

91

- e. Consider approval of an *Ordinance* for a request from Bill and Glenda Bradshaw (Z2005-011) for a Specific Use Permit to allow for a portable beverage service facility within the (C) Commercial zoning district, on a 0.25-acre tract located at 907 S. Goliad and take any action necessary. [2<sup>nd</sup> Reading]
- Consider approval of an *Ordinance* a request from Jason Faigle of Kimley-Horn & Associates (Z2005-007) to rezone 104.8-acres from (Ag) Agricultural district to (SF-16) Single Family Residential district, and 16.4-acres from (Ag) Agricultural district to (NS) Neighborhood Services district. The subject property is located at the southeast corner of FM 1141 and FM 552, and currently described as Tract 2, Abstract 88, J.M. Gass Survey and take any action necessary. [2<sup>nd</sup> Reading]
- **g.** Consider approval of a Facilities Agreement with Jerry Kissick for Ranch Trail Drive and take any action necessary.
- h. Consider approval of a Facilities Agreement with Lake Pointe Church for use of Yellowjacket Park and take any action necessary.
- i. Consider approval of a Resolution designating the officers for the General Election to be held on May 7, 2005 and take any action necessary.

Councilmember John King requested that Consent Agenda Items 5(a) and (b) be pulled. Councilmember Cotti made a motion to approve the remaining Consent Agenda Items and Councilmember Straughan seconded the motion. The ordinances were read as follows:

### ORDINANCE NO. 05-08

AN ORDINANCE OF THE CITY COUNCIL OF THE CITY OF ROCKWALL, TEXAS, AMENDING THE UNIFIED DEVELOPMENT CODE OF THE CITY OF ROCKWALL, TEXAS AS HERETOFORE AMENDED, SO AS TO CHANGE THE ZONING FROM "SF-7" SINGLE FAMILY RESIDENTIAL TO "PD-50"; PLANNED DEVELOPMENT DISTRICT NO. 50 ON A 0.460-ACRE TRACT KNOWN AS PART OF A, B, & E, BLOCK 21, AMICK ADDITION; 603 N. GOLIAD STREET AND MORE SPECIFICALLY DESCRIBED IN EXHIBIT "A" ATTACHED HERETO; CORRECTING THE OFFICIAL ZONING MAP; PROVIDING FOR A PENALTY OF FINE NOT TO EXCEED THE SUM OF TWO THOUSAND DOLLARS (\$2,000) FOR EACH OFFENSE; PROVIDING A SEVERABILITY CLAUSE; PROVIDING FOR A REPEALER CLAUSE; AND PROVIDING FOR AN EFFECTIVE DATE.

### ORDINANCE NO. <u>05-15</u>

AN ORDINANCE OF THE CITY OF ROCKWALL, TEXAS, AMENDING THE UNIFIED DEVELOPMENT CODE OF THE CITY OF ROCKWALL, TEXAS, AS PREVIOUSLY AMENDED, SO AS TO GRANT A SPECIFIC USE PERMIT TO ALLOW A TEMPORARY PORTABLE BEVERAGE SERVICE FACILITY ON A TRACT OF LAND KNOWN AS LOTS 4 AND 5, CANUP ADDITION, LOCATED AT 907 S. GOLIAD; PROVIDING FOR SPECIAL CONDITIONS; PROVIDING FOR A PENALTY OF FINE NOT TO EXCEED THE SUM OF TWO THOUSAND DOLLARS (\$2,000.00) FOR EACH OFFENSE; PROVIDING FOR A SEVERABILITY CLAUSE; PROVIDING FOR A REPEALER CLAUSE; PROVIDING FOR AN EFFECTIVE DATE.



### **MEMORANDUM**

TO: Rick Crowley, City Manager

CC: Honorable Mayor and City Council

FROM: Ryan Miller, Director of Planning and Zoning

**DATE:** January 19, 2021

**SUBJECT:** Z2020-057; ZONING CHANGE (PD-41 & SF-10 TO PD-41)

Attachments

Case Memo

Development Application

**Location Map** 

**HOA Notification Map** 

Neighborhood Notification Email

**Property Owner Notification Map** 

Property Owner Notification List

**Public Notice** 

**Property Owner Notifications** 

Applicant's Letter

Zoning Exhibits

Current Planned Development District 41 (PD-41) Ordinances

Concept Plan for PD-41

**Draft Ordinance** 

### Summary/Background Information

Hold a public hearing to discuss and consider a request by Doug Galloway of Viaduct Development on behalf of GotRocks Properties, LLC for the approval of an**ordinance** for a *Zoning Change* superseding *Specific Use Permit No. 57 (S-57; Ordinance No. 08-39)* and changing the zoning from a Single-Family 10 (SF-10) District to Planned Development District 41 (PD-41) for General Retail (GR) District land uses on a 2.96-acre parcel of land identified as Lot 1, Block A North Lake Shore Daycare Addition, City of Rockwall, Rockwall County, Texas, zoned Planned Development District 41 (PD-41) for Single-Family 10 (SF-10) District land uses and Single-Family 10 (SF-10) District, addressed as 1940 N. Lakeshore Road, and take any action necessary (1st Reading).

#### Action Needed

The City Council is being asked to hold a public hearing and [1] approve, [2] approve with condition, or [3] deny the Zoning Change.



## PLANNING AND ZONING DEPARTMENT 385 S. GOLIAD STREET • ROCKWALL, TX 75087

PHONE: (972) 771-7745 • EMAIL: PLANNING@ROCKWALL.COM

TO: Mayor and City Council DATE: January 19, 2021

APPLICANT: Doug Galloway; Viaduct Development

CASE NUMBER: Z2020-057; Zoning Change (PD-41 & SF-10 to PD-41)

### **SUMMARY**

Hold a public hearing to discuss and consider a request by Doug Galloway of Viaduct Development on behalf of GotRocks Properties, LLC for the approval of a *Zoning Change* superseding *Specific Use Permit No. 57 (S-57; Ordinance No. 08-39*) and changing the zoning from a Single-Family 10 (SF-10) District to Planned Development District 41 (PD-41) for limited General Retail (GR) District land uses on a 2.96-acre parcel of land identified as Lot 1, Block A North Lake Shore Daycare Addition, City of Rockwall, Rockwall County, Texas, zoned Planned Development District 41 (PD-41) for Single-Family 10 (SF-10) District land uses and Single-Family 10 (SF-10) District, addressed as 1940 N. Lakeshore Road, and take any action necessary.

### **BACKGROUND**

The subject property was annex by the City Council on June 20, 1959 by *Ordinance No. 59-02*. At the time of annexation, the subject property was zoned Agricultural (AG) District. Based on the historic zoning maps from January 3, 1972, the subject property was zoned Single-Family 2 (SF-2) District and Multi-Family 1 (MF-1) District. This zoning map also showed the right-of-way for East Fork Road (*called out as N. Alamo Road at the time*) bisecting the subject property along the two (2) zoning designations (*see Figure 1 below*). On December 3, 1973, the City Council adopted *Ordinance No. 73-52*, which changed the southern portion of the subject property -- the portion zoned Multi-Family 1 (MF-1) District -- to Planned Development District 11 (PD-11) for single-family residential land uses. This portion of the subject property remained designated as Planned Development District 11 (PD-11) until April 4, 1994 when the City Council adopted *Ordinance No. 94-15* changing the zoning designation to Planned Development District 41 (PD-41) for Single-Family 10 (SF-10) District land uses (*see Figure 2 below*). The remainder of the subject property appears to have changed zoning from a Single-Family 2 (SF-2) District to a Single-Family 10 (SF-10) District prior to May 16, 1983 according to the historic zoning maps. The right-of-way for East Fork Road (*N. Alamo Road*) was depicted as bisecting the subject property up until the December 3, 2007 zoning map (*see Figure 3 below*) where it is shown in its present-day alignment.

FIGURE 1: JANUARY 3, 1972 ZONING MAP



FIGURE 2: APRIL 5, 2005 ZONING MAP

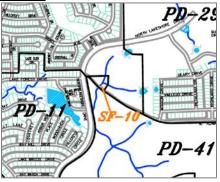


FIGURE 3: DECEMBER 3, 2007 ZONING MAP



**RED CIRCLE = SUBJECT PROPERTY** 

On July 21, 2008, the City Council approved *Ordinance No. 08-39* [Specific Use Permit No. S-57; Case No. Z2008-015], which allowed a *Daycare Facility (with seven* [7] or more children) in a Single-Family 10 (SF-10) District. Despite this approval, the project remained inactive until 2016 when the present-day applicant submitted a site plan for a daycare facility [Case No. SP2016-019]. This site plan was approved on October 11, 2016. A subsequent site plan amendment [Case No. SP2019-014]

was approved on May 9, 2017, and a final plat of the property [Case No. P2017-043] was approved on September 5, 2017. Following these approvals, a building permit [BLD2019-0378] was approved and a Certificate of Occupancy (CO) [CO2019-0118] was issued for the daycare facility on January 30, 2020.

### **PURPOSE**

On December 18, 2020, the applicant – *Doug Galloway of Viaduct Development* -- submitted an application requesting to change the zoning of the 2.96-acre subject property from Single-Family 10 (SF-10) District and Planned Development District 41 (PD-41) for Single-Family 10 (SF-10) District land uses to Planned Development District 41 (PD-41) for limited General Retail (GR) District land uses. In the applicant's letter, the applicant indicated the intent of the zoning change was to provide two (2) additional pad sites to allow the construction of two (2) office buildings.

### ADJACENT LAND USES AND ACCESS

The subject property is addressed as 1940 N. Lakeshore Road. The land uses adjacent to the subject property are as follows:

- North: Directly north of the subject property is a 5.006-acre tract of land (i.e. Tract 11-2 of the N. Butler Survey, Abstract No. 21), which is zoned Planned Development District 3 (PD-3) for Commercial (C) District land uses. Beyond this is N. Lakeshore Drive, which is identified as a M4D (i.e. major collector, four [4] lane, divided roadway) on the City's Master Thoroughfare Plan contained in the OURHometown Vision 2040 Comprehensive Plan. Beyond this is Phase 1 of the Crestview Subdivision, which consists of 38 single-family residential lots on 10.34-acres. This property is zoned Planned Development District 3 (PD-3) for single-family detached land uses.
- South: Directly south of the subject property is East Fork Road, which is identified as a M4U (i.e. major collector, four [4] lane, undivided roadway) on the City's Master Thoroughfare Plan contained in the OURHometown Vision 2040 Comprehensive Plan. Beyond this is Phase 3 of the Preserve Subdivision, which consists of 114 single-family residential lots on 60.21-acres. This property is zoned Planned Development District 41 (PD-41) for Single-Family 10 (SF-10) District land uses.
- East: Directly east of the subject property is a 9.623-acre tract of land (i.e. Tract 11-3 of the A, Hanna Survey, Abstract No. 98), which is zoned Planned Development District 3 (PD-3) for Commercial (C) District land uses. This property is currently being operated as an Urban Farm (i.e. Blasé Family Farm) under Specific Use Permit No. S-088 [Ordinance No. 11-44]. Beyond this is a single-family home on a 5.37-acre parcel of land (i.e. Lot 3, Block 1, Blasé Addition), which is zoned Single-Family 10 (SF-10) District.
- <u>West</u>: Directly west of the subject property is N. Lakeshore Drive, which is identified as a M4D (*i.e. major collector, four [4] lane, divided roadway*) on the City's Master Thoroughfare Plan contained in the OURHometown Vision 2040 Comprehensive Plan. Beyond this is Phase 3 of the Hillcrest Shores Subdivision, which consists of 110 single-family residential lots on 37.40-acres. This property is zoned Planned Development District 11 (PD-11) for Single-Family 10 (SF-10) District land uses.

### CHARACTERISTICS OF THE REQUEST

As stated above, the subject property is currently zoned both Single-Family 10 (SF-10) District and Planned Development District 41 (PD-41) for Single-Family 10 (SF-10) District land uses. The division of these two (2) zoning designations on the subject property is the general location of the old alignment of East Fork Road (*i.e. N. Alamo Road on older maps*). When the City changed the alignment of the roadway, the zoning designations were not changed, and eventually a ~10,000 SF daycare facility was constructed on the subject property under a Specific Use Permit (SUP) [Ordinance No. 08-39; S-57]. This land use -- a Daycare with Seven (7) or More Children -- was permitted under both zoning designations by Specific Use Permit (SUP) and did not require the property owner to rezone the property at that time.

When the applicant approached staff about constructing two (2) office buildings on the subject property, staff explained to the applicant that the property needed to be rezoned and that there were two (2) options for the request: [7] remove the portion of the property within Planned Development District 41 (PD-41) and seek a simple General Retail (GR) District zoning classification (this would represent the least restrictive path), or [2] incorporate the 1.46-acres of land zoned Single-Family 10 (SF-10) District

into Planned Development District 41 (PD-41) and reclassifying the 2.96-acre subject property to allow General Retail (GR) District land uses (*this would represent the most restrictive option*). With either option Planned Development District 41 (PD-41) would have to be amended and all property owners within the Planned Development District would need to be notified. Ultimately, the applicant chose the more restrictive option (*i.e. to increase the boundaries of the Planned Development District*), and limit the permitted land uses allowed on the subject property to [1] an *Office Building*, [2] a *Medical Office Building*, and [3] a *Daycare with Seven* (7) *or More Children*.

In addition, the subject property would be subject to the density and dimensional standards permitted for the General Retail (GR) District, and which are as follows:

Density and Dimensional Requirements	General Retail (GR) District
Minimum Lot Area	6,000 SF
Minimum Lot Width at Front Building Setback	60-Feet
Minimum Lot Depth	83-Feet (1)
Minimum Front Yard Setback	15-Feet
Minimum Side Yard Setback without a Fire Rated Wall	10-Feet
Minimum Side Yard Setback with a Fire Rated Wall	0-Feet
Minimum Rear Yard Setback without a Fire Rated Wall	10-Feet
Minimum Rear Yard Setback with a Fire Rated Wall	0-Feet
Maximum Building Size	25,000 SF
Minimum Distance Between Buildings without a Fire Rated Wall	15-Feet
Minimum Distance Between Buildings with a Fire Rated Wall	0-Feet
Maximum Lot Coverage	40%
Maximum Height	36-Feet

Notes: (1) see the Conformance to the City's Codes section below.

The concept plan submitted by the applicant shows that two (2) additional office buildings will be added to the subject property west of the daycare facility and adjacent to N. Lakeshore Drive. These buildings are depicted as a 3,444 SF building and a 2,545 SF building that will share a common wall and property line. The parking areas, landscaping, and detention area will remain unchanged.

### **INFRASTRUCTURE**

All public infrastructure required for the applicant's request as depicted on the submitted zoning exhibit was constructed with the adjacent daycare facility.

### CONFORMANCE TO THE CITY'S CODES

The proposed Planned Development District conforms to the majority of the City's code requirements; however, it should be noted that the development standards contained within the Planned Development District ordinance deviate from the requirements of the Unified Development Code (UDC) in the following ways:

(1) <u>Minimum Lot Depth</u>. According to the Subsection 07.03, *Non-Residential District Development Standards*, of Article 05, *District Development Standards*, of the Unified Development Code (UDC), the minimum lot depth for properties in a General Retail (GR) District is 100-feet. Currently, the lot -- identified as Lot 1 on the zoning exhibit -- is 83.17-feet in depth.

<u>Staff Response</u>. Staff has included a provision in the proposed draft ordinance that would allow a lot configuration with a minimum depth of 83-feet; however, the approval of this request is discretionary to the City Council pending a recommendation from the Planning and Zoning Commission.

### CONFORMANCE WITH OURHOMETOWN VISION 2040 COMPREHENSIVE PLAN

According to the *Land Use Plan* contained in the OURHometown Vision 2040 Comprehensive Plan, the subject property is located within the *North Lakeshore District* and is designated for *Commercial/Retail* land uses on the Future Land Use Plan. Based on the applicant's request, the *Commercial/Retail* designation is an appropriate designation for the subject property and

no changes to the Future Land Use Plan would be required (*i.e.* the applicant's request conforms to the Future Land Use Plan designation). In addition, according to the District Strategies for this district, "(t)he commercial in this district is intended to support the existing residential subdivisions and should be compatible in scale with the adjacent residential structures." In this case, the applicant's proposal of allowing General Retail (GR) District land uses is an appropriate transition from the property zoned Commercial (C) District directly north of the subject property to the residential areas south of the subject property; however, this request is a discretionary call for the City Council pending a recommendation from the Planning and Zoning Commission.

### **NOTIFICATIONS**

On December 19, 2020, staff mailed 756 notices to property owners and occupants within 500-feet of the subject property. Staff also sent a notice to the Shores on Lake Ray Hubbard, Lakeview Summit, Caruth Lakes, and the Hillcrest at the Shores Homeowner's Associations (HOA's), which are the only HOA's or Neighborhood Organizations within 1,500-feet of the subject property participating in the Neighborhood Notification Program. Additionally, staff posted a sign on the subject property, and advertised the public hearings in the Rockwall Herald Banner as required by the Unified Development Code (UDC). At the time this report was drafted, staff had received the following:

- (1) 16 property owner notifications, one (1) online *Zoning & Specific Use Permit Input Form*, and one (1) email from property owners within the notification area (*i.e. within the 500-foot buffer*) opposed to the applicant's request; however, staff should point out that several of these notices site an opposition a land use not being proposed with this case (*i.e. retail and multi-family*).
- (2) One (1) email from a property owner within the notification area (*i.e.* within the 500-foot buffer) stating no objection to the applicant's request.
- (3) Two (2) emails and one (1) online *Zoning & Specific Use Permit Input Form* from property owners outside of the notification area (*i.e.* outside of the 500-foot buffer) opposed to the applicant's request.

### **CONDITIONS OF APPROVAL**

If the City Council chooses to approve the applicant's request to rezone the subject property from Single-Family 10 (SF-10) District and Planned Development District 41 (PD-41) for Single-Family 10 (SF-10) District land uses to Planned Development District 41 (PD-41) for limited General Retail (GR) District, then staff would propose the following conditions of approval:

- (1) The applicant shall be responsible for maintaining compliance with the conditions contained in the Planned Development District ordinance;
- (2) Any construction resulting from the approval of this zoning change shall conform to the requirements set forth by the Unified Development Code (UDC), the International Building Code (IBC), the Rockwall Municipal Code of Ordinances, city adopted engineering and fire codes and with all other applicable regulatory requirements administered and/or enforced by the state and federal government.

### PLANNING AND ZONING COMMISSION

On January 12, 2021 the Planning and Zoning Commission approved the applicant's request to rezone the subject property from Single-Family 10 (SF-10) District and Planned Development District 41 (PD-41) for Single-Family 10 (SF-10) District land uses to Planned Development District 41 (PD-41) for limited General Retail (GR) District land uses by a vote of 6-1, with Commissioner Moeller dissenting.



### **DEVELOPMENT APPLICATION**

City of Rockwall Planning and Zoning Department 385 S. Goliad Street Rockwall, Texas 75087

PLANNING & ZONING CAS	E NO.
	NOT CONSIDERED ACCEPTED BY THE DIRECTOR AND CITY ENGINEER HAVE
DIRECTOR OF PLANNING:	
CITY ENGINEER:	

Please check the appropriate box below to indicate the type of development request [SELECT ONLY ONE BOX]:

Platting Application Fees:  [ ] Master Plat (\$100.00 + \$15.00 Acre) <sup>1</sup> [ ] Preliminary Plat (\$200.00 + \$15.00 Acre) <sup>1</sup> [ ] Final Plat (\$300.00 + \$20.00 Acre) <sup>1</sup> [ ] Replat (\$300.00 + \$20.00 Acre) <sup>1</sup> [ ] Amending or Minor Plat (\$150.00)  [ ] Plat Reinstatement Request (\$100.00)  Site Plan Application Fees:  [ ] Site Plan (\$250.00 + \$20.00 Acre) <sup>1</sup> [ ] Amended Site Plan/Elevations/Landscaping Plan (\$100.00)			Zoning Application Fees:  [X] Zoning Change (\$200.00 + \$15.00 Acre) <sup>1</sup> [ ] Specific Use Permit (\$200.00 + \$15.00 Acre) <sup>1</sup> [ ] PD Development Plans (\$200.00 + \$15.00 Acre) <sup>1</sup> Other Application Fees:  [ ] Tree Removal (\$75.00)  [ ] Variance Request (\$100.00)  Notes: <sup>1</sup> : In determining the fee, please use the exact acreage when multiplying by the per acre amount. For requests on less than one acre, round up to one (1) acre.					
PROPERTY INFO	RMATION [PLEASE P	RINT]			- TO TO TO TO THE TO TH			
Address	1940 N Lakeshore Di					nala		
Subdivision	North Lakeshore Da	aycare			Lot		Block	А
General Location	NW corner of East I	Fork and N L	akeshore					
ZONING, SITE PL	AN AND PLATTIN	G INFORM	//ATION [PLEAS	E PRINT]				
Current Zoning	GR/PD-41 & R-12			Current Use	Daycare & I	and		计数据
Proposed Zoning	GR/PD-41	\$82.53		Proposed Use	Daycare &	office		
Acreage	1,13	13	Lots [Current]	1	Lot	s [Proposed]	3	
	<b>PLATS:</b> By checking this b							l to its approval
	re to address any of staff's							_
OWNER/APPLICATION	ANT/AGENT INFO	KIVIATIO	V [PLEASE PRINT/C	HECK THE PRIMARY CO	Viaduct Deve		ARE REQUIRE	D]
Contact Person				Contact Person	Doug Gallo		l Ba	
Address		100 E		Address	2560 Technology Ste 100 Plano Tx 75074			
		ELE:						
City, State & Zip				City, State & Zip				
Phone				Phone	512-698-9494			
. E-Mail	143551			E-Mail	doug@viadu	ctdev.com		
	CATION [REQUIRED] ned authority, on this day per and certified the following		earedWillia	m Galloway	. [ <i>Owner</i> ] the u	ndersigned, who	o stated the	information on
over the cost of this app that the City of Rockwall permitted to reproduce a nformation."	n the owner for the purpose lication, has been paid to t (i.e. "City") is authorized ny copyrighted informatio	he City of Rock and permitted n submitted in	wall on this the 18 to provide informaconjunction with the	Sth day of December day of Dec	this application teproduction is as	20 <b>20</b> . By sig	gning this app ne City is also	lication, I agree authorized and
Given under my hand and	d seal of office on this the	114 day	of <u>Decen</u>	16er,20 20	ANY A	VA 7.	T M. SCHU ublic, State	18 .
	Owner's Signature	2				Comm. I	Expires 03-2	28-2023
Notary Public in a	nd for the State of Texas	Ma	of Mil	Muber	areas differen	manecion Exbite III Motal	ӯ 1D~12602 e	7315





# City of Rockwall

Planning & Zoning Department 385 S. Goliad Street Rockwall, Texas 75032 (P): (972) 771-7745 (W): www.rockwall.com The City of Rockwall GIS maps are continually under development and therefore subject to change without notice. While we endeavor to provide timely and accurate information, we make no guarantees. The City of Rockwall makes no warranty, express or implied, including warranties of merchantability and fitness for a particular purpose. Use of the information is the sole responsibility of the user.

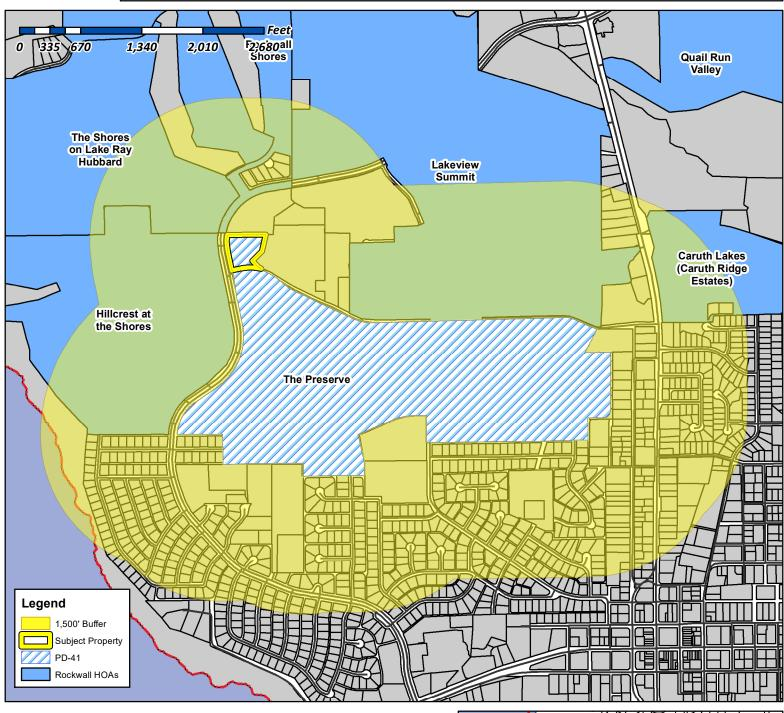




## City of Rockwall

Planning & Zoning Department 385 S. Goliad Street Rockwall, Texas 75087 (P): (972) 771-7745 (W): www.rockwall.com The City of Rockwall GIS maps are continually under development and therefore subject to change without notice. While we endeavor to provide timely and accurate information, we make no guarantees. The City of Rockwall makes no warranty, express or implied, including warranties of merchantability and fitness for a particular purpose. Use of the information is the sole responsibility of the user.





Case Number: Z2020-057

Case Name: Zoning Change from PD-41 & SF-10

to PD-41

Case Type: Zoning

Zoning: PD-41 & SF-10

Case Address: NEC of E. Fork Drive and N. Lakeshore

**Drive** 

Date Created: 12/19/2020

For Questions on this Case Call (972) 771-7745



### Miller, Ryan

From: Gamez, Angelica

Sent: Tuesday, December 22, 2020 12:13 PM Miller, Ryan; Gonzales, David; Lee, Henry Cc: Subject: Neighborhood Notification Program [Z2020-057]

Attachments: Public Notice (12.21.2020).pdf; HOA Map (12.19.2020).pdf

HOA/Neighborhood Association Representative:

Per your participation in the Neighborhood Notification Program, you are receiving this notice to inform your organization that a zoning case has been filed with the City of Rockwall that is located within 1,500-feet of the boundaries of your neighborhood. As the contact listed for your organization, you are encouraged to share this information with the residents of your subdivision. Please find the attached map detailing the property requesting to be rezoned in relation to your subdivision boundaries. Additionally, below is the summary of the zoning case that will be published in the Rockwall Herald Banner on December 25, 2020. The Planning and Zoning Commission will hold a public hearing on Tuesday, January 12, 2021 at 6:00 PM, and the City Council will hold a public hearing on Tuesday, January 19, 2021 at 6:00 PM. Both hearings will take place at 6:00 PM at City Hall, 385 S. Goliad, Rockwall, TX 75087.

All interested parties are encouraged to submit public comments via email to Planning@rockwall.com at least 30 minutes in advance of the meeting. Please include your name, address, and the case number your comments are referring to. These comments will be read into the record during each of the public hearings. Additional information on all current development cases can be found on the City's website:

https://sites.google.com/site/rockwallplanning/development/development-cases.

#### Z2020-057 Zoning Change from SF-10 to PD-41

Hold a public hearing to discuss and consider a request by Doug Galloway of Viaduct Development on behalf of GotRocks Properties, LLC for the approval of a Zoning Change superseding Specific Use Permit No. 57 (S-57; Ordinance No. 08-39) and changing the zoning from a Single-Family 10 (SF-10) District to Planned Development District 41 (PD-41) for General Retail (GR) District land uses on a 2.96-acre parcel of land identified as Lot 1, Block A North Lake Shore Daycare Addition, City of Rockwall, Rockwall County, Texas, zoned Planned Development District 41 (PD-41) for Park/Greenbelt land uses and Single-Family 10 (SF-10) District, addressed as 1940 N. Lakeshore Road, and take any action necessary.

Thank you,

### Angelica Gamez

Planning & Zoning Coordinator City of Rockwall 972.771.7745 Office 972.772.6438 Direct http://www.rockwall.com/planning/

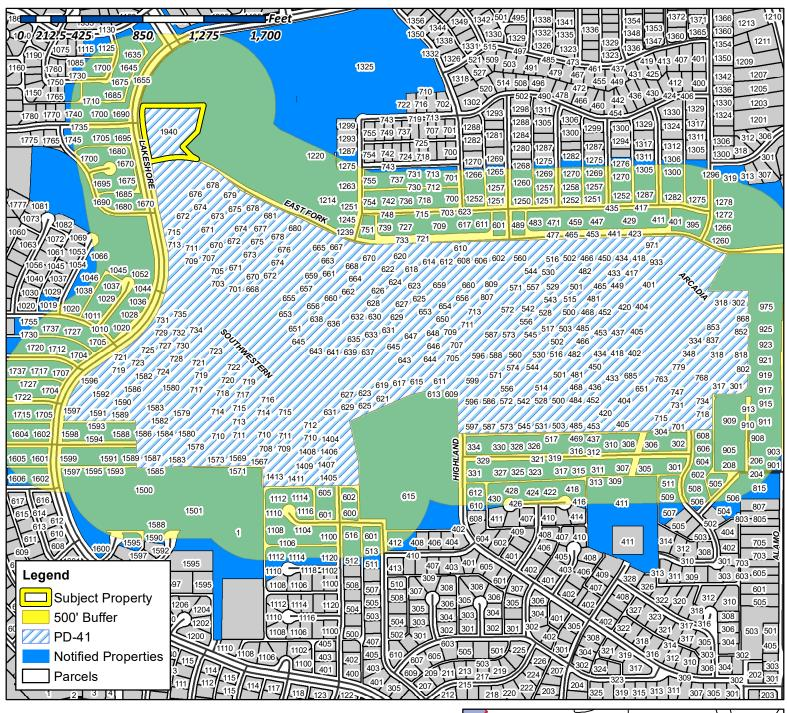
This email	was scanned	hy Ritdefender	



## City of Rockwall

Planning & Zoning Department 385 S. Goliad Street Rockwall, Texas 75087 (P): (972) 771-7745 (W): www.rockwall.com The City of Rockwall GIS maps are continually under development and therefore subject to change without notice. While we endeavor to provide timely and accurate information, we make no guarantees. The City of Rockwall makes no warranty, express or implied, including warranties of merchantability and fitness for a particular purpose. Use of the information is the sole responsibility of the user.





Case Number: Z2020-057

Case Name: Zoning Change from PD-41 & SF-10

to PD-41

Case Type: Zoning

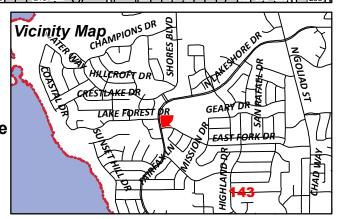
Zoning: PD-41 & SF-10

Case Address: NEC of E. Fork Drive and N. Lakeshore

**Drive** 

Date Created: 12/19/2020

For Questions on this Case Call (972) 771-7745





LOFLAND WILLIAM B 1 TOPSIDE LN ROCKWALL, TX 75087 DONAHOE JOHN M & KATHRINE E 1001 N GOLIAD ROCKWALL, TX 75087 SMITH DAVID W 1010 HILLCREST CIRCLE ROCKWALL, TX 75087

MATHIAS ERIC J & ROBIN A 1011 HILLCREST CIR ROCKWALL, TX 75087 BAUCHMAN NANCY 1019 WOODHAVEN CIR ROCKWALL, TX 75087 SNEAD GENE T ETUX 102 WAGON WHEEL LN WYLIE, TX 75098

HUDGINS JOHN E 1020 HILLCREST CIRCLE ROCKWALL, TX 75087

HAUER MELVIN C & VIRGINIA L 1020 WOODHAVEN CIRCLE ROCKWALL, TX 75087 FAGNER JOHN & EILEEN 1021 HILLCREST CIR ROCKWALL, TX 75087

HERNANDEZ JORGE A AND MILDRED AMARILIS
CHACON
1028 HILLCREST CIR
ROCKWALL, TX 75087

WILLIAMS CHARLES & KRISTEN 1029 HILLCREST CIR ROCKWALL, TX 75087 CORRIGAN DERRICK & STEFANIE 1030 WOODHAVEN CIRCLE ROCKWALL, TX 75087

OLEARY KENNETH F & TERRI A 1036 HILLCREST CIR ROCKWALL, TX 75087 HUMPHREY MICHAEL D & SAMANTHA 1037 HILLCREST CIR ROCKWALL, TX 75087 GOCHINAS GREGORY F & MARY D 1038 WOODHAVEN CIR ROCKWALL, TX 75087

PONCINIE ERIC AND TRACI 1044 HILLCREST CIR ROCKWALL, TX 75087 SIMPSON NEIL 1045 HILLCREST CIR ROCKWALL, TX 75087 WOOD KAREN 1046 WOODHAVEN CIRCLE ROCKWALL, TX 75087

LOFLAND WILLIAM B 105 E KAUFMAN ST ROCKWALL, TX 75087 KUPTZ PAUL 1052 HILLCREST CIR ROCKWALL, TX 75087 RAMIREZ RAYNALDO J 1054 WOODHAVEN CIR ROCKWALL, TX 75087

PYBURN WESTON & SUZANNE V 1066 WOODHAVEN CR ROCKWALL, TX 75087 CURANOVIC JOHN 109 ELM CREST DR ROCKWALL, TX 75087 YOUNG JOHN M & BARBARA Y 1100 ASPEN CT ROCKWALL, TX 75087

SMITH PEG PANNELL 1102 ASPEN CT ROCKWALL, TX 75087 WEBER VERNA M 1104 ASPEN CT ROCKWALL, TX 75087 CHU CHUNHSIN AND KOYI CHOU CHU 1105 SHORES BLVD ROCKWALL, TX 75087

MORRIS MORGAN L JR AND JANETT E 1106 ASPEN COURT ROCKWALL, TX 75087 HOUSER GERALD M & SHERYL 1108 ASPEN CT ROCKWALL, TX 75087 MILLICAN GARY & TINA 1110 ASPEN CT ROCKWALL, TX 75087 PHILLIPS HUBERT SYVELLE & LOVIE E REV LIV TR
LOVIE E PHILLIPS TRUSTEE
1110 VAIL CT
ROCKWALL, TX 75087

DICKERSON RONALD O & SHERILYN M 1112 ASPEN CT ROCKWALL, TX 75087 RAJICH MIKE AND GRETCHEN M 1112 VAIL CT ROCKWALL, TX 75087

CARD KIMBERLY & JONATHAN 1114 ASPEN CT ROCKWALL, TX 75087 MOORE GEORGE W II REVOCABLE TRUST AND JEANNE A RICHESON 1114 VAIL COURT ROCKWALL, TX 75087

SITES SANDRA 1115 SHORES BLVD ROCKWALL, TX 75087

CONFIDENTIAL 1116 ASPEN CT ROCKWALL, TX 75087

MOORE DAVID Y & BEVERLY J 1116 VAIL CT ROCKWALL, TX 75087 AUTREY MARILYN E 1118 VAIL COURT ROCKWALL, TX 75087

ALTAMAR LINA 1120 VAIL CT ROCKWALL, TX 75087

TEAT SHANNON NEAL 1125 SHORES BLVD ROCKWALL, TX 75087 JARED LANDON CAIN 2005 TRUST 1150 CRESTCOVE DR ROCKWALL, TX 75087

TROMBINI SOLANGE L & ENRICO 1155 SHORES BOULEVARD ROCKWALL, TX 75087 HPA JV TEXAS SUBSIDIARY 2019-1 ML LLC 120 S RIVERSIDE PLZ STE 2000 CHICAGO, IL 60606 HPA TEXAS SUB 2018-1 ML LLC 120 S RIVERSIDE SUITE 2000 CHICAGO, IL 60606

JEFFUS JUSTIN AND ERIN 1214 E FORK ROCKWALL, TX 75087 BLASE CHRISTOPHER & JILL 1220 E FORK ROCKWALL, TX 75087 BREC ENTERPRISES LLC 1220 E FORK DRIVE ROCKWALL, TX 75087

LU LISA YUMEI 1225 LADY DE VANCE LN LEWISVILLE, TX 75056 ANZAI BYRON H 1239 MISSION DRIVE ROCKWALL, TX 75087 HUX MARK 1245 MISSION DR ROCKWALL, TX 75087

PATMAN RALPH DON 1250 HIGHLAND DR ROCKWALL, TX 75087 BOVENKERK JAMES E JR 1251 ANTIOCH DR ROCKWALL, TX 75087 TALLEY BLANCA JESSENIA AND JACOB 1251 HIGHLAND DR ROCKWALL, TX 75087

CONFIDENTIAL 1251 MISSION DR ROCKWALL, TX 75087 VINSON DON & GABRIEL 1251 STANFORD DR ROCKWALL, TX 75087 ALFORD THOMAS & SUE 1252 ANTIOCH DR ROCKWALL, TX 75087

HENDERSON CARLOS G AND LAURA K 1252 PETALUMA DRIVE ROCKWALL, TX 75087 STANFORD DRIVE 1252 LAND TRUST
KATHRYN BALL TRUSTEE
1252 STANFORD DR
ROCKWALL, TX 75087

BRANKS JEREMY B & JENNIFER A 1256 HIGHLAND DR ROCKWALL, TX 75087 PATTERSON DITALLIANNA & OLUGBEMILEKE SHITTU 1257 ANTIOCH DRIVE ROCKWALL, TX 75087

WASLIEN A WAYNE & RHONDA D 1257 HIGHLAND DRIVE ROCKWALL, TX 75087 PEREZ HUMBERTO 1257 MISSION DRIVE ROCKWALL, TX 75087

PERKINS BLAKE JORDAN AND JAIME ADAIR 1257 STANFORD DR ROCKWALL, TX 75087 ADAMS CHRISTOPHER H & JODY E 1258 ANTIOCH DR ROCKWALL, TX 75087 SWIFT JEREMY DAVID 1258 PETALUMA DR ROCKWALL, TX 75087

MILLER SHIRLEY C 1258 STANFORD DRIVE ROCKWALL, TX 75087 PELLERIN DAVID P & JODY J 1260 CALISTOGA DRIVE ROCKWALL, TX 75087 WILSON NICKE & CONROY CHRISTOPHER 1260 HIGHLAND DR ROCKWALL, TX 75087

KIEU THERESA AND DAT TIEN DINH 1261 HIGHLAND DRIVE ROCKWALL, TX 75087

FLORES WILLIAM NELSON 1262 PETALUMA DRIVE ROCKWALL, TX 75087 LU LISA YUMEI 1263 ANTIOCH DR ROCKWALL, TX 75087

AMERICAN HOMES 4 RENT PROPERTIES EIGHT LLC 1263 MISSION DR ROCKWALL, TX 75087

KEES MATTHEW AND LYDIA 1263 STANFORD DRIVE ROCKWALL, TX 75087 HAZAIMEH MAHMOUD OMAR 1264 ANTIOCH DR ROCKWALL, TX 75087

COMRADD ROBERT AND DANA 1264 HIGHLAND DR ROCKWALL, TX 75087 ACUNA ANTONIO JR & CAROLYN 1264 STANFORD DR ROCKWALL, TX 75087

HUTCHINSON RANDI F 1265 HIGHLAND DR ROCKWALL, TX 75087

HARRIS CYNTHIA ANN 1266 CALISTOGA DR ROCKWALL, TX 75087 OLAN ROD A & AMY C 1266 PETALUMA DR ROCKWALL, TX 75087 AMERICAN RESIDENTIAL LEASING COMPANY LLC 1269 ANTIOCHDR ROCKWALL, TX 75087

MAHROUMI MOHAMMAD AND PARISA
SHAHBAZI
MANOCHEHR KIANPOUR
1269 MISSION DRIVE
ROCKWALL, TX 75087

AMH 2014-2 BORROWER LLC 1269 STANFORD DR ROCKWALL, TX 75087 TINKLE JEFFREY H & TAMMY L 1270 ANTIOCH DR ROCKWALL, TX 75087

POTTS JOSEPH & KELSEY 1270 STANFORD DRIVE ROCKWALL, TX 75087 RWC HILLCREST SHORES THREE HOMEOWNERS

ASSOC INC

C/O PRINCIPAL MANAGEMENT GROUP

12700 PARK CENTRAL DRIVE, SUITE 600

DALLAS, TX 75251

FORBIS WILLIAM RUSSELL III & LYNN 1272 CALISTOGA DR ROCKWALL, TX 75087

PHAM TONY T AND IRENE M YEO 1275 ANTIOCH DR ROCKWALL, TX 75087

JAMES DAVID AND SARAH A 1275 CALISTOGA DR ROCKWALL, TX 75087 WALSER JERRY B & DEBBIE K 1275 MISSION DR ROCKWALL, TX 75087

FRENCH RENEE J DEDMAN ALICIA R **REED BEVERLY** 1275 STANFORD DR 1276 ANTIOCH DR 1276 STANFORD DR ROCKWALL, TX 75087 ROCKWALL, TX 75087 ROCKWALL, TX 75087 TEMPLETON ROBERT WILLIAM AND MARILINE MARQUEZ IRMA AND SAMANTA SANTANU ANDEME NGUA **NIEVES MARQUEZ** 1278 CALISTOGADR 128 SALINAS DRIVE 1281 CALISTOGA DR ROCKWALL, TX 75087 ROCKWALL, TX 75087 ROCKWALL, TX 75087 HOODENPYLE PAMELA JEAN JOHNSON RONALD C & DIXIE S MCCOY ELI 1281 MISSION DRIVE 1282 SALINAS DR 12838 W HEMINGWAY DR ROCKWALL, TX 75087 ROCKWALL, TX 75087 SAN FERNANDO, CA 91340 **ELLIOTT JAMES J & NANCY J** WATSON STEPHEN BROOKS & HARRIET S PRENSA MANUEL ALEJANDRO 1284 CALISTOGA DRIVE 1287 CALISTOGA DR 1287 SALINAS DRIVE ROCKWALL, TX 75087 ROCKWALL, TX 75087 ROCKWALL, TX 75087 TEMPLETON ROBERT WILLIAM AND MARILINE HAYES SHANE AND SARAH HILL JAMES A & JANE M ANDEME NGUA 1290 CALISTOGA DR 1293 CALISTOGA DR 1288 SALINASDR ROCKWALL, TX 75087 ROCKWALL, TX 75087 ROCKWALL, TX 75087 CONFIDENTIAL HUNT ROBERT HAYES LAKISHA 1293 SALINAS DR 1294 SALINAS DRIVE 1296 CALISTOGA DR ROCKWALL, TX 75087 ROCKWALL, TX 75087 ROCKWALL, TX 75087 MORTADA FOUAD A TUCKER PAUL A & KIM M SIVERTSON JAMES CHARLES & CHARLOTTE KAY HIBA ABDALLAH 1300 SALINAS DR 1305 SALINAS DR 1299 SALINAS DR ROCKWALL, TX 75087 ROCKWALL, TX 75087 ROCKWALL, TX 75087 **ROCKWALL IS D** FREEDMAN GARY A & DEBRA L GREGORY GORDON L AND DEBRAH G 1325 PETALUMA DR 1404 WILLOW LN 1405 WILLOW LN ROCKWALL, TX 75087 ROCKWALL, TX 75087 ROCKWALL, TX 75087 MUNCY JILL S VANDERSLICE R D AND LYNN

ROHLF MICHAEL G AND BEVERLY J 1406 WILLOW LANE

SCHMITT JEFF AND TAMMI

1408 WILLOW LN

ROCKWALL, TX 75087

1409 WILLOW LN

ROCKWALL, TX 75087

DONOGHUE MICHAEL J AND DANA ROCKWALL, TX 75087

1407 WILLOW LN

ROCKWALL, TX 75087

SUMRALL CYNTHIA A AND **DONNA L PRUNTY** 1411 WILLOW LN ROCKWALL, TX 75087

1408 S LAKESHORE DR

ROCKWALL, TX 75087

KOVACS NICOLLE A	WALSER JERRY B & DEBBIE K	DOUBLE T VENTURES LLC
1413 WILLOW LANE	1450 ASHBOURNE DR	1500 S KREYMER LN
ROCKWALL, TX 75087	ROCKWALL, TX 75087	WYLIE, TX 75098
HALL RALPH H AND BRETT A HALL AND J BLAKEKEY HALL 1500 SUNSET HILLDR ROCKWALL, TX 75087	COBLE JOHN D DR & PATRICIA P 1501 SUNSET HILL DR ROCKWALL, TX 75087	MATHIAS ERIC J & ROBIN A 1514 MALLARD HVN SAN ANTONIO, TX 78260
REINHARDT DAVID WAYNE & ALYSON SUE	BAUER SCOTT J AND CARLA G	CHANEY CHARLES & PAMELA
1567 NORTH HILLS DRIVE	1569 NORTH HILLS DR	1571 NORTH HILLS DRIVE
ROCKWALL, TX 75087	ROCKWALL, TX 75087	ROCKWALL, TX 75087
OWEN DAVE M AND COLLEEN M	BACH DAVID M AND BETHANY N	MASLO PAUL B AND MIHUI LAURA KIM
1573 NORTH HILLS DR	1575 NORTH HILLS DR	1577 EDMONDSON TR
ROCKWALL, TX 75087	ROCKWALL, TX 75087	ROCKWALL, TX 75087
ALVARADO GARY AND MARIA	MACDONALD AMY A AND MICHAEL C	MCCLENDON PAULA S
1578 NORTH HILLS DR	1579 EDMONDSON TR	1579 N HILLS DRIVE
ROCKWALL, TX 75087	ROCKWALL, TX 75087	ROCKWALL, TX 75087
CRESPO WIMPER A AND WENDY	COOPER TRAVIS AND MICHELLE	PENNINGTON MICHAEL AND IVY R
1580 EDMONDSON TRAIL	1580 NORTH HILLS DR	1581 EDMONDSON TRAIL
ROCKWALL, TX 75087	ROCKWALL, TX 75087	ROCKWALL, TX 75087
STANLEY ROBERT WAYNE II AND CHERYL RAE	HURLEY CLINT & PAIGE NICOLE	BUCKNER GARY
1581 NORTH HILLS DR	1582 EDMONDSON TR	1582 NORTH HILLS DRIVE
ROCKWALL, TX 75087	ROCKWALL, TX 75087	ROCKWALL, TX 75087
WALDEN ALFRED F	ORTIZ MIGUEL & CIARA	MA KIM H
1583 EDMONDSON TRL	1583 N HILLS DR	1584 EDMONDSON TRAIL
ROCKWALL, TX 75087	ROCKWALL, TX 75087	ROCKWALL, TX 75087
WHITE TODD E AND PAIGE LEIGH	COSKUN HASAN & SIBEL COSKUN	ALDRICH KEVIN JAMES & DOTTIE R
1584 NORTH HILLS DR	1585 EDMONDSON TRL	1585 NORTH HILLS DRIVE
ROCKWALL, TX 75087	ROCKWALL, TX 75087	ROCKWALL, TX 75087
WILKOWSKI MATTHEW AND CATHERINE	STEWART CANDY MARIE & BENJAMIN EARL	OWEN ALLEN J & JESICA L
1586 EDMONDSON TR	1586 NORTH HILLS DRIVE	1587 EDMONDSON TRAIL
ROCKWALL, TX 75087	ROCKWALL, TX 75087	ROCKWALL, TX 75087

ORTIZ JESUS AND CINDY 1587 NORTH HILLS DR ROCKWALL, TX 75087	BEAUBIEN ALAN AND REVI MENASCHE 1588 NORTH HILLSDR ROCKWALL, TX 75087	BANAN SAEED & SANDRE 1588 SUNSET HILL DR ROCKWALL, TX 75087
MUKTAR JEMIL M	ANDERSON JAMES R & E GAY	MITCHELL HEIDI M AND AARON A
1589 EDMONDSON TR	1589 N HILLS DR	1590 EDMONDSON TR
ROCKWALL, TX 75087	ROCKWALL, TX 75087	ROCKWALL, TX 75087
KELLY JAMES D & SARA SOLIS	ANDERSON JASON & KELLY	CRUZ JUAN G AND MARIA D
1590 N HILLS DR	1590 SUNSET HILL DRIVE	1591 EDMONDSON TRACE
ROCKWALL, TX 75087	ROCKWALL, TX 75087	ROCKWALL, TX 75087
PARAMOUNT LAURELS LLC 1591 NORTH HILLS DR ROCKWALL, TX 75087	BALLI EMILY & DAVID 1592 EDMONDSON TRAIL ROCKWALL, TX 75087	FIDGER REVOCABLE LIVING TRUST BRIAN FIDGER - TRUSTEE 1592 NORTH HILLS ROCKWALL, TX 75087
MCCOY ELI	FRAGA JAVIER SANTOS	SANDERS JERRY W & MARINA
1593 EDMONDSON TRL	1593 NORTH HILLS DR	1594 N HILLS DR
ROCKWALL, TX 75087	ROCKWALL, TX 75087	ROCKWALL, TX 75087
GROOVER ANTHONY AND DONNA MARRIE	GONZALES JAMES E & DEENA L	SAMRA ISSAM F & REEM M ABOU-SAMRA
1595 EDMONDSON TR	1595 HAVEN HILL CT	1595 N HILLS DR
ROCKWALL, TX 75087	ROCKWALL, TX 75087	ROCKWALL, TX 75087
LAGRANGE DONALD AND AMY C	LUSTIK KENNETH & ROBERT HOPSON	JONES LALANII
1596 EDMONDSON TRAIL	1596 N HILLS DR	1597 EDMONDSON TRAIL
ROCKWALL, TX 75087	ROCKWALL, TX 75087	ROCKWALL, TX 75087
SHEEHAN JAMES C & JULIA 1597 N HILLS DR ROCKWALL, TX 75087	RUSSELL ALAN DUANE 1598 NORTH HILLS DR ROCKWALL, TX 75087	COWAN JOHN CAMERON AND KATHLEEN VANWAGNER 1599 NORTH HILLS DR ROCKWALL, TX 75087
CHESMAR HOMES LLC	JONES JOHNNY DEWAYNE & MARTHA A	TUNKS TERRY AND ELIZABETH
1600 N COLLINS SUITE 1400	1600 N LAKESHORE DRIVE	1601 N HILLS DR
RICHARDSON, TX 75080	ROCKWALL, TX 75087	ROCKWALL, TX 75087
SAMPSON DEAN & BARBARA KELLUM	LAZY DALE PARTNERS LP	CONFIDENTIAL
1602 MONTCLAIR DR	1602 NORTH HILLS DR	1603 NORTH HILLS DRIVE
ROCKWALL, TX 75087	ROCKWALL, TX 75087	ROCKWALL, TX 75087

PHILIPS PAUL AND PATRA M 1604 MONTCLAIR ST ROCKWALL, TX 75087 KLUTTS BEN A JR & JULIE C 1604 N HILLS DR ROCKWALL, TX 75087 CLARK LUTHER A ETUX 1605 N HILLS DR ROCKWALL, TX 75087

JISTEL MICHAEL & SABRA 1606 MONTCLAIR DR ROCKWALL, TX 75087 WATSON MATTHEW W & JAMIE D 1606 NORTH HILLS DRIVE ROCKWALL, TX 75087 STARR RICHARD AND KATRINA STARR 1607 NORTH HILLS DRIVE ROCKWALL, TX 75087

CONNALLY DAVID & VICKIE 1608 N HILLS DR ROCKWALL, TX 75087 CONFIDENTIAL 1610 NORTH HILLS DRIVE ROCKWALL, TX 75087 ROBERTS KYLE L & SUNDEE L 1615 CRESTHILL DR ROCKWALL, TX 75087

HONEYCUTT CLINTON R & DAWN C 1625 CRESTHILL DR ROCKWALL, TX 75087 BARBAY TERRY & ZELENA 1635 CRESTHILL DR ROCKWALL, TX 75087 WESLEY RANDALL & CYNTHIA 1645 CRESTHILL DR ROCKWALL, TX 75087

FOSTER DAVID L AND VICKI H 1655 CRESTHILL DRIVE ROCKWALL, TX 75087 BELCEVIC DRAGOS & DENIE 1665 CRESTHILL DR ROCKWALL, TX 75087 KOLLEHNER STEVEN AND AMY 1670 LAKE BROOK CIR ROCKWALL, TX 75087

ELY JAMES 1670 PARK VIEW DR ROCKWALL, TX 75087 PYLE JERRY W & JUDY K 1675 CRESTHILL DR ROCKWALL, TX 75087 RIGGINS JOSH DAVID AND MEGHAN HARRIS 1675 LAKE BROOK CIRCLE ROCKWALL, TX 75087

GARRETT DAVID W & JULIE L 1680 LAKE BROOK CIR ROCKWALL, TX 75087 CATLETT JAMES W & PATRICIA A TRUSTEES
JAMES W & PATRICIA A CATLETT REV LIVING
TRUST
1680 PARK VIEW DR
ROCKWALL, TX 75087

MALCHEV CHARLES G & IVANKA 1685 CRESTHILL DRIVE ROCKWALL, TX 75087

EFENEY W MICHAEL JR & AMY LYNN 1685 LAKE BROOK CIR ROCKWALL, TX 75087 PRODAHL DALE A & KAREN S 1685 PLUMMER DR ROCKWALL, TX 75087 FORINASH JONATHAN 1690 LAKE BROOK CR ROCKWALL, TX 75087

EDWARDS DENISE 1690 LAKE FOREST DR ROCKWALL, TX 75087 CROWELL DANIEL & CYNTHIA N 1690 PARK VIEW DR ROCKWALL, TX 75087 PRODAHL DALE A & KAREN S 1695 CRESTHILLDR ROCKWALL, TX 75087

DELLINGER TRUST
MARVIN L DELLINGER AND ELAINE S DELLINGER
CO-TRUSTEES
1695 LAKE BROOKCIR
ROCKWALL, TX 75087

LOY COURTNEY 1695 LAKE FOREST DR ROCKWALL, TX 75087 HENRIQUEZ ERICK J ASHLEY NICOLE ONEY 1700 CRESTHILL DRIVE ROCKWALL, TX 75087

**BOYNE DAVID ROBERT & DEBORAH K HURST RICK & KIM** JOHNSON CLARENCE R & CASANDRA L 1700 LAKE BROOK CIR 1700 LAKE FOREST DR 1704 BAY WATCH DR ROCKWALL, TX 75087 ROCKWALL, TX 75087 ROCKWALL, TX 75087 SIMS DAVID E AND ANITA L LYNCH CHRISTOPHER J RYAN JEFFREY & DARLA 1704 LAKE BREEZE DR 1705 BAY WATCH DRIVE 1705 BAYHILL DR ROCKWALL, TX 75087 ROCKWALL, TX 75087 ROCKWALL, TX 75087 GOODWIN FAMILY REVOCABLE TRUST MANCUSO TYLER J & TAMMY B CONFIDENTIAL 1705 CRESTHILL DR 1705 LAKE FOREST DR 1707 LAKE BREEZE DRIVE ROCKWALL, TX 75087 ROCKWALL, TX 75087 ROCKWALL, TX 75087 **HEATHINGTON ERNESTINE** DEARING JAMES AND KANESHA PAULSEN LOGAN & BRANDI A 1710 CRESTHILL DR 1710 LAKE FOREST DR 1712 BAY WATCH DRIVE ROCKWALL, TX 75087 ROCKWALL, TX 75087 ROCKWALL, TX 75087 **REPMAN MARK &** VAUGHN STEPHEN MICHAEL WHITAKER MARTIN & DORIS MICHELLE BASTIDAS 1712 LAKE BREEZE DR 1715 BAY WATCH DR 1715 BAYHILL DR ROCKWALL, TX 75087 ROCKWALL, TX 75087 ROCKWALL, TX 75087 COTTON IAMES THOMAS AND AMYELYN TAYLOR MICHAEL JOSEPH JR AND HEATHER L WHIPPLE JOHN & COLLEEN 1720 CRESTHILL DR 1715 CRESTHILL DRIVE 1717 LAKE BREEZE DRIVE ROCKWALL, TX 75087 ROCKWALL, TX 75087 ROCKWALL, TX 75087 PEDDIE STACIE PRISOCK ANGELA RENEE **KEETON KENNETH W & REBECCA** 1722 BAY WATCH DR 1720 LAKE BREEZE DRIVE 1720 LAKE FOREST DRIVE ROCKWALL, TX 75087 ROCKWALL, TX 75087 ROCKWALL, TX 75087 HIETBRINK BERNARD D & MELISSA L BENS MARK S & JOANNA N NORRIS TRENT & MARY K 1725 BAY WATCH DR 1725 CRESTHILL DRIVE 1725 LAKE FOREST DR ROCKWALL, TX 75087 ROCKWALL, TX 75087 ROCKWALL, TX 75087 VILLARREAL GLORIA M & JOSE C **KETON JAMES H & JEANNETTE S** SATRIO FAMILY LIVING TRUST 1730 CRESTHILL DR 1727 BAY HILLDR 1727 LAKE BREEZE DR ROCKWALL, TX 75087 ROCKWALL, TX 75087 ROCKWALL, TX 75087

KIM SEONG CHEOL & HEE SOOK

1730 LAKE FOREST DR

ROCKWALL, TX 75087

HIGGINS BRADLEY STEPHEN AND

AMANDA JO BURT HIGGINS

1730 LAKE BREEZE DR

ROCKWALL, TX 75087

**BREEN ROBERT AND LAURA** 

1732 BAY WATCHDR

ROCKWALL, TX 75087

WHALIN GREGORY L & TERRI B 1733 BAY WATCH DR ROCKWALL, TX 75087 TETLEY GEOFFREY & PAULA SCRUBBS TETLEY 1735 CRESTHILL DR ROCKWALL, TX 75087 MARSHALL JOHN & HEATHER 1735 LAKE FOREST DR ROCKWALL, TX 75087

LOCKWOOD CHARLES DOUGLAS 1737 BAYHILL DR ROCKWALL, TX 75087 BOWEN RONALD L & DEANNA K 1737 LAKE BREEZE DR ROCKWALL, TX 75087 BYROM JOHNNY R & LYNETTE 1738 LAKE BREEZE DR ROCKWALL, TX 75087

TUBBS LAJUAN C 1740 BAY WATCH DR ROCKWALL, TX 75087 ULAND HARRY E & JERI M 1740 LAKE FOREST DR ROCKWALL, TX 75087 LANZONE FAMILY LIVING TRUST CHRIS A LANZONE AND DIANE M LANZONE-TRUSTEES 1741 BAY WATCH DRIVE ROCKWALL, TX 75087

GEHRING CAROLYN S 1745 LAKE BREEZE DR ROCKWALL, TX 75087 MARTIN DONALD 1745 LAKE FOREST DRIVE ROCKWALL, TX 75087 PHILLIPS JACOB AND CAREEN NAKHLEH 1747 BAYHILL DRIVE ROCKWALL, TX 75087

KLECHA MARK AND ANGELA 1748 LAKE BREEZE DR ROCKWALL, TX 75087 THOMPSON RONALD G & CAROLYN E 1755 BAYHILL DR ROCKWALL, TX 75087 BARKER MARK A 1755 LAKE BREEZE DR ROCKWALL, TX 75087

LOWNDES ROBERT 1763 BAYHILL DR ROCKWALL, TX 75087 BARNETT JOSEPH RODNEY & LADONNA 1855 HIDDEN HILLS ROCKWALL, TX 75087 BLALOCK DAVID PAUL 1859 KELLY LN ROCKWALL, TX 75087

SAMANTA SANTANU 18610 SHANGRI LA DR CANYON COUNTRY, CA 91351 GOTROCKS PROPERTIES LLC ATTN: GENE COOPER, MANAGER 1940 N LAKESHORE RD ROCKWALL, TX 75087

917 PROPERTIES LLC 2 MANOR COURT HEATH, TX 75032

VANILLA BEAN PROPERTIES, SERIES 5 LLC 2 MANOR COURT HEATH, TX 75032 LAZY DALE PARTNERS LP 202 N SAN JACINTO ST ROCKWALL, TX 75087 CASTRO MICHAEL AND RENE 204 W HEATH ST ROCKWALL, TX 75087

PRITCHETT JOHNETTA 206 W HEATH ST ROCKWALL, TX 75087 HALL RALPH H AND BRETT A HALL AND J BLAKEKEY HALL 207 EAST RUSK ROCKWALL, TX 75087

ADAMS JAMES & DEBBIE 208 SUMMIT RIDGE DR ROCKWALL, TX 75087

PEOPLES DOSVILLE 208 W HEATH ST ROCKWALL, TX 75087 PEOPLES DOSVILLE 208 W HEATH ST ROCKWALL, TX 75087 FIRST TEXAS HOMES INC 2221 E LAMAR BLVD STE 840 ARLINGTON, TX 76006 MASTER DEVELOPERS-SNB LLC 2400 DALLAS PARKWAY SUITE 560 PLANO, TX 75093 BEAUBIEN ALAN AND REVI MENASCHE 2438 ADAMS STREET HOLLYWOOD, FL 33020 GOTROCKS PROPERTIES LLC ATTN: GENE COOPER, MANAGER 2560 TECHNOLOGY DRIVE SUITE 100 PLANO, TX 75074

THE SHORES ON LAKE RAY HUBBARD OWNERS ASSOCIATION INC 2650 CHAMPIONS ROCKWALL, TX 75087

CHU CHUNHSIN AND KOYI CHOU CHU 2678 TREVOR PKWY PLEASANTON, CA 94588 AUSTIN MICHAEL CAIN 2005 TRUST 301 COOPER COURT ROCKWALL, TX 75087

JONES WILLIAM P AND DEBRA L STODDARD-JONES 301 SHEPARDS HILL DR ROCKWALL, TX 75087 BANKS-KNIGHTEN STACY RENEE &
CLARENCE EDWARD JR
302 ARCADIA WAY
ROCKWALL, TX 75087

VICK JOHN C AND ANDREA E 302 SHEPARDS HILL DRIVE ROCKWALL, TX 75087

SMITH PEG PANNELL 3021 RIDGE RD #A-155 ROCKWALL, TX 75032 SNEAD GENE T ETUX 303 SHEPARDS HILL DR ROCKWALL, TX 75087 WHITE PAULA LYNN 304 SHEPHARDS HILL ROCKWALL, TX 75087

DOOLEY MORRIS D. & CAROL 305 SHEPARDS HILL DR ROCKWALL, TX 75087 HINCKLEY NANCY L 306 SHEPARDS HILL DR ROCKWALL, TX 75087 AMH 2014-2 BORROWER LLC 30601 AGOURA RD SUITE 200 AGOURA HILLS, CA 91301

AMERICAN HOMES 4 RENT PROPERTIES EIGHT LLC 30601 AGOURA RD SUITE 200 AGOURA HILLS, CA 91301

SCHUENEMAN ZACHARI 307 SHEPARDS HILL DR ROCKWALL, TX 75087 GREENLEE PEGGY BARRON 308 SHEPARDS HILL DR ROCKWALL, TX 75087

FALLS DAVID C & TERRI L 309 ROOKERY CT MARCO ISLAND, FL 34145

TENNER COLLEEN 309 SHEPARDS HILL DRIVE ROCKWALL, TX 75087 WILLIAMSON KIRBY E & KASIE L 310 SHEPARDS HILL DR ROCKWALL, TX 75087

HARROD JAMES G 311 SHEPARDS HILL DR ROCKWALL, TX 75087 STOKES HAROLD W JR 312 SHEPARDS HILL DR ROCKWALL, TX 75087 MCAFEE TED N/GAYLE B 313 SHEPARDS HILL DR ROCKWALL, TX 75087

BAKER JAY HENRY 314 SHEPARDS HILLDR ROCKWALL, TX 75087 BUMELIS ANTHONY A & MELISSA L 315 SHEPARDS HILL DR ROCKWALL, TX 75087 BLALOCK DAVID PAUL 316 SHEPARDS HILLDR ROCKWALL, TX 75087

METOYER GREGORY K AND FRANCES M 317 COOPER STREET ROCKWALL, TX 75087 FUEHRER RICHARD W & LISA 317 SHEPARDS HILL DR ROCKWALL, TX 75087 WEAST BRIAN J AND CYNTHIA C BROWN 318 ARCADIA WAY ROCKWALL, TX 75087

WEBER MARY JANE STEINBERG JANELLE LORRAINE DANG YUNKUN & ZILAI ZHANG 318 COOPER CT 318 SHEPARDS HILL DR 319 LOS ALTOS DR ROCKWALL, TX 75087 ROCKWALL, TX 75087 ROCKWALL, TX 75087 LOSEKE GREGORY **BURNS TOMMY AND DOREEN** HAYDEN ROBERT M ET UX 319 SHEPARDS HILL DR 320 SHEPARDS HILL DR 321 SHEPARDS HILL DR ROCKWALL, TX 75087 ROCKWALL, TX 75087 ROCKWALL, TX 75087 **COLVIN ANDREW CODY** JOHNSON CHARLES AND STEPHANIE PESTA DAVID M AND LYNDA M 322 SHEPARDS HILL DRIVE 323 SHEPARDS HILL DR 324 SHEPARDS HILLDR ROCKWALL, TX 75087 ROCKWALL, TX 75087 ROCKWALL, TX 75087 GRAVES JILL J AND WILLIAM J GREEN SUSAN MELANIE & KYLE B WARD MATTHEW D AND KARI N 325 SHEPARDS HILL DRIVE 326 SHEPARDS HILL DRIVE 327 SHEPARDS HILL DR ROCKWALL, TX 75087 ROCKWALL, TX 75087 ROCKWALL, TX 75087 **BROWN AILEEN S** RILEY TERRI L VALENZUELA LINETTA 328 SHEPARDS HILL DR 329 SHEPARDS HILL DR 330 SHEPARDS HILL DR ROCKWALL, TX 75087 ROCKWALL, TX 75087 ROCKWALL, TX 75087 **BOLER RICKY D JR AND** LENSCH ELIZABETH ARROYAVE INFS M **NANCY L GUTIERREZ** 331 SHEPARDS HILL DR 332 SHEPARDS HILL DRIVE 334 COOPER COURT ROCKWALL, TX 75087 ROCKWALL, TX 75087 ROCKWALL, TX 75087 PESTA DAVID M AND LYNDA M PESTA DAVID & LYNDA JARED LANDON CAIN 2005 TRUST 334 SHEPARDS HILL DR 334 SHEPARDS HILL DRIVE 348 COOPER CT ROCKWALL, TX 75087 ROCKWALL, TX 75087 ROCKWALL, TX 75087 LAKEVIEW SUMMIT HOMEOWNERS PARANJAPE SHARADCHANDRA V AND SUSHAMA DONAHOE JOHN M & KATHRINE E **ASSOCIATION** 38 DEWEY PLACER DR C/O VCM, INC. 3630 VANOUVER DR BRECKENRIDGE, CO 80424 395 MONTERREYDR **DALLAS, TX 75229** ROCKWALL, TX 75087 LAKEVIEW SUMMIT HOMEOWNERS LINGAMANENI LAKSHIMIKALA ASSOCIATION STRONG ASHTON MARIE AND JEFFREY BRIAN C/O VCM, INC. **402 SOUTHWESTERN DRIVE 401 ARCADIA WAY 401 MONTERREYDR** ROCKWALL, TX 75087 ROCKWALL, TX 75087 ROCKWALL, TX 75087

STRIFLER SHERRI AND DONALD 404 BEDFORD FALLS LANE ROCKWALL, TX 75087 ERSKINE HUGH DWIGHT AND DIANNE
ELIZABETH
404 CENTENARY LN
ROCKWALL, TX 75087

RHIESE ENTERPRISES LLC 405 BEDFORD FALLS LANE ROCKWALL, TX 75087 BULLOCK HAROLD AND HEATHER 405 CENTENARY LANE ROCKWALL, TX 75087 MCCREARY LYN 410 DRIFTWOOD ST ROCKWALL, TX 75087 LAKEVIEW SUMMIT HOMEOWNERS
ASSOCIATION
C/O VCM, INC.
411 MONTERREY DR
ROCKWALL, TX 75087

WILLIAMS HORACE LEE JR 411 VALLEY DR ROCKWALL, TX 75087 ADAMSON CHRISTOPHER D & DANA 412 DRIFTWOOD ST ROCKWALL, TX 75087 SCHAIBLY CURTIS 416 E COACHLIGHT TRAIL ROCKWALL, TX 75087

GWELLEM VALENTINE AND FELICITAS 417 ARCADIA WAY ROCKWALL, TX 75087 LAKEVIEW SUMMIT HOMEOWNERS
ASSOCIATION
C/O VCM, INC.
417 MONTERREYDR
ROCKWALL, TX 75087

GAMARA JEFFREY AND ERIN 418 ARCADIA WAY ROCKWALL, TX 75087

MORRIS CHERYL A 418 E COACHLIGHT TRL ROCKWALL, TX 75087 TRAINER JOSEPH CARTER III AND MELISSA ANN 418 SOUTHWESTERN DRIVE ROCKWALL, TX 75087 MORENO WILFRED AND VENUS D 420 BEDFORD FALLS LANE ROCKWALL, TX 75087

SAUNDERS ROBERT C 420 CENTENARY LANE ROCKWALL, TX 75087 DYER LELA A 420 E COACHLIGHT TRL ROCKWALL, TX 75087 CANNON CORY A AND EVA M 421 BEDFORD FALLS LANE ROCKWALL, TX 75087

HILLTOP SUNRISE REVOCABLE LIVING TRUST
KRYSTLE JOI REYNOLDS & DAVID SUTHERLAND
REYNOLDS CO-TRUSTEES
421 CENTENARY LANE
ROCKWALL, TX 75087

HOLMSTROM JAMES CHRISTIAN AND LAUREN
MAY
422 E COACHLIGHT TRAIL
ROCKWALL, TX 75087

MAUVAIS CLIFFORD AND JACQUELINE 423 MONTEREY DRIVE ROCKWALL, TX 75087

TERMIN JACOB E & ALEXANDRA M 424 COACHLIGHT TRAIL ROCKWALL, TX 75087 DAVENPORT RENTAL PROPERTIES - SERIES 426 COACHLIGHT TRAIL 426 COACHLIGHTTRL ROCKWALL, TX 75087

PRATER SAMUEL LEE AND LAUREN NICOLE 428 COACHLIGHT TRL ROCKWALL, TX 75087

SHAFER DAVID L & BETH A 429 MONTEREY DR ROCKWALL, TX 75087 REININGER DAVID W & ELLEN 430 COACHLIGHTTRL ROCKWALL, TX 75087 SATRIO FAMILY LIVING TRUST 4309 WASKOM DR PLANO, TX 75024

WHITE JASON AND CATHRINE 433 ARCADIA WAY ROCKWALL, TX 75087 LIFE SPRING CHURCH 433 SOUTHWESTERN ROCKWALL, TX 75087 COALTER JEREMY 434 ARCADIA WAY ROCKWALL, TX 75087

HOWELL RONALD & MICHELE 434 JORDAN FARM CIRCLE ROCKWALL, TX 75087 LEWIS PETRINA AND JAMES V 434 SOUTHWESTERN DRIVE ROCKWALL, TX 75087 LITTLE THOMAS R & KIMBERLY A 435 MONTEREY DR ROCKWALL, TX 75087 CASTRO BRANDON T AND KRISTINA 436 BEDFORD FALLS LANE ROCKWALL, TX 75087 FOSTER EUGENE AND CAROLYN 436 CENTENARY LANE ROCKWALL, TX 75087 CACERES HECTOR U AND MERICYL D 437 BEDFORD FALLS LANE ROCKWALL, TX 75087

HINKLE PAULA JEAN AND JAMES DOUGLAS 437 CENTENARY LANE ROCKWALL, TX 75087 MOELLER DEBORAH & MARK C 441 MONTEREY DR ROCKWALL, TX 75087 HENRY MATTHEW C 447 MONTEREYDR ROCKWALL, TX 75087

WILLS SUZANNE ALLANE AND MICHAEL R ROYCE 449 ARCADIA WAY ROCKWALL, TX 75087 GASHI VALON & VLORA GLLAREVA 449 SOUTHWESTERN DRIVE ROCKWALL, TX 75087 FOOTE RUSSELL KIRK LINDSAY POW THORPE 450 ARCADIA WAY ROCKWALL, TX 75087

CHESMAR HOMES DFW LTD 450 GEARS RD HOUSTON, TX 77067 PATTERSON KYLE WESTON AND SHILOH 450 SOUTHWESTERN DRIVE ROCKWALL, TX 75087 CUPITO ALISON AND CHRISTOPHER K 452 BEDFORD FALLS LANE ROCKWALL, TX 75087

KIM JUSTIN 452 CENTENARY LANE ROCKWALL, TX 75087 RHIESE ANDREAS 453 BEDFORD FALLS LANE ROCKWALL, TX 75087 GARZA GARYL L AND TRACY H 453 CENTENARY LANE ROCKWALL, TX 75087

MARES MICHAEL T & DEBBIE R 453 MONTEREY DR ROCKWALL, TX 75087 GOODWIN FAMILY REVOCABLE TRUST 4559 LANDEROS AVE LA VERNE, CA 91750 ARCENEAUX HOWARD & SALLY 459 MONTEREY DR ROCKWALL, TX 75087

LEWIS CORAL SUE 465 ARCADIA WAY ROCKWALL, TX 75087

NICHOLSON DRUE E III & NANCY R 465 MONTEREY DR ROCKWALL, TX 75087 WYNNE MATTHEW & SAMANTHA 465 SOUTHWESTERN DRIVE ROCKWALL, TX 75087

GARCIA CRAIG R & LORENA 466 ARCADIA WAY ROCKWALL, TX 75087 MORROW JEFFREY SCOTT & CHRISTY DAWN 466 SOUTHWESTERN DRIVE ROCKWALL, TX 75089 OCONNOR ROBERT AND KERRI 468 BEDFORD FALLS ROCKWALL, TX 75087

CLAYTON DAMEON AND TYRA 468 CENTENARY LANE ROCKWALL, TX 75087 COX FAMILY TRUST
WENDELL J COX AND SHANA BECTON COXTRUSTEES
469 BEDFORD FALLS LANE
ROCKWALL, TX 75087

PARANJAPE SHARADCHANDRA V AND SUSHAMA S 469 CENTENARYLN ROCKWALL, TX 75087

SWAN DANIEL AND CAMILLE 471 MONTEREY DR ROCKWALL, TX 75087 DAVENPORT RENTAL PROPERTIES - SERIES 426 COACHLIGHT TRAIL 474 KEYSTONE BEND HEATH, TX 75032 TRAN HOA T AND HAI M PHAM 477 MONTEREY DR ROCKWALL, TX 75087 HODGES PATRICK LEE AND TERESA ANN 481 ARCADIA WAY ROCKWALL, TX 75087 CHESMAR HOMES DFW LTD 481 SOUTHWESTERNDR ROCKWALL, TX 75087 PARMAR ANKIT & TRUPTI HULE 482 ARCADIA WAY ROCKWALL, TX 75087

RASCO MICHAEL TODD & BECKY ANDRA 482 SOUTHWESTERN DRIVE ROCKWALL, TX 75087 KIM JAMES I & MELISSA E 483 MONTEREY DR ROCKWALL, TX 75087 TOLMAN STEPHEN JAY & JAN 484 BEDFORD FALLS ROCKWALL, TX 75087

ZIEMINSKI MICHAEL GARRETT AND SHELBY ERIN 484 CENTENARY LANE ROCKWALL, TX 75087 PATEL YOGESH AND MITALBEN Y 485 BEDFORD FALLS LANE ROCKWALL, TX 75087 FLANDER GRANT P AND NICOLE L 485 CENTENARY LANE ROCKWALL, TX 75087

HINOJOSA GLADYS 489 MONTEREY DRIVE ROCKWALL, TX 75087 VILLARREAL GLORIA M & JOSE C 4914 W 106TH ST OAK LAWN, IL 60453 HENDERSON GRANT D AND NGAN T LY 500 BEDFORD FALLS LN ROCKWALL, TX 75087

DORN DANIEL LAWRENCE AND LOURDES MARIA BUSH 500 CENTENARY LANE ROCKWALL, TX 75087

FIRST TEXAS HOMES INC 500 CRESCENT COURT SUITE 350 DALLAS, TX 75201 BOHANNAN CLARENCE WILLIAM AND LAVONNE LYNNETTE 501 ARCADIA WAY ROCKWALL, TX 75087

ONEAL LARRY B AND TRACIE 501 SOUTHWESTERN DRIVE ROCKWALL, TX 75087 NERGER JONATHAN JEFFREY AND SARA ELIZABETH 502 ARCADIA WAY ROCKWALL, TX 75087

MCANGUS JODIE AND ROBERT 502 SOUTHWESTERN DRIVE ROCKWALL, TX 75087

LASTER STEVEN D AND CYNTHIS G RICHARDSON 503 BEDFORD FALLS LN ROCKWALL, TX 75087 PARRA-LOZA JOSE IGNACIO 503 CENTENARY LANE ROCKWALL, TX 75087 NASH M CALVIN ETUX 504 WILDWOOD TER ROCKWALL, TX 75087

HOWELL RONALD & MICHELE 505 WILDWOODTERRACE ROCKWALL, TX 75087 HLADKY LAUREN ASHLEY AND CALEB DALTON 506 WILDWOOD LN ROCKWALL, TX 75087 HICKERSON JON D 506 WILDWOOD TER ROCKWALL, TX 75087

DURAN SAMUEL T & LINDA M 507 WILDWOOD LN ROCKWALL, TX 75087 ALLEN TRACY 508 WILDWOOD LANE ROCKWALL, TX 75087 CONFIDENTIAL 509 WILDWOOD LN ROCKWALL, TX 75087

BIFFLE SUZANNE M 511 CARRIAGE TR ROCKWALL, TX 75087 PELANDER FAMILY TRUST CHARLOTTE D PELANDER- TRUSTEE 511 WILDWOODLN ROCKWALL, TX 75087

HAM JOSHUA L 512 HIGHVIEW LANE ROCKWALL, TX 75087 CONFIDENTIAL 512 HIGHVIEW LN ROCKWALL, TX 75087 FITZGERALD PATRICK & NICOLE 513 CARRIAGE TRAIL ROCKWALL, TX 75087 MILLER BENJAMIN MICHAEL AND SHANNA 514 BEDFORD FALLS LN ROCKWALL, TX 75087

EDET ROSE 514 CENTENARY LANE ROCKWALL, TX 75087 SHANNON SETH R 514 HIGHVIEW LN ROCKWALL, TX 75087 BENSON TODD EVAN JR AND ANSLEY ELIZABETH 515 ARCADIA WAY ROCKWALL, TX 75087

PATEL AMAR C AND HETAL AMAR 515 SOUTHWESTERN DRIVE ROCKWALL, TX 75087 SHERARD SCOTT THOMAS AND CATHERINE ANN 516 ARCADIA WAY ROCKWALL, TX 75087 BASSELIN TIMOTHY J & ROBIN M 516 HIGHVIEW LANE ROCKWALL, TX 75087

FIRST TEXAS HOMES INC 516 SOUTHWESTERNDR ROCKWALL, TX 75087 GASHI EMRUSH AND MIRADIJE 517 BEDFORD FALLS LANE ROCKWALL, TX 75087 CHHABRA MANOHAR AND NEELAM 517 CENTENARY LANE ROCKWALL, TX 75087

JONES LAVITA DIANNE 528 BEDFORD FALLS LANE ROCKWALL, TX 75087 DUNLAP BRIAN AND MICHELLE 528 CENTENARY LANE ROCKWALL, TX 75087 HICKS NICOLE AND WILLIE 529 ARCADIA WAY ROCKWALL, TX 75087

GEORGEI REHAM N AND EHAB YOUSSEF 529 SOUTHWESTERN DR ROCKWALL, TX 75087

STEWART MATTHEW C AND KIMBERLY KAY 530 ARCADIA WAY ROCKWALL, TX 75087 FIRST TEXAS HOMES INC 530 SOUTHWESTERN DR ROCKWALL, TX 75087

DENNARD STACEY AND DARREN 531 BEDFORD FALLS LANE ROCKWALL, TX 75087 SHEPARD ALVIN K AND JENNIFER A 531 CENTENARY LANE ROCKWALL, TX 75087 CHESMAR HOMES LLC 542 BEDFORD FALLS LN ROCKWALL, TX 75087

MASON ATOYA L AND LONDON JERMAINE 542 CENTENARY LANE ROCKWALL, TX 75087 WILLIAMS BRANDON B AND TERRI L 543 ARCADIA WAY ROCKWALL, TX 75087 CHESMAR HOMES LLC 543 SOUTHWESTERN DR ROCKWALL, TX 75087

RAMIREZ RAY AND VALERIE 544 ARCADIA WAY ROCKWALL, TX 75087 FAKHRI MOHAMMED F 544 SOUTHWESTERN DRIVE ROCKWALL, TX 75087 KONIECZNY MICHAEL EDWARD AND CARINE RICE-KONIECZNY 545 BEDFORD FALLS LANE ROCKWALL, TX 75087

MCDERMOTT JOHN MICHAEL AND KAREN
MURRAY
545 CENTENARY LN
ROCKWALL, TX 75087

ANDERSON STEVEN K AND HEATHER 556 BEDFORD FALLS LANE ROCKWALL, TX 75087 MAULADAD MUNAL AND NICHOLA WATTS 556 CENTENARY LANE ROCKWALL, TX 75087 WOMACK LAWRENCE JAMES AND SHIRLEY ANN 557 ARCADIA WAY ROCKWALL, TX 75087 SAMPLE CRAIG ALLEN AND MISTY MICHELLE 557 SOUTHWESTERN DR ROCKWALL, TX 75087 HENDRICKS JAMES AND BRENDA 559 BEDFORD FALLS LANE ROCKWALL, TX 75087

BODIN CHARLOTTE WILSON 559 CENTENARYLN ROCKWALL, TX 75087 PAYNE TIMOTHY D 560 ARCADIA WAY ROCKWALL, TX 75087 WICH PAUL HENRY AND LAINE QUENBY STRUSIS-WICH 560 SOUTHWESTERN DRIVE ROCKWALL, TX 75087

HUTCHINSON RANDI F 5605 JAMES GUNNELL LANE ALEXANDRIA, VA 22301

MCLEROY JIMMY D AND AMY W 571 ARCADIA WAY ROCKWALL, TX 75087 CAIN ZACHARY D AND ANGELA 571 SOUTHWESTERN DRIVE ROCKWALL, TX 75087

JOHNSON JOHN P & DEBORAH G, TRUSTEES JOHN & DEBORAH REVOCABLE TRUST 572 BEDFORD FALLS LANE ROCKWALL, TX 75087

BROCK CHRISTOPHER JOHN AND LEASHA KAROL 572 CENTENARY LANE ROCKWALL, TX 75087 GASHI VALON AND VLORA GLLAREVA 573 BEDFORD FALLS LANE ROCKWALL, TX 75087

HODGES GREGORY C AND KELLIANNE B 573 CENTENARY LANE ROCKWALL, TX 75087 JOHNSON SEAN AND BRITTNEY 574 SOUTHWESTERN DRIVE ROCKWALL, TX 75087 LAKEVIEW SUMMIT HOMEOWNERS
ASSOCIATION
C/O VCM, INC.
5757 ALPHA ROAD SUITE 680
DALLAS, TX 75240

FORD TINA OSVALD AND ERIC THOMAS 585 SOUTHWESTERN DRIVE ROCKWALL, TX 75087 SHUBAT LEE-MING AND THEODORE 586 BEDFORD FALLS LANE ROCKWALL, TX 75087 ROHLF DAVID E 587 BEDFORD FALLS LANE ROCKWALL, TX 75087

PADRON-WELLS PATRICIA 587 CENTENARY LANE ROCKWALL, TX 75087 HASTON JAMES C AND KATHRYN G 588 SOUTHWESTERN DR ROCKWALL, TX 75087 HEFNER STEPHEN MARK 593 SOUTHWESTERN DRIVE ROCKWALL, TX 75087

LONGRUN HOLDINGS LLC SERIES C 5941 GLENDOWER LANE PLANO, TX 75093 RIDDLE STEPHEN & DANIELLE 596 BEDFORD FALLS LN ROCKWALL, TX 75087 MARTINEZ AMY J AND GILBERT 596 SOUTHWESTERN DR ROCKWALL, TX 75087

CHESMAR HOMES LLC 597 BEDFORD FALLSLN ROCKWALL, TX 75087 SUMMERS JEFFREY TODD AND EDEN LYNN 599 SOUTHWESTERN DR ROCKWALL, TX 75087 CAMACHO ADAM J AND MARIA S 600 HIGHVIEW LN ROCKWALL, TX 75087

MEHL ROBERT F III & JOAN 601 CARRIAGE TRL ROCKWALL, TX 75087 LAUREA PETER A AND BRENDA M 601 HIGHVIEW LANE ROCKWALL, TX 75087 TIREVOLD TODD R & SHARI L 601 MONTEREY DR ROCKWALL, TX 75087

HARLESS TY & SHELLY	SMILEY THOMAS S & LYDIA DENISE	HANSARD STANLEY E ETUX DALE
602 ARCADIA WAY	602 HIGHVIEW	602 WILDWOOD LN
ROCKWALL, TX 75087	ROCKWALL, TX 75087	ROCKWALL, TX 75087
HEAD ACE AND LOIS	KENDALL DANIEL & JESSICA	ROONEY CATHERINE
603 HIGHVIEW LN	604 WILDWOOD LANE	605 HIGHVIEW LN
ROCKWALL, TX 75087	ROCKWALL, TX 75087	ROCKWALL, TX 75087
SCHMIDT CARA D AND JUSTIN C	MURRAY JAMES & VIRGINIA	HARRIS ROBERT G AND JANICE L
606 ARCADIA WAY	606 WILDWOOD LN	608 ARCADIA WAY
ROCKWALL, TX 75087	ROCKWALL, TX 75087	ROCKWALL, TX 75087
BELL ZACHARY A AND ELIZABEH H	NOLAN KRISTIN N	OLORTEGUI CLAUDIA MARINA
608 WILDWOOD LN	609 SOUTHWESTERN DR	610 ARCADIA WAY
ROCKWALL, TX 75087	ROCKWALL, TX 75087	ROCKWALL, TX 75087
JONES DONALD R & JANE YOUNG JONES 610 HIGHLAND DR ROCKWALL, TX 75087	DANG YUNKUN & ZILAI ZHANG 6109 WINSTEAD DR PLANO, TX 75024	SENS GREGORY B AND MILTON A SENS 611 MONTEREY DR ROCKWALL, TX 75087
HOAG TRUST BRIAN A & MICHELE D HOAG TRUSTEES 611 SOUTHWESTERN DR ROCKWALL, TX 75087	SULLIVAN JAMIE LEANNE 612 ARCADIA WAY ROCKWALL, TX 75087	BEKDASH HANI & MARITZA 612 HIGHLAND DR ROCKWALL, TX 75087
BLAKELY JAMES H AND TRACY E	SANBORN MARK D & STEHANIE N	BAKER JAY HENRY
613 SOUTHWESTERN	614 ARCADIA WAY	614 KNOLLWOOD DR
ROCKWALL, TX 75087	ROCKWALL, TX 75087	ROCKWALL, TX 75087
ROCKWALL I S D	SHERIDAN EDMUND M & ALYSE L	GARLAND PAMELA M & MARK
615 HIGHLANDDR	615 SOUTHWESTERN DRIVE	616 ARCADIA WAY
ROCKWALL, TX 75087	ROCKWALL, TX 75087	ROCKWALL, TX 75087
EDSALL PATRICK J & SUSAN E	LEE SEUNG WON AND HEE YEON RHEE	DRAPER CASEY AND LINDSAY
617 MONTEREY DR	617 SOUTHWESTERN DR	618 ARCADIA WAY
ROCKWALL, TX 75087	ROCKWALL, TX 75087	ROCKWALL, TX 75087
DICKINSON SHANE & SARA	JOHNSTON LYENDA	LANGLEY RONALD AND SHERI TILLMAN
619 SOUTHWESTERN DRIVE	620 ARCADIA WAY	621 SOUTHWESTERN DR
ROCKWALL, TX 75087	ROCKWALL, TX 75087	ROCKWALL, TX 75087

BYRD CHRISTOPHER A & CARRIE E 622 ARCADIA WAY ROCKWALL, TX 75087 KLEINHEKSEL TERRY A & BETSY A 623 ARCADIA WAY ROCKWALL, TX 75087 MOORE RICHARD C & MICHELLE A 623 MONTEREY DR ROCKWALL, TX 75087

SCHALK LUCAS STOWELL AND LINDSEY FOOTE 623 SOUTHWESTERN DR ROCKWALL, TX 75087 HERRERA JOSE G & ASHLEIGH R 624 ARCADIA WAY ROCKWALL, TX 75087 NICHOLL JONATHAN CHRISTOPHER AND SUSAN FRANCE 625 ARCADIA WAY ROCKWALL, TX 75087

SHAW JASON & JAMIE 625 SOUTHWESTERN DRIVE ROCKWALL, TX 75087 BARKER MARION CARLISLE JR AND DENISE JIMENEZ 626 ARCADIA DR ROCKWALL, TX 75087

GROENING WAYNE LEWIS & JANET LYNN 627 ARCADIA WAY ROCKWALL, TX 75087

HOWARD JOHN MICHAEL AND JULIE ANN 627 SOUTHWESTERN DR ROCKWALL, TX 75087 QUAGLIANA DOUGLAS 628 ARCADIA DR ROCKWALL, TX 75087 CAMPBELL DUNCAN AND TIFFANY 2012 REVOCABLE LIVING TRUST 629 ARCADIA WAY ROCKWALL, TX 75087

LINDENMEYER DOUGLAS L AND CYNTHIA A 629 SOUTHWESTERN DR ROCKWALL, TX 75087 HENDERSON LEONARD S II & ANA 630 ARCADIA WAY ROCKWALL, TX 75087 FITHIAN GRANT AND ALLISON 631 ARACADIA WAY ROCKWALL, TX 75087

PRESERVE HOMEOWNERS ASSOC INC C/O REALMANAGE 631 SOUTHWESTERNDR ROCKWALL, TX 75087

DEVILLIER JENNIFER L AND BARCY C 632 ARACADIA WAY ROCKWALL, TX 75087 GLASS STEVEN R AND KRISTINE E 633 ARCADIA WAY ROCKWALL, TX 75087

BOCKEY PATRICK AND CHELSEY 634 ARCADIA WAY ROCKWALL, TX 75087 HODGES SEAN AND STEPHANIE 635 ARCADIA WAY ROCKWALL, TX 75087 CHESMAR HOMES LLC 636 ARCADIAWAY ROCKWALL, TX 75087

WRIGHT CHARLES A AND LAURA K 637 ARCADIA WAY ROCKWALL, TX 75087 KNACK DANIEL ROBERT AND ASHLEE NICOLE 638 ARCADIA WAY ROCKWALL, TX 75087 THOMPSON BRUCE DEAN AND ARDIS ELIZABETH 639 ARCADIA WAY ROCKWALL, TX 75087

MARX WAYNE M & KALYN L STEELE 641 ARCADIA WAY ROCKWALL, TX 75087 ANDERSON MARK D & TONYA R 643 ARCADIA WAY ROCKWALL, TX 75087 CHAW GLORY AND TIMOTHY AULBAUGH 643 GILLON WAY ROCKWALL, TX 75087

SYRIOS DAVID J AND ABIGAYLE R 644 GILLON WAY ROCKWALL, TX 75087 SMITH DOUGLAS S & ROBYN R 645 ARCADIA WAY ROCKWALL, TX 75087 HUDSON GINA AND HERMAN L JR 645 GILLON WAY ROCKWALL, TX 75087 SOUDERS BRANDON ROBERT AND ASHLIE
ELIZABETH
646 GILLON WAY
ROCKWALL, TX 75087

RAMOS ALFREDO 647 GILLON WAY ROCKWALL, TX 75087 ROBERTS ERICA AND TASLOW D 648 GILLON WAY ROCKWALL, TX 75087

WHITE CATHY M AND ROBERT L 649 GILLON WAY ROCKWALL, TX 75087 GRAVES CASEY AND STACY 650 GILLON WAY ROCKWALL, TX 75087 CHALAMBAGA ALMA DELIA AND DAVID 651 GANNON HEIGHTS LANE ROCKWALL, TX 75087

GIBBS AMY 651 GILLON WAY ROCKWALL, TX 75087

MOELLER DEBORAH & MARK C 651 MISSION DR ROCKWALL, TX 75087 CONFIDENTIAL 651 MISSION DR ROCKWALL, TX 75087

BREDY RHETT AND ROXANNE BREDY 652 GILLON WAY ROCKWALL, TX 75087

MARKEE STEVEN JAMES AND JENNIFER LYNN 653 GILLON WAY ROCKWALL, TX 75087 FITHIAN BEVERLY & REX 653 MISSION DR ROCKWALL, TX 75087

DWORSHAK DANIEL AND JANICA D BECKSTRAND 654 GILLON WAY ROCKWALL, TX 75087 JONES TYLER & LAUREN 655 GILLON WAY ROCKWALL, TX 75087 BLACK RICARDO N & LORY C 655 MISSION DR ROCKWALL, TX 75087

ROBBINS CHARLES STEPHEN & DIANE ELIZABETH 656 GILLION WAY ROCKWALL, TX 75087 JANAK JENNIFER L AND JOHN P 656 MISSION DR ROCKWALL, TX 75087 MALONE CLANTON 657 MISSION DR ROCKWALL, TX 75087

LATHAM REY AND JEWELLYN 659 GILLON WAY ROCKWALL, TX 75087 HULL JEFFREY C AND CARLA R 659 MISSION DR ROCKWALL, TX 75087 ELLIS NATHAN & KACIE J 660 GILLON WAY ROCKWALL, TX 75087

VILLAFANA BILL G & DIANE B 660 MISSION DR ROCKWALL, TX 75087 REININGER DAVID W & ELLEN 6601 BANDALIA DR ROWLETT, TX 75089 BREEN ROBERT AND LAURA 661 JUSTIN RD ROCKWALL, TX 75087

CUMMINGS TERRENCE J & CHERYL L 661 MISSION DR ROCKWALL, TX 75087 WELLS WESTLEY ADAM AND LEEANN 662 MISSION DRIVE ROCKWALL, TX 75087 COLLIER JAMES P AND LINDA K 663 MISSION DRIVE ROCKWALL, TX 75087

EBEIER JOHN C & DANIELLE B EBEIER 664 MISSION DR ROCKWALL, TX 75087 RAMSEY JAMES & CYNTHIA 665 MISSION DR ROCKWALL, TX 75087 BLACKWELL DEREK AND CASSIE 667 MISSION DR ROCKWALL, TX 75087 GROVES JOSEPH M & MARIE E 668 BRYN MAHR LN ROCKWALL, TX 75087 JACKSON TRACY & RETHA 668 MISSION DR ROCKWALL, TX 75087 STUDENNIKOV VITALY AND
VLADIMIR STUDENNIKOV AND MARINA
STUDENNIKOVA
670 BRYN MAHR LN
ROCKWALL, TX 75087

DAVIS AARON F & AMANDA M 670 MISSION DRIVE ROCKWALL, TX 75087 HPA TEXAS SUB 2018-1 ML LLC 670 PRINCETON WAY ROCKWALL, TX 75087 COBB STEPHEN L & MELANIE E 671 BRYN MAHR ROCKWALL, TX 75087

BYRNES KATHRYN AND KENNETH BYRNES 671 PRINCETON WAY ROCKWALL, TX 75087

SCHWERTNER RAY & SHEILA 672 BRYN MAHR LANE ROCKWALL, TX 75087 CARTER CALVIN DALE AND EMILY KATHRYN 672 PRINCETON WAY ROCKWALL, TX 75087

FEWART KIMBERLYN & CAROLYN 672 ST JOHNS PLACE ROCKWALL, TX 75087

GRAVES JAMES GREGORY & ALISHA DIANE 673 BRYN MAHR LN ROCKWALL, TX 75087 BURKHOLDER DANIEL AND JENNIFER 673 PRINCETON WAY ROCKWALL, TX 75087

VOTTERI CHRISTOPHER MARK & BONNIE DARLINDA 674 BRYN MAHR LN ROCKWALL, TX 75087 FLYNT FAMILY LIVING TRUST
MARK A FLYNT AND JOAN L FLYNT- TRUSTEES
674 PRINCETON WAY
ROCKWALL, TX 75087

CHESMAR HOMES LLC 674 ST JOHNS PLACE ROCKWALL, TX 75087

TREVINO RAUL & MARIA J 675 BRYN MAHR LANE ROCKWALL, TX 75087 PERKINS RUSSELL AND LESLIE 675 PRINCETON WAY ROCKWALL, TX 75087 SMITH STUART C AND MICHELLE 676 BRYN MAHR LN ROCKWALL, TX 75087

KARRETT JAMES M JR AND RAFFAELA 676 PRINCETON WAY ROCKWALL, TX 75087 NIELSEN MATTHEW GRIFFITH 676 SAINT JOHNS PL ROCKWALL, TX 75087 PALMER JAMIE A AND MITCHELL 677 BRYN MAHR LN ROCKWALL, TX 75087

SOLOMON BRIAN & KELLY 678 BRYN MAHR LANE ROCKWALL, TX 75087 OGBONNA OBIOMA 678 PRINCETON WAY ROCKWALL, TX 75087 CHAPMAN LIVIA AND PATRICK MELTON 678 SAINT JOHNS PLACE ROCKWALL, TX 75087

HUDSON MATTHEW AND JESSICA 679 PRINCETON WAY ROCKWALL, TX 75087 BARKER CHARLES W & LISA M 680 BRYN MAHR LANE ROCKWALL, TX 75087 CORONADO JIMMY AND SHANNA V 681 BRYN MAHR LN ROCKWALL, TX 75087

COX CHADWICK JEREMY AND ANGELA M 685 GANNON HEIGHTS LANE ROCKWALL, TX 75087 RIST CHARLES E JR AND AUDREY N 700 MONTEREY DR ROCKWALL, TX 75087 CASTRO MICHAEL AND RENE 700 WINDSONG LN ROCKWALL, TX 75087

CROWLEY RICHARD R & LAUREN D MORTON GEORGE P & DARLENE **EIZELDIN SAM AND RAZITA** 701 CORNELL DRIVE 701 VALLEJO DR 701 WILDWOOD LANE ROCKWALL, TX 75087 ROCKWALL, TX 75087 ROCKWALL, TX 75087 FRANK RYAN ANDREW AND WHITNEY JANE WILLIAMS HORACE LEE JR THOMAS JEFFREY EARL & SUSAN TERRELL 702 WILDWOOD LANE 7020 CREEK BEND RD 703 CORNELL DRIVE ROCKWALL, TX 75087 ROCKWALL, TX 75087 **DALLAS, TX 75252 COOPER BRADY & DIANE J** KIRK DAVID AND KATIE CHEY **DAVIS KRISTOFER & HOLLY LEANNE** 703 MONTEREYDR 705 CORNELL DR 705 HIGHLAND DRIVE ROCKWALL, TX 75087 ROCKWALL, TX 75087 ROCKWALL, TX 75087 WORKS PAUL D AND JENNIFER K **VOORHIES JON AND TERESA** REUSINK JARED AND ASHLEE 706 MONTERREY DR 707 CORNELL DR 707 HIGHLAND DRIVE ROCKWALL, TX 75087 ROCKWALL, TX 75087 ROCKWALL, TX 75087 VALENTINE DERICK TYRON AND DAVIS PHYLLIS ELAINE VATS AKHIL AND DEEPTI AMI PATEL 707 VALLEJO DR 709 CORNELL DR 708 MCFARLIN PLACE ROCKWALL, TX 75087 ROCKWALL, TX 75087 ROCKWALL, TX 75087 ADCOCK REVOCABLE LIVING TRUST IOHNSON CRAIG A AND THERESA I DAVIS JAMES NICHOLAS & JANA LADAWN MARY LOU ADCOCK TRUSTEE 709 HIGHLAND DRIVE 709 ROSEWOOD LANE 709 MONTEREY DR ROCKWALL, TX 75087 ROCKWALL, TX 75087 ROCKWALL, TX 75087 **DOLAS TAMARA AND DALIBOR MORRISON BRETT & SUSAN DALE MICHAEL & LYNNE** 710 BELFORT DR 710 MCFARLIN PLACE 710 ROSEWOOD LANE ROCKWALL, TX 75087 ROCKWALL, TX 75087 ROCKWALL, TX 75087 PROTHRO LANCE G AND DERONDA NICKLES TAMESHA D & JOE L NICHLES JR

VILLARREAL GONZALO FLORES AND EDITH 711 CORNELL DR 711 HIGHLAND DRIVE 711 MCFARLIN PL ROCKWALL, TX 75087 ROCKWALL, TX 75087 ROCKWALL, TX 75087 HARRELL JOHN W AND JENNIFER ANDERSON STEPHEN R & CHRISTINE R MERCER JEFF L & HEIDI E 712 BELFORT DRIVE 711 ROSEWOOD LN 712 MCFARLIN PLACE ROCKWALL, TX 75087 ROCKWALL, TX 75087 ROCKWALL, TX 75087 LONGRUN HOLDINGS LLC SERIES C LIESVELD ALLAN T AKHTAR USMAN AND AQSA MAHMOOD 712 MONTEREY DR 712 ROSEWOOD LN 713 CORNELL DR ROCKWALL, TX 75087 ROCKWALL, TX 75087 ROCKWALL, TX 75087

CALHOUN GARY AND TANDRA CALHOUN 713 HIGHLAND DRIVE ROCKWALL, TX 75087 THOMPSON BENJAMIN 713 MCFARLIN PLACE ROCKWALL, TX 75087 MORRIS ALBERT & CATHERINE 713 ROSEWOOD LANE ROCKWALL, TX 75087

REID SHANNON L & JASON J 713 VALLEJO DRIVE ROCKWALL, TX 75087 2013 ABBONDANDOLO FAMILY TRUST 714 BELFORT DR ROCKWALL, TX 75087 GAISER NICOLE 714 MCFARLIN PLACE ROCKWALL, TX 75087

TRAN KELLY H 715 CORNELL DR ROCKWALL, TX 75087

TAYLOR MICHAEL PAUL & JACQUELINE 715 MCFARLIN PL ROCKWALL, TX 75087 WEINBERG ARI & TARA 715 MONTEREY DRIVE ROCKWALL, TX 75087

MAPEL JOHN J 715 ROSEWOOD LN ROCKWALL, TX 75087 ROSENBARGER PERRY D & MARY LEHRMANN 715 WILDWOOD LANE ROCKWALL, TX 75087 RENEE BETTE REVOCABLE TRUST
RENEE BETTE WORKINGS AS TRUSTEE
716 BELFORT DRIVE
ROCKWALL, TX 75087

FUHLER JOZEF AND MARGARET 716 MCFARLIN PL ROCKWALL, TX 75087 HIGHFILL NANCY JOLENE 717 BELFORT DRIVE ROCKWALL, TX 75087 RILEY JOHN ALEXANDER & CAROLYN DIXON 717 MCFARLIN PLACE ROCKWALL, TX 75087

WELCH MATTHEW D AND TARA W 718 BELFORT DR ROCKWALL, TX 75087 NYGHT BRADFORD AND DANIELLE 718 MONTEREY DRIVE ROCKWALL, TX 75087 SANDERSON SCOTT FREDERICK AND CELESTIAL
DAWN
718 WILDWOOD LANE
ROCKWALL, TX 75087

FOLK JERRY A AND RHONDA G 719 BELFORT DR ROCKWALL, TX 75087 RENDON MARSHALL SR & VIRGINIA 719 FAIRFAX LN ROCKWALL, TX 75087 ALBA JOHN ARTHUR AND TRICIA 719 MCFARLIN PL ROCKWALL, TX 75087

SHANNONHOUSE VALERIE RENEE AND JORDAN
THOMAS SHANNONHOUSE
719 VALLEJO DR
ROCKWALL, TX 75087

COLEMAN DANIEL G AND MARIA 720 BELFORT DR ROCKWALL, TX 75087 DUNCAN DESTINY R AND ROHAN D 721 BELFORT DR ROCKWALL, TX 75087

BUENO RICKEY AND CHRISTIE 721 FAIRFAX LN ROCKWALL, TX 75087 STOCKING MARLON S & CHONG J 721 MONTEREY DR ROCKWALL, TX 75087 PHILIP ROSHAN SIM AND JISSY RACKEL
722 BELFORT DR
ROCKWALL, TX 75087

HUMPHREY JEFF H AND SHANNA A 723 BELFORT DR ROCKWALL, TX 75087 PENNINGTON GRANT MARTIN & EDITH A 723 FAIRFAX LANE ROCKWALL, TX 75087 BAILEY LESLIE ANN AND SHAWN A 724 FAIRFAX LN ROCKWALL, TX 75087 BURRESS RACHEL E AND ERIC N 724 MONTEREY DRIVE ROCKWALL, TX 75087 NASH JARED AND HOLLI 725 FAIRFAX LN ROCKWALL, TX 75087 CORLETTO GABRIELA &
CARSON EDWARD BROOKS
725 VALLEJO DR
ROCKWALL, TX 75087

HPA JV TEXAS SUBSIDIARY 2019-1 ML LLC 727 FAIRFAXLN ROCKWALL, TX 75087 FROHMADER RICARDO AND SHELBY HEBERT 727 MONTEREY DR ROCKWALL, TX 75087 COLLINS LINDA B 728 FAIRFAX LN ROCKWALL, TX 75087

LANDRY CHARLES R & TRACEY L 729 FAIRFAX LANE ROCKWALL, TX 75087 CORCORAN CYNTHIA L 730 FAIRFAX LN ROCKWALL, TX 75087 ZUVER KENNETH R & MARSHA 730 MONTEREY DR ROCKWALL, TX 75087

CHESMAR HOMES DFW LTD 731 FAIRFAXLN ROCKWALL, TX 75087 GARCIA RUDOLPH L & ALMA C 731 VALLEJO DR ROCKWALL, TX 75087 CHESMAR HOMES LLC 731 WILDWOOD LN ROCKWALL, TX 75087

CHESMAR HOMES LLC 732 FAIRFAX LN ROCKWALL, TX 75087 ALVARADO JOSE & ROXANA 733 MONTEREY DR ROCKWALL, TX 75087 FIRST TEXAS HOMES INC 734 FAIRFAX LN ROCKWALL, TX 75087

FLITCRAFT CHRISTOPHER BERNARD AND NANCY MARGO 734 WILDWOOD LANE ROCKWALL, TX 75087

CHESMAR HOMES LLC 735 FAIRFAX LN ROCKWALL, TX 75087 SIMMONS INVESTMENTS LLC 736 MONTEREYDR ROCKWALL, TX 75087

PATTERSON RONYA R & MARY W 737 VALLEJO DR ROCKWALL, TX 75087 BLACKNALL SHARITA & ANTHONY 739 MONTEREY DR ROCKWALL, TX 75087 MATTHEWS SAMUEL JERRY LIFE ESTATE SARAH J MATTHEWS 742 MONTEREY DRIVE ROCKWALL, TX 75087

CHASE MICHAEL B & TIFFANY CHASE 743 VALLEJO DR ROCKWALL, TX 75087 HENDRICKSON PAUL A AND PATRICIA A 747 WILDWOOD LANE ROCKWALL, TX 75087 ESTRADA ALVIO R AND JANIS P 748 MONTEREY DR ROCKWALL, TX 75087

COOPER BRADY & DIANE J 749 VALLEJO DR ROCKWALL, TX 75087 COOPER BRADY E & DIANE J 749 VALLEJO DR ROCKWALL, TX 75087 DODSON HUA 751 MONTEREY DR ROCKWALL, TX 75087

MCDONALD JR EDWARD & KAYLA 752 WILDWOOD LN ROCKWALL, TX 75087 BUCHANAN DONALD BLAKE AND CHRISTINA
MARIE
754 MONTEREY DRIVE
ROCKWALL, TX 75087

ALSROUJI ALAA AND DOAA ALSROUJI 755 VALLEJO DR ROCKWALL, TX 75087 CRAWFORD KIMBERLY K & HAROLD E JR 763 WILDWOODLN ROCKWALL, TX 75087 OLDEN FREDERICK EINER AND LISA HALSTEAD 768 WILDWOODLN ROCKWALL, TX 75087 MATTINGLY MICHAEL ANTHONY AND EMILY P 779 WILDWOOD LANE ROCKWALL, TX 75087

MASON MARK S & TAMARA M 802 POTOMAC DRIVE ROCKWALL, TX 75087

FOURTE DARRYL E AND WYVONIA 805 HIGHLAND DR ROCKWALL, TX 75087 JOHNSON CHAD RYAN 807 HIGHLAND DR ROCKWALL, TX 75087

BAKER JEFFREY SCOTT AND JENNIFER D 809 HIGHLAND DR ROCKWALL, TX 75087 CAIN JAMES O 815 N ALAMO RD ROCKWALL, TX 75087 SIMMONS INVESTMENTS LLC 8172 CHURCH STEEPLE ST LAS VEGAS, NV 89131

STEPHEN PRAMELA AND STEPHEN JOHN 818 POTOMAC DR ROCKWALL, TX 75087 CULLINANE JOHN AND BRENNA 834 POTOMAC DRIVE ROCKWALL, TX 75087 MCCULLEY DARREN WAYNE AND MICHELE 837 POTOMAC DRIVE ROCKWALL, TX 75087

KUNJACHEN BLESSY AND SHIBU 852 POTOMAC DRIVE ROCKWALL, TX 75087 MILLER CAROLYN FAYE AND ROBERT FRANKLIN
III
853 POTOMAC DRIVE
ROCKWALL, TX 75087

HENRY MATTHEW C 8530 FOREST HILLS BLVD DALLAS, TX 75218

PALMER WINDY E AND DONALD L 868 POTOMAC DRIVE ROCKWALL, TX 75087 HURLEY C I 901 N ALAMO ROAD ROCKWALL, TX 75087 EAGLE SEIKI SALES LTD C/O ELIZABETH BURKS 902 PALO PINTO ST WEATHERFORD, TX 76086

MOMSEN KIMBERLY 903 N ALAMO ROAD ROCKWALL, TX 75087 HAM JOSHUA L 905 N ALAMO ST ROCKWALL, TX 75087 WILLIAMS ALEX RAY &
PATRICIA LWILLIAMS WILKERSON
905 N GOLIAD
ROCKWALL, TX 75087

PEOPLES DOSVILLE 905 N WEST ST ROCKWALL, TX 75087 WILLIAMS ALEX RAY &
PATRICIA LWILLIAMS WILKERSON
906 N ALAMO RD
ROCKWALL, TX 75087

BRIONES RONALD AND THERESA 906 N WEST ROCKWALL, TX 75087

JC GAERLAN LLC 907 NORTH ALAMO ROAD ROCKWALL, TX 75087 DOUBLE T VENTURES LLC 907 N GOLIAD ST ROCKWALL, TX 75087 PIERCE CAROLYN GREEN 908 N ALAMO RD ROCKWALL, TX 75087

MARTINKUS NICOLE 908 N WEST ST ROCKWALL, TX 75087 DICKINSON SHARON 909 N ALAMO ROAD ROCKWALL, TX 75087 MCFADIN SARA TERESA 909 N WEST STREET ROCKWALL, TX 75087 DOUBLE T VENTURES LLC 909 N GOLIAD ROCKWALL, TX 75087 ZAVALA VICTOR V 910 N ALAMO RD ROCKWALL, TX 75087 PERRY RUBY DELL 910 N WEST ST ROCKWALL, TX 75087

WHITE TIMOTHY E 9104 PRIVATE ROAD 2325 TERRELL, TX 75160 LEWIS BEN 911 N ALAMO ROCKWALL, TX 75087 RECSA LLC 911 NORTH GOLIAD ROCKWALL, TX 75087

JONES PAMELA J 912 N ALAMO RD ROCKWALL, TX 75087 WHITE TIMOTHY E 913 N ALAMO RD ROCKWALL, TX 75087 BAXTER JAKE STEPHEN AND CATHERINE ELIZABETH 915 N ALAMO RD ROCKWALL, TX 75087

ADAMS JAMES & DEBBIE 915 N GOLIAD ROCKWALL, TX 75087

BARNETT JOSEPH RODNEY & LADONNA 917 N ALAMO ROCKWALL, TX 75087 917 PROPERTIES LLC 917 N GOLIAD ROCKWALL, TX 75087

VANILLA BEAN PROPERTIES, SERIES 5 LLC 918 N ALAMO ROCKWALL, TX 75087 FARMER BARBARA A 919 N ALAMO RD ROCKWALL, TX 75087 VANDERSLICE R D AND LYNN 919 N GOLIAD ROCKWALL, TX 75087

BELANGER CORKY AND ALFRED 921 NORTH ALAMO ROAD ROCKWALL, TX 75087 BARRY BARBARA 922 N ALAMO RD ROCKWALL, TX 75087 HUDSON SHELI O 923 N ALAMO ROCKWALL, TX 75087

CHAVEZ ENRIQUE 923 N GOLIAD ST ROCKWALL, TX 75087

MONK MARCELLE A LAZARE & PAUL 924 N ALAMO RD ROCKWALL, TX 75087 CRAWFORD JUANITA LIFE ESTATE AND MICHAEL CRAWFORD 925 N ALAMO ROCKWALL, TX 75087

CFPC INVESTMENTS LLC 925 N GOLIAD ROCKWALL, TX 75087 TURNER JASON C AND SUSAN L LIDE 933 GANNON HEIGHTS ROCKWALL, TX 75087 EISAMAN KELLY J 971 GANNON HEIGHTS LANE ROCKWALL, TX 75087

CRAWFORD MICHAEL & MARY 975 N ALAMO RD ROCKWALL, TX 75087 AMERICAN RESIDENTIAL LEASING COMPANY LLC
ATTN: PROPERTY TAX DEPARTMENT 30601
AGOURA ROAD, SUITE 200PT
AGOURA HILLS, CA 91301

STANFORD DRIVE 1252 LAND TRUST
KATHRYN BALL TRUSTEE
P O BOX 1088
ROCKWALL, TX 75087

SAMPLE CRAIG ALLEN AND MISTY MICHELLE P. O. BOX 2094 ROCKWALL, TX 75087 P. O. BOX 109 ROWLETT, TX 75030 CRAWFORD KIMBERLY K & HAROLD E JR
PO BOX 1651
ROCKWALL, TX 75087

CFPC INVESTMENTS LLC PO BOX 1731 MARBLE FALLS, TX 78654 PHILLIPS HUBERT SYVELLE & LOVIE E REV LIV TR LOVIE E PHILLIPS TRUSTEE PO BOX 627 ROCKWALL, TX 75087

OLDEN FREDERICK EINER AND LISA HALSTEAD PO BOX 671288 DALLAS, TX 75367


PARAMOUNT LAURELS LLC PO BOX 786 WYLIE, TX 75098 TRAN KELLY H PO BOX 894578 MILILANI, HI 76789 DELLINGER TRUST
MARVIN L DELLINGER AND ELAINE S DELLINGER
CO-TRUSTEES
PO BOX 906
SOLANA BEACH, CA 92075



## City of Rockwall

Planning & Zoning Department 385 S. Goliad Street Rockwall, Texas 75087 (P): (972) 771-7745 (W): www.rockwall.com The City of Rockwall GIS maps are continually under development and therefore subject to change without notice. While we endeavor to provide timely and accurate information, we make no guarantees. The City of Rockwall makes no warranty, express or implied, including warranties of merchantability and fitness for a particular purpose. Use of the information is the sole responsibility of the user.





Case Number: Z2020-057

Case Name: Zoning Change from PD-41 & SF-10

to PD-41

Case Type: Zoning

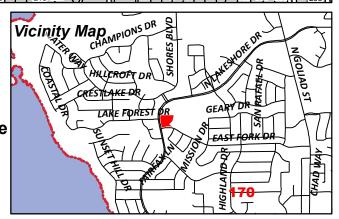
Zoning: PD-41 & SF-10

Case Address: NEC of E. Fork Drive and N. Lakeshore

**Drive** 

Date Created: 12/19/2020

For Questions on this Case Call (972) 771-7745



Property Owner and/or Resident of the City of Rockwall:

You are hereby notified that the City of Rockwall Planning and Zoning Commission and City Council will consider the following application:

## Case No. Z2020-057: Zoning Change from SF-10 to PD-41

Hold a public hearing to discuss and consider a request by Doug Galloway of Viaduct Development on behalf of GotRocks Properties, LLC for the approval of a <u>Zoning Change</u> superseding <u>Specific Use Permit No. 57</u> (S-57; Ordinance No. 08-39) and changing the zoning from a Single-Family 10 (SF-10) District to Planned Development District 41 (PD-41) for General Retail (GR) District land uses on a 2.96-acre parcel of land identified as Lot 1, Block A North Lake Shore Daycare Addition, City of Rockwall, Rockwall County, Texas, zoned Planned Development District 41 (PD-41) for Park/Greenbelt land uses and Single-Family 10 (SF-10) District, addressed as 1940 N. Lakeshore Road, and take any action necessary.

For the purpose of considering the effects of such a request, the Planning and Zoning Commission will hold a public hearing on <u>Tuesday, January 19, 2021 at 6:00 PM</u>, and the City Council will hold a public hearing on <u>Tuesday, January 19, 2021 at 6:00 PM</u>. These hearings will be held in the City Council Chambers at City Hall, 385 S. Goliad Street.

As an interested property owner, you are invited to attend these meetings. If you prefer to express your thoughts in writing please return the form to:

## Ryan Miller

Rockwall Planning and Zoning Dept. 385 S. Goliad Street Rockwall. TX 75087

You may also email your comments to the Planning Department at planning@rockwall.com. If you choose to email the Planning Department please include your name and address for identification purposes.

Your comments must be received by <u>Tuesday, January 19, 2021 at 4:00 PM</u> to ensure they are included in the information provided to the City Council.

USE THIS QR CODE TO GO DIRECTLY

TO THE WEBSITE

Sincerely,

Ryan Miller, AICP Director of Planning & Zoning

MORE INFORMATION ON THIS CASE CAN BE FOLIND AT: https://sites.google.com/site/rockwallplanning/development/development-cases

MORE INFORMATION ON THIS CASE CAN BE FOUND AT. https://sites.google.com/site/rockwaiipianning/development-cases
PLEASE RETURN THE BELOW FORM
Case No. Z2020-057: Zoning Change from SF-10 to PD-41
Please place a check mark on the appropriate line below:
☐ I am in favor of the request for the reasons listed below.
☐ I am opposed to the request for the reasons listed below.
Name:
Address:

Tex. Loc. Gov. Code, Sec. 211.006 (d) If a proposed change to a regulation or boundary is protested in accordance with this subsection, the proposed change must receive, in order to take effect, the affirmative vote of at least three-fourths of all members of the governing body. The protest must be written and signed by the owners of at least 20 percent of either: (1) the area of the lots or land covered by the proposed change; or (2) the area of the lots or land immediately adjoining the area covered by the proposed change and extending 200 feet from that area.

PLEASE SEE LOCATION MAP OF SUBJECT PROPERTY ON THE BACK OF THIS NOTICE

Case No. Z2020-057: Zoning Change from SF-10 to PD-41

Please place a check mark on the appropriate line below:

☐ I am in favor of the request for the reasons listed below.

am opposed to the request for the reasons listed below.

WE HEED REENIL DOUND TOWN

Name:

Address:

Tex. Loc. Gov. C order to take effe percent of either: change and exter

Alvio Estrada 748 Monterey Dr Rockwall, TX 75087-6639

undary is protested in accordance with this subsection, the proposed change must receive, in of the governing body. The protest must be written and signed by the owners of at least 20 s; or (2) the area of the lots or land immediately adjoining the area covered by the proposed

PLEASE SEE LOCATION MAP OF SUBJECT PROPERTY ON THE BACK OF THIS NOTICE

CITY OF ROCKWALL ◆ PLANNING AND ZONING DEPARTMENT ◆ 385 S. GOLIAD STREET ◆ ROCKWALL, TEXAS 75087 ◆ P: (972) 771-7745 ◆ E: PLANNING@ROCKWALL.COM

Case No. Z2020-057: Zoning Change from SF-10 to PD-41
Please place a check mark on the appropriate line below:
am in favor of the request for the reasons listed below.
I am opposed to the request for the reasons listed below.
Adding Refail in the middle of Single Family Homes will "heirt"-"Lower" the value of Homes around +
Note: City should buy the Lord & make it a "Park" Name: Debra & GARRY FREEDWAN
Name: Debra & GARM FREEDWAN
Address: 1404 Willow Lane

PLEASE SEE LOCATION MAP OF SUBJECT PROPERTY ON THE BACK OF THIS NOTICE

Case No. Z2020-057: Zoning Change from SF-10 to PD-41
Please place a check mark on the appropriate line below:
☐ I am in favor of the request for the reasons listed below.
I am opposed to the request for the reasons listed below.
The not want more businesses or anothers other than angle farming development within the established angle farming developed areas of our city.
Name: Janelle Steinberg
Address: 318 Shepards Will Or Pockwall TX 75097

PLEASE SEE LOCATION MAP OF SUBJECT PROPERTY ON THE BACK OF THIS NOTICE

CITY OF ROCKWALL ● PLANNING AND ZONING DEPARTMENT ● 385 S. GOLIAD STREET ● ROCKWALL, TEXAS 75087 ● P: (972) 771-7745 ● E: PLANNING@ROCKWALL.COM

PLEASE RETURN THE BELOW FORM
Case No. Z2020-057: Zoning Change from SF-10 to PD-41
Please place a check mark on the appropriate line below:
☐ I am in favor of the request for the reasons listed below.
Privacy Dis Ruption to Nieghborhood i Damage to Lakeshore ect.  Loss of trees, This area Residential Not Commercial want to keep Residential Zone  Name: John Hudgins
Commercial want to keep residential
Name: John Hudgins No benefit to nomeowners  Address: 1020 Hillcrest Circle, Rockwall 75087

PLEASE SEE LOCATION MAP OF SUBJECT PROPERTY ON THE BACK OF THIS NOTICE

Case No. Z2020-057: Zoning Change from SF-10 to PD-41 Please place a check mark on the appropriate line below: ☐ I am in favor of the request for the reasons listed below. am opposed to the request for the reasons listed below. order to take effect, the affirmative vote of at least three-fourths of all members of the governing body. The protest must be written and signed by the owners of at least 20 percent of either: (1) the area of the lots or land covered by the proposed change; or (2) the area of the lots of land immediately adjoining the area covered by the proposed ING DEPAR†MENT ● 385 S. GOLIAD STREET ● ROCKWALL, TEXAS 75087 ● P: (972) 771-7745 ● E: PLANNING@ROCKWALL.COM

Case No. Z2020-057: Zoning Change from SF-10 to PD-41
Please place a check mark on the appropriate line below:
☐ I am in favor of the request for the reasons listed below.
💹 I am opposed to the request for the reasons listed below.
WE SO NOT NEED RETAIL AND/OR OFFICE USES, IN AN AREA THAT 15 99% RESIDENTIAL (SINGLE FAMILY RESIDENTIAL). I AM STRENGLY AGAINST THIS ZONING CHANGE.
Name: MARK FLYNT
Address: 674 PRINCETON WAY, ROCKWALL, TX 75087
Tex. Loc. Gov. Code, Sec. 211.006 (d) If a proposed change to a regulation or boundary is protested in accordance with this subsection, the proposed change must receive, order to take effect, the affirmative vote of at least three-fourths of all members of the governing body. The protest must be written and signed by the owners of at least three-fourths of all members of the governing body.

in 20 percent of either: (1) the area of the lots or land covered by the proposed change; or (2) the area of the lots or land immediately adjoining the area covered by the proposed change and extending 200 feet from that area.

PLEASE SEE LOCATION MAP OF SUBJECT PROPERTY ON THE BACK OF THIS NOTICE

CITY OF ROCKWALL ● PLANNING AND ZONING DEPARTMENT ● 385 S. GOLIAD STREET ● ROCKWALL, TEXAS 75087 ● P: (972) 771-7745 ● E: PLANNING@ROCKWALL.COM

Case No. Z2020-057: Zoning Change from SF-10 to PD-41
Please place a check mark on the appropriate line below:
☐ I am in favor of the request for the reasons listed below.
I am opposed to the request for the reasons listed below.
Do not want apartments in my neighborhood or the traffic and congestion they would bring.
Name: Peggy Greenlee Address: 308 Shepards Hill Drive 75087

PLEASE SEE LOCATION MAP OF SUBJECT PROPERTY ON THE BACK OF THIS NOTICE

CITY OF ROCKWALL ● PLANNING AND ZONING DEPARTMENT ● 385 S. GOLIAD STREET ● ROCKWALL, TEXAS 75087 ● P: (972) 771-7745 ● E: PLANNING@ROCKWALL.COM

Case No. Z2020-057: Zoning Change from SF-10 to PD-41
Please place a check mark on the appropriate line below:
am in favor of the request for the reasons listed below.
am opposed to the request for the reasons listed below.
NO NO MORE SRIP SHOPPING / RETAIL
IN ROYCUALL STEK OF LOOKENG THAT
Name: TYPE BLOCK JOSHUA HAM
Address: 512 HICHLEW LN. ROGILWALL, TX 75087

PLEASE SEE LOCATION MAP OF SUBJECT PROPERTY ON THE BACK OF THIS NOTICE

CITY OF ROCKWALL ◆ PLANNING AND ZONING DEPARTMENT ◆ 385 S. GOLIAD STREET ◆ ROCKWALL, TEXAS 75087 ◆ P: (972) 771-7745 ◆ E: PLANNING@ROCKWALL.COM

Case No. Z2020-057: Zoning Change from SF-10 to PD-41  Please place a check mark on the appropriate line below:  I am in favor of the request for the reasons listed below.  The am opposed to the request for the reasons listed below.
we do not need Another Strip Shopping Center.
Name: M. Don + Kelly Ham  Address: S12 Highview Lave Radwall TX 15087

PLEASE SEE LOCATION MAP OF SUBJECT PROPERTY ON THE BACK OF THIS NOTICE

I com in forcer of the manual factles are

Case No. Z2020-057: Zoning Change from SF-10 to PD-41

Please place a c	heck mark on the	e appropriate	line below:
------------------	------------------	---------------	-------------

Tail in lavor of the request for the reasons listed below.
I am opposed to the request for the reasons listed below. and our area has already to much truffic to
· P. 11
Take Short drive goes right by my home at 1680 Parkliear Dr. and the
Lake Shore drive goes right by my home at 1680 Park View Dr. and the taffic is bad, but it has become a steady stream of racing cars at much hours in the morning and of ternion as people going to and from work use Lake Shore as a sportant to 205 and Quil hun and speed limits are
I We will be started to the start of theiring care in function
hours in the morning and of ternoon as peoble going to and from work
J. h. M.
use reservore as a sportant to 205 and and hun and speed limits are

1680 Park View Dr. 75087

uless. 1686 ParVIV lew Wh. 15087

Tex. Loc. Gov. Code, Sec. 211.006 (d) If a proposed change to a regulation or boundary is protested in accordance with this subsection, the proposed change must receive, in order to take effect, the affirmative vote of at least three-fourths of all members of the governing body. The protest must be written and signed by the owners of at least 20 percent of either: (1) the area of the lots or land covered by the proposed change; or (2) the area of the lots or land immediately adjoining the area covered by the proposed change and extending 200 feet from that area. Next obscioused and impressed and extending 200 feet from that area. Next obscioused and impressed and extending 200 feet from that area. Please see to cartion MAP OF SIBJECT PROPERTY ON THE BACK OF THIS NOTICE.

On Jahr Phore is increasing to the may and more commercial building will only

CITY OF ROCKWALL BLANNING AND ZONING DEPARTMENT . 385 & GOLIAD STREET . ROCKWALL, TEXAS 75087 . P: (972) 771-7745 . E: PLANNING@ROCKWALL.COM

Make that worse. It is high dious to try to get another street already

Plus don't makeit worse. We moved here sixteen years igo to live in

a queter neighborhood, but it has now become to busy.

Case No. Z2020-057: Zoning Change from SF-10 to PD-41

Please place a check mark on the appropriate line below:

- ☐ I am in favor of the request for the reasons listed below.
- am opposed to the request for the reasons listed below.

Near our residential neighborhood, we don't need more:

- commercial development (e.g. strip shopping, apartments)

- traffic (e.g. noise, congestion, safety of fun elementary school'shibben)

why remove SF-10 from the whole Preserve? What is hidden agenda?

Name: John Mark and Barbara Young

Address: 1100 Aspen Ct., Rockwall, TX 75087

Tex. Loc. Gov. Code, Sec. 211.006 (d) If a proposed change to a regulation or boundary is protested in accordance with this subsection, the proposed change must receive, in order to take effect, the affirmative vote of at least three-fourths of all members of the governing body. The protest must be written and signed by the owners of at least 20 percent of either: (1) the area of the lots or land covered by the proposed change; or (2) the area of the lots or land immediately adjoining the area covered by the proposed change and extending 200 feet from that area.

PLEASE SEE LOCATION MAP OF SUBJECT PROPERTY ON THE BACK OF THIS NOTICE

CITY OF ROCKWALL ◆ PLANNING AND ZONING DEPARTMENT ◆ 385 S. GOLIAD STREET ◆ ROCKWALL, TEXAS 75087 ◆ P: (972) 771-7745 ◆ E: PLANNING@ROCKWALL.COM

Case I	No. Z2020-057: Zoning Change from SF-10 to PD-41	
Please	e place a check mark on the appropriate line below:	
□lar	m in favor of the request for the reasons listed below.	
<b>☑</b> I ar	m opposed to the request for the reasons listed below.	
N Add	East Fork is a four lane road that reduces to two lanes when it intersects Goliad. Additional retail on Lakeshore Drive will increase traffic on East Fork. The remedy for this would be a traffic light at the Goliad intersection and completion of the East Fork four lane expansion to Goliad.  Tony Acuna Jr.	se t
Tex orde perc	1264 Stanford Drive, Rockwall, TX 75087	re, in st 20 osed
change	and extending 200 feet from that area.	
	PLEASE SEE LOCATION MAP OF SUBJECT PROPERTY ON THE BACK OF THIS NOTICE	

CITY OF ROCKWALL ● PLANNING AND ZONING DEPARTMENT ● 385 S. GOLIAD STREET ● ROCKWALL, TEXAS 75087 ● P: (972) 771-7745 ● E: PLANNING@ROCKWALL.COM

Case No. 2	Z2020-057: Zoning Change from SF-10 to PD-41	
Please pla	ace a check mark on the appropriate line below:	
] I am in	favor of the request for the reasons listed below.	
🕻 I am op	oposed to the request for the reasons listed below.	
Name:	Charlotte D. PElanden	
Address:	Charlotte D. PElander 511 Wildwood Ln. Rockwall	TX. 15087

Tex. Loc. Gov. Code, Sec. 211.006 (d) If a proposed change to a regulation or boundary is protested in accordance with this subsection, the proposed change must receive, in order to take effect, the affirmative vote of at least three-fourths of all members of the governing body. The protest must be written and signed by the owners of at least 20 percent of either: (1) the area of the lots or land covered by the proposed change; or (2) the area of the lots or land immediately adjoining the area covered by the proposed change and extending 200 feet from that area.

PLEASE SEE LOCATION MAP OF SUBJECT PROPERTY ON THE BACK OF THIS NOTICE

CITY OF ROCKWALL ● PLANNING AND ZONING DEPARTMENT ● 385 S. GOLIAD STREET ● ROCKWALL, TEXAS 75087 ● P: (972) 771-7745 ● E: PLANNING@ROCKWALL.COM

Case No. Z2020-057: Zoning Change from SF-10 to PD-41	
Please place a check mark on the appropriate line below:	
☐ I am in favor of the request for the reasons listed below.	
am opposed to the request for the reasons listed below.	
Negative impact on property values for peoperties to or in the vaccinity of subject property	adjacent
Name: Kimberlyn B+CAROLYN M. Stewart	
Address: 672 ST JOHNS PL ROCKWALL 75087-6011	

Tex. Loc. Gov. Code, Sec. 211.006 (d) If a proposed change to a regulation or boundary is protested in accordance with this subsection, the proposed change must receive, in order to take effect, the affirmative vote of at least three-fourths of all members of the governing body. The protest must be written and signed by the owners of at least 20 percent of either: (1) the area of the lots or land covered by the proposed change; or (2) the area of the lots or land immediately adjoining the area covered by the proposed change and extending 200 feet from that area.

PLEASE SEE LOCATION MAP OF SUBJECT PROPERTY ON THE BACK OF THIS NOTICE

CITY OF ROCKWALL ● PLANNING AND ZONING DEPARTMENT ● 385 S. GOLIAD STREET ● ROCKWALL, TEXAS 75087 ● P: (972) 771-7745 ● E: PLANNING@ROCKWALL, COM

#### Case No. Z2020-057: Zoning Change from SF-10 to PD-41

#### Please place a check mark on the appropriate line below:

I am in favor of the request for the reasons listed below.

I am opposed to the request for the reasons listed below.

I Increused traftic on an already conjected (ross street (Lahoshore / East Fork)

2) Property value erosion - any office over 1 story 15 an eyesore in this

residential avea

3) Safrety - More activity/cars in parking lot is a danger to daycare attended

Susan Thomas

Address: 703 Cornell Drive, Rochwall TX 75087

Tex. Loc. Gov. Code, Sec. 211.006 (d) If a proposed change to a regulation or boundary is protested in accordance with this subsection, the proposed change must receive, in order to take effect, the affirmative vote of at least three-fourths of all members of the governing body. The protest must be written and signed by the owners of at least 20 percent of either: (1) the area of the lots or land covered by the proposed change; or (2) the area of the lots or land immediately adjoining the area covered by the proposed change and extending 200 feet from that area.

#### PLEASE SEE LOCATION MAP OF SUBJECT PROPERTY ON THE BACK OF THIS NOTICE

CITY OF ROCKWALL ● PLANNING AND ZONING DEPARTMENT ● 385 S. GOLIAD STREET ● ROCKWALL, TEXAS 75087 ● P: (972) 771-7745 ● E: PLANNING@ROCKWALL.COM

### 1715 BAYHILL DRIVE (HILLCREST SHORES) - WITHIN THE NOTIFICATION AREA OF PD-41

### Miller, Ryan

From:

Sent: Monday, December 28, 2020 5:26 PM

To: Planning

**Subject:** Case No Z2020-057: Zoning Change from SF-10 tp PD-41

Michelle Bastidas & Mark Repman - home owners @ 1715 BayHill Drive Rockwall Texas

Both vote NO. We are opposed to the zoning change.

Reason: We do not support this zoning change as we do not want any more retail establishments encroaching on our neighborhood.

Thank you,

Michel & Mark

This email was scanned by Bitdefender

CAUTION: This email originated from outside of the organization. Do not click links or open attachments unless you recognize the sender and know the content is safe.

#### 1102 ASPEN COURT (PINNACLE, PHASE 1) - WITHIN THE NOTIFICATION AREA OF PD-41

### Miller, Ryan

From: peg@pegpannellsmith.com
Sent: Sunday, January 3, 2021 3:34 PM

To: Planning

Subject: Z2020-057 Zoning Change from SF-10 to PD-41 - 1940 N Lakeshore Dr - Comments

Please consider this email my official response to the above zoning change matter...

Peg Pannell Smith 1102 Aspen Court Rockwall TX 75087

I personally do not have an objection to this IF AT&T would be required to add an additional cell phone tower in this area.

Multitudes of us along Lakeshore area must use a Microcell to get phone service. AT&T performed a survey of all the microcells in this area with red dots for each microcell... looked like the measles on paper.

My home is positioned in between the two existing cell phone towers just far enough away to not obtain coverage from either one of them. I was told when more development comes to justify a third, they would do so.

And, now, I hear microcell's are no longer being installed so when they go out, we won't have any phone service. When the microcell goes out temporarily, nothing works. As it is, when workmen and guests arrive at my house, they cannot get a signal. Everyone has to walk outside and get away from my house. I had better coverage living in Old Town in a nearly 100 year old house than the Pinnacle subdivision.

With new development, I am hopeful this could be rectified because those new businesses would need cell phone service and may just be lying in the same no-cell zone crack as me.

I believe it's worth looking into and the developer certainly needs to know. Thanks.

TEXAS LAW REQUIRES ALL LICENSE HOLDERS TO PROVIDE THE INFORMATION ABOUT BROKERAGE SERVICES FORM TO PROSPECTIVE CLIENTS

Best regards, Peg

#### PEGPANNELLSMITH, CCIM

CCIM, REALTOR®, RSPS, GRI, SRS TOP PRODUCER

**CONSUMER PROTECTION NOTICE** 

## **PEGPANNELLSMITH GROUP**

#### COMMERCIAL REAL ESTATE SALES & LEASING

3018 Ridge Road, #130 | Rockwall Texas 75032

peg@pegpannellsmith.com | pegpannellsmith.com

CELL 972.489.0788 OFC 972.772.1579 FAX 972.771.7493



COMMERCIAL TO THE CORE"

#### **NRT**

©2015 Coldwell Banker Real Estate LLC, dba Coldwell Banker Commercial Affiliates. All Rights Reserved. Coldwell Banker Real Estate LLC, dba Coldwell Banker Commercial Affiliates fully supports the principles of the Equal Opportunity Act. Each Office is Independently Owned and Operated. Coldwell Banker Commercial and the Coldwell Banker Commercial Logo are registered service marks owned by Coldwell Banker Real Estate LLC, dba Coldwell Banker Commercial Affiliates.

"The information in this electronic mail message is the sender's confidential business and may be legally privileged. It is intended solely for the addressee(s). Access to this internet electronic mail message by anyone else is unauthorized. If you are not the intended recipient, any disclosure, copying, distribution or any action taken or omitted to be taken in reliance on it is prohibited and may be unlawful."

"The sender believes that this E-mail and any attachments were free of any virus, worm, Trojan horse, and/or malicious code when sent. This message and its attachments could have been infected during transmission. By reading the message and opening any attachments, the recipient accepts full responsibility for taking protective and remedial action about viruses and other defects. The sender's company is not liable for any loss or damage arising in any way from this message or its

"Nothing in this email shall be deemed to create a binding contract to purchase/sell real estate. The sender of this email does not have the authority to bind a buyer or seller to a contract via written or verbal communications including, but not limited to, email communications."

This email was scanned by Bitdefender

CAUTION: This email originated from outside of the organization. Do not click links or open attachments unless you recognize the sender and know the content is safe.

#### 2045 HILLCROFT DRIVE (HILLSIDE, PH 2) - OUTSIDE OF NOTIFICATION AREA OF PD-41

### Miller, Ryan

From: kimlex woodul <kimlexbills@gmail.com>
Sent: Thursday, January 7, 2021 11:35 AM

To: Miller, Ryan

**Subject:** Ref zoning number Z2020-057 and P2020-052.

Follow Up Flag: Follow Up Flag Status: Follow Up

#### HI Ryan -

On behalf of my friends and neighbors in The Shores, I would like to voice my opinion on the planning & zoning change that is perhaps underway in area. We strongly feel that this should be left as a green space. Other than Squabble Creek (which is frequently washed out from drainage from over development in this area already), this is literally the ONLY green space on all of Lakeshore Drive. Rockwall a a BEAUTIFUL Lakeside community - and we are destroying its beauty popping up developments in every square inch of the town. There has to be some margin remaining to keep its natural beauty.

We absolutely do not need another office building, medical building. At the corner of Goliad and Lakeshore - there are vacant buildings in place there without tenants already. Please consider this when discussing at the P&Z meeting coming up 1/12.

Thank you,

Kim & Lex Woodul

This email was scanned by Bitdefender

CAUTION: This email originated from outside of the organization. Do not click links or open attachments unless you recognize the sender and know the content is safe.

#### 1970 LAKE FOREST DRIVE (HILLCREST SHORES, PH 3) - OUTSIDE OF NOTIFICATION AREA OF PD-41

### Miller, Ryan

From: Shawn Menefee <scmenefee@outlook.com>

Sent: Thursday, January 7, 2021 8:34 AM

To: Miller, Ryan

Subject: Zoning number Z2020-057 and P2020-052

Follow Up Flag: Follow up Flag Status: Flagged

Ryan,

I would like to express concerns for the proposed zoning changes on N Lakeshore Drive (Zoning number Z2020-057 and P2020-052).

As a newer resident to Rockwall, I'm excited to see economic progress and businesses expanding in our local community. However, in this situation, I call the appropriateness of the location in question. Besides the aesthetic reasons and loss of greenbelt land, my concern is with the additional traffic that will be generated in a clearly "residential" area.

I reside at 1970 Lake Forest and obviously frequent the intersection of Lakeshore / Lake Forest several times a day. The addition of the Day Care center has brought additional traffic and challenges navigating that intersection. Adding additional retail/commercial traffic will further compound this.

I will be unable to attend the January 12th meeting. Please take these concerns into consideration.

Sincerely,

Shawn Menefee 1970 Lake Forest Rockwall, TX 75087 316-208-6725

This email was scanned by Bitdefender

CAUTION: This email originated from outside of the organization. Do not click links or open attachments unless you recognize the sender and know the content is safe.

# Zoning & Specific Use Permit Input Form

Case Number *  Please provide the Case Reference Number of the Zoning or Specific Use Permit (SUP) request that you are providing input on (Example: Z2019-001).  Z2020-057
Please place a check mark on the appropriate line below: *  I am in favor of the request.  I am in opposition to the request.
Please provide any additional information concerning your support or opposition to the request.  Build business in downtown Rockwall vs in a residential neighborhood!!!
Respondent Information Please provide your information.
First Name * Steve
Last Name * Swinford
192

Address * 2040 Lake Forest Drive	
City * Rockwall	
State *  TX	
Zip Code * 75087-3346	
Email Address * swinfordfam3@yahoo.com	
Phone Number 214-673-9325	

Please check all that apply: *
✓ I live nearby the proposed Zoning or Specific Use Permit (SUP) request.
I work nearby the proposed Zoning or Specific Use Permit (SUP) request.
I own property nearby the proposed Zoning or Specific Use Permit (SUP) request.
I own a business nearby the proposed Zoning or Specific Use Permit (SUP) request.
Other:
How did you hear about this Zoning or Specific Use Permit (SUP) request? *
I received a property owner notification in the mail.
I read about the request on the City's website.
I saw a zoning sign on the property.
I read about the request in the Rockwall Herald Banner.
My neighbors told me about the request.
Other: HOA email

This content is neither created nor endorsed by Google.

Google Forms

1675 LAKE BROOK CIRCLE (HILLCREST SHORE, PH 3) - WITHIN THE NOTIFICATION AREA OF PD-41

# Zoning & Specific Use Permit Input Form

Case	Number *
	provide the Case Reference Number of the Zoning or Specific Use Permit (SUP) request that you are providing input ample: Z2019-001).
Z2020	0-057
Pleas	e place a check mark on the appropriate line below: *
	am in favor of the request.
<b>✓</b> 1	am in opposition to the request.
	se provide any additional information concerning your support or opposition to the
requ	
for fa	o not agree with making that corner into business friendly. We would like to keep it trees or even just milies. There is businesses not even a mile down each direction. We can travel a little more for ever is gonna be put there.
Resn	ondent Information
11.50	e provide your information.
First	Name *
Megh	

Last Name *	
Harris	
Address *	
1675 lake brook circle	
City *	
Rockwall	
State *	
TX	
Zip Code *	
75087	
Email Address *	
msmeghan@aol.com	
Phone Number	
214-906-2477	

Please check all that apply: *		
<ul> <li>✓ I live nearby the proposed Zoning or Specific Use Permit (SUP) request.</li> <li>☐ I work nearby the proposed Zoning or Specific Use Permit (SUP) request.</li> <li>☐ I own property nearby the proposed Zoning or Specific Use Permit (SUP) request.</li> <li>☐ I own a business nearby the proposed Zoning or Specific Use Permit (SUP) request.</li> </ul>		
Other:		
How did you hear about this Zoning or Specific Use Permit (SUP) request? *  O I received a property owner notification in the mail.		
I read about the request on the City's website.  I saw a zoning sign on the property.  I read about the request in the Rockwall Herald Banner.		
My neighbors told me about the request.  Other:		

This content is neither created nor endorsed by Google.

# Zoning & Specific Use Permit Input Form

Case Number *		
Please provide the Case Reference Number of the Zoning or Specific Use Permit (SUP) request that you are providing input on (Example: Z2019-001).		
Z2020-057		
Please place a check mark on the appropriate line	e below: *	
I am in favor of the request.		
I am in opposition to the request.		

Please provide any additional information concerning your support or opposition to the request.

We do not want medical offices and or retail offices built near our entrance/home and or in our proximety. The day care was a shock and we were told when we bought our home it would be homes, not a commercial area. We do not want more traffic and especially in front of our entrance. Not only will these offices and or buildings look out of place, but we feel it will devalue/depreciate our home we have lived in for over 15 years (if not presently then in the future). Completely against this decision to build yet another eyesore and destroy our beautiful neighborhood. We enjoy the scenery we have from our home and do not want to see a building from our front lawn. Also, enjoy the nice and quite neighborhood we have and do not want to hear additional noise and traffic that this would create. We have a mini hospital less than 1 mile away from our home and do not need whatever is proposed in front of our entrance. Completely against.

### Respondent Information

Please provide your information.

First Name *
Harry and Jeri
Last Name *
Uland
Address *
1740 Lake Forest Drive
City *
Rockwall
State *
TX
Zip Code *
75087
Email Address *
hjuland@sbcglobal.net

Phone Number
469-698-0777
Please check all that apply: *
✓ I live nearby the proposed Zoning or Specific Use Permit (SUP) request.
I work nearby the proposed Zoning or Specific Use Permit (SUP) request.
I own property nearby the proposed Zoning or Specific Use Permit (SUP) request.
I own a business nearby the proposed Zoning or Specific Use Permit (SUP) request.
Other:
How did you hear about this Zoning or Specific Use Permit (SUP) request? *
I received a property owner notification in the mail.
I read about the request on the City's website.
I saw a zoning sign on the property.
I read about the request in the Rockwall Herald Banner.
My neighbors told me about the request.
Other:

This content is neither created nor endorsed by Google.



# Zoning & Specific Use Permit Input Form

Case Number *	
Please provide the Case Reference Number of the Zoning or Specific Use Permit (SUP) request that you (Example: Z2019-001).	ou are providing input
Z2020-057	
Please place a check mark on the appropriate line below: *	
I am in favor of the request.	
I am in opposition to the request.	
Please provide any additional information concerning your support or oppositi request.	on to the
There is no need for more businesses in this residential neighborhood. The addition of but a threat to our property value, as well as the safety of our children who walk to and from a property in question. The significant increase in traffic on this road over the past few year of homes north of this area in rockwall, as well as the disregard for the speed limit on Lak concern to those of us who live along this street. There are plenty of other locations in rockwelloped for something other than SF residencies including multiple properties along 20 or lease.	school past this is with the addition eshore Dr is of ckwall that can be
Respondent Information Please provide your information.	

First Name *
Amy
Last Name *
Kollehner
Address *
1670 Lake Brook Cir
City *
Rockwall
TOOK WILL
State *
TX
Zip Code *
75087
Email Address *
Email Address *
amykollehner@gmail.com

Phone Number
832-454-2404
Please check all that apply: *
I live nearby the proposed Zoning or Specific Use Permit (SUP) request.
I work nearby the proposed Zoning or Specific Use Permit (SUP) request.
I own property nearby the proposed Zoning or Specific Use Permit (SUP) request.
I own a business nearby the proposed Zoning or Specific Use Permit (SUP) request.
Other:
How did you hear about this Zoning or Specific Use Permit (SUP) request? *
I received a property owner notification in the mail.
I read about the request on the City's website.
I saw a zoning sign on the property.
I read about the request in the Rockwall Herald Banner.
My neighbors told me about the request.
Other:

This content is neither created nor endorsed by Google.

Google Forms

# Zoning & Specific Use Permit Input Form

Case Numb	per*
	the Case Reference Number of the Zoning or Specific Use Permit (SUP) request that you are providing input
Z2020-057	
Please nlac	e a check mark on the appropriate line below: *
icuse piae	e a check mark on the appropriate line below.
l am in f	avor of the request.
🛂 I am in d	opposition to the request.
Please prov request.	ide any additional information concerning your support or opposition to the
We do not wa	ant any more traffic near our development or grade school since children do walk to and from
scrioor.	
• • • • • • • • • • • • • • • • • • • •	t Information
Please provide	your information.
First Name	*
Andrea	

Last Name *
Andes Spilsbury
Address *
1170 Waterwood Circle
City *
Rockwall
State *
TX
Zip Code *
75087
Email Address *
andrea.andes@gmail.com
Phone Number
310-704-5095

Please check all that apply: *
I live nearby the proposed Zoning or Specific Use Permit (SUP) request.
I work nearby the proposed Zoning or Specific Use Permit (SUP) request.
I own property nearby the proposed Zoning or Specific Use Permit (SUP) request.
I own a business nearby the proposed Zoning or Specific Use Permit (SUP) request.
Other:
How did you hear about this Zoning or Specific Use Permit (SUP) request? *
I received a property owner notification in the mail.
I read about the request on the City's website.
I saw a zoning sign on the property.
I read about the request in the Rockwall Herald Banner.
My neighbors told me about the request.

This content is neither created nor endorsed by Google.

Google Forms

#### Gamez, Angelica

From: Roshan Philip <roshan.drmc@gmail.com>
Sent: Monday, January 11, 2021 8:34 AM

To: Planning

Subject: Comments on Case No Z2020-057: Zoning Change from SF-10 to PD-41

Hi,

My name is Roshan Philip, property owner (along with my wife Jissy R Philip) of 722 Belfort Dr, Rockwall, TX 75087. Re: the subject line above, I am opposed to the request to change this single family district to a planned development district for general retail. Looking at the infrastructure data, the density of population currently within this zone and the proximity of schools in the zone; the infrastructure does NOT exist to support a retail expansion. Furthermore, as a resident who moved to Rockwall 5 years ago, the objective was to raise a family in an environment that is free from the hustle and bustle that is commonplace when living close/in a retail environment. Please consider this request to NOT approve the zoning change. Thank You.

Best Regards Roshan

This email was scanned by Bitdefender

CAUTION: This email originated from outside of the organization. Do not click links or open attachments unless you recognize the sender and know the content is safe.

1



1.5.21

City of Rockwall Planning & Development

#### **Zoning Application Z2020-057 - 1st Comment Response Letter**

Lakeshore Office Building

Mr Miller.

In response to the comments received on 12.22.20 please find the attached updated site plan, as well as exhibit outlining our project in further detail. We are under contract to develop this site for Dr Eva, who currently offices on 205 just north of downtown Rockwall. The second lot (adjoining building) sole use will be an office or medical office building.

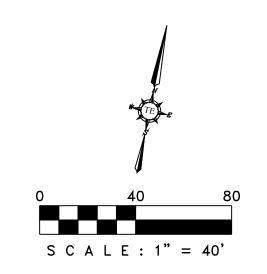
As we outlined previously, when we purchased the property there were two platted lots, one for the daycare with a SUP in place in PD-41, the other was R-12 outside of PD-41, which we graded and created the pad sites.

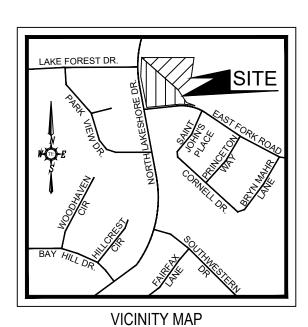
We have also agreed to limit the ordinance language to the uses live outlined in this letter, office and medical office.

Lastly, as part of the comments provided we have updated our parking calculations conforming to office and medical use, as such we will be creating a shared parking agreement for 3 parking spaces and will be submitting that with out plat re-submittal.

Sincerely,

Doug Galloway Managing Partner doug@viaductdev.com 512.698.9494





LEGEND	
UTILITY EASEMENT	U.E.
SANITARY SEWER EASEMNET	S.S.E.
DETENTION & DRAINAGE EASEMENT	D.D.E.
WATERLINE EASEMENT	W.E.
VISIBILITY EASEMENT	V.E.
SIDEWALK EASEMENT	S.E.
ELECTRICAL EASEMENT	E.E.
CLEAN OUT	C.O.
GAS METER	GM
ELECTRICAL VAULT	EV
LIGHT POLE	LP
TRAFFIC SIGN	TS
ELECTRICAL TRANSFORMER	ET
FIRE HYDRANT	FH
SANITARY SEWER MANHOLE	SSMH
STORM SEWER MANHOLE	STMMH
BUILDING SET BACK	B.S.
LANDSCAPE BUFFER	L.B.
PRESSURE REDUCING VALVE	PRV
FIRE DEPARTMENT CONNECTION	F.D.C.
SCREENING WALL &	S.W.L.E.
LANDSCAPE ESAEMENT	
BARRIER FREE RAMP	BFR
VISIBILITY EASEMENT	V.E.
VISIBILITY CLIP	

	LEOEND
	LEGEND
	PROPERTY LINE
WATER W	EXISTING WATER LANE
12" WATER W	PROPOSED WATER LINE
S S	EX.SANITARY SEWER LINE
PROP. 8" S.S. S ———————————————————————————————	PROP. SANITARY SEWER LINE
<del></del>	PROPOSED STORM SEWER
<b>−</b> ↓FH	PROPOSED FIRE HYDRANT
∞F.D.C.	PROPOSED FIRE CONNECTION
8	PROPOSED WATER METERS
4	PROPOSED BACK FLOW PREVENTER
P.S.&V.E.	PEDESTERIAN SIGNT & VISIBILITY EASEMENT
U.E.	UTILITY EASEMENT
W.E.	WATER EASEMENT
S.S.E.	SANITARY SEWER EASEMENT
D.E.	DRAINAGE EASEMENT
F.A.W.E.	FIRE LANE, PUBLIC ACCESS & WATER EASEMENT
V.E.	VISIBILITY EASEMENT
	PROPOSED FIRE LANE
B.S.	FRONT SET BACK
— <u>L.S.</u> —	LANDSCAPE SET BACK
	BARRIER FREE RAMP
21"RCP X	EXISTING STORM SEWER
	EXISTING PAVEMENT/CURB
SSMH	EXISTING SEWER MANHOLE
<b>a b b</b>	PROPOSED HANDICAP PARKING SPACE
ø PP	EXISTING POWER POLE
	EXISTING STORM INLETS
- <b>⇔</b> FH	EXISTING FIRE HYDRANT
⊤w.∨.	EXISTING WATER VALVE
<b>©</b>	PROPOSED BOLLARDS
	PROPOSED CAR STACKING
x x x	PROP.6' HIGH WROUGHT IRON FENCE
<b>X</b>	EXISTING TREE
ET	TRANSFORMER
F.A.U.E.	FIRE LANE, PUBLIC ACCESS & UTILITY EASEMENT
<ul><li></li><li></li><li></li><li></li><li></li><li></li><li></li><li></li><li></li><li></li><li></li><li></li><li></li><li></li><li></li><li></li><li></li><li></li><li></li><li></li><li></li><li></li><li></li><li></li><li></li><li></li><li></li><li></li><li></li><li></li><li></li><li></li><li></li><li></li><li></li><li></li><li></li><li></li><li></li><li></li><li></li><li></li><li></li><li></li><li></li><li></li><li></li><li></li><li></li><li></li><li></li><li></li><li></li><li></li><li></li><li></li><li></li><li></li><li></li><li></li><li></li><li></li><li></li><li></li><li></li><li></li><li></li><li></li><li></li><li></li><li></li><li></li><li></li><li></li><li></li><li></li><li></li><li></li><li></li><li></li><li></li><li></li><li></li><li></li><li></li><li></li><li></li><li></li><li></li><li></li><li></li><li></li><li></li><li></li><li></li><li></li><li></li><li></li><li></li><li></li><li></li><li></li><li></li><li></li><li></li><li></li><li></li><li></li><li></li><li></li><li></li><li></li><li></li><li></li><li></li><li></li><li></li><li></li><li></li><li></li><li></li><li></li><li></li><li></li><li></li><li></li><li></li><li></li><li></li><li></li><li></li><li></li><li></li><li></li><li></li><li></li><li></li><li></li><li></li><li></li><li></li><li></li><li></li><li></li><li></li><li></li><li></li><li></li><li></li><li></li><li></li><li></li><li></li><li></li><li></li><li></li><li></li><li></li><li></li><li></li><li></li><li></li><li></li><li></li><li></li><li></li><li></li><li></li><li></li><li></li><li></li><li></li><li></li><li></li><li></li><li></li><li></li><li></li><li></li><li></li><li></li><li></li><li></li><li></li><li></li><li></li><li></li><li></li><li></li><li></li><li></li><li></li><li></li><li></li><li></li><li></li><li></li><li></li><li></li><li></li><li></li><li></li><li></li><li></li><li></li><li></li><li></li><li></li><li></li><li></li><li></li><li></li><li></li><li></li><li></li><li></li><li></li><li></li><li></li><li></li><li></li><li></li><li></li><li></li><li><!--</th--><th>GREASE TRAP</th></li></ul>	GREASE TRAP
0	SAMPLING WELL
	5 L (5 )

• C.O.

∞ C.O.

SINGLE CLEAN OUT

DOUBLE CLEAN OUT

MONUMENT/POLE SIGN

PROPOSED WHEEL STOP

PROPOSED HANDICAP SIGN

SITE DATA SUN	//MARY TA	BLE
PHYSICAL ADDRESS	TO BE DETE	RMINED
GROSS SITE AREA	2.960 ACRES (128,943 S.F.)	
R.O.W. DEDICATION	0.023 ACRES	(981 S.F.)
NET AREA	2.937 ACRES	(127,962 S.F.)
LOT 1	0.25 ACRES	(10,842 S.F.)
LOT 2	0.88 ACRES	(38,268 S.F.)
LOT 3	1.81 ACRES	(78,852 S.F.)
ZONING	PD-41	
CURRENT USE	VACANT	
PROPOSED USE	DAYCARE	
LOT COVE	RAGE DATA	
LOT 1 - OFFICE COVERAGE	3,444 S.F. (2.67%)	
LOT 2 - OFFICE COVERAGE	2,545 S.F. (1.97%)	
LOT 3 - DAYCARE COVERAGE	10,005 S.F. (7.75%)	
TOTAL BLDG AREA	15,994 S.F. (12.40%)	
IMPERVIOUS COVERAGE	49,465 S.F. (38.65%)	
PERVIOUS COVERAGE	78,497 S.F. (61.35%)	
PARKING	SUMMARY	
PARKING REQUIREMENTS	REQUIRED	PROVIDED
MEDICAL OFFICE @ 3,444 S.F. 1 PER 250 S.F. / 3,444 S.F. OR	14 SPACES	14 SPACES
OFFICE @ 2,545 S.F. 1 PER 300 S.F. / 2,545 S.F. OR	9 SPACES	9 SPACES
DAY CARE @ 10,005 S.F. 1 PER 300 S.F. / 10,005 S.F. OR	34 SPACES	31 SPACES
TOTAL PARKING	57 SPACES	54 SPACES
BUILDIN	G DATA	
NO. OF BUILDINGS	3	
PEAK HEIGHT	29'-0"	
TOTAL SQUARE FOOTAGE	15,994 S.F.	

BOUNDARY LINE DATA		
LINE NO.	BEARING	DISTANCE
L1	S 78°34'14" W	102.41'
L2	N 11°25'13" W	201.02'
L3	N 01°10'03" W	31.12'
L4	N 58°45'59" W	50.79'
L5	S 89°38'31" E	471.62'
L6	S 13°21'59" W	186.68'
L7	S 44°51'38" W	145.74'
L8	S 43°32'33" E	88.95'
L9	S 56°56'31" E	43.84'
L10	N 06°41'00" W	72.48'
L11	N 49°32'37" W	53.50'
L12	N 11°25'13" W	80.18'
L13	N 49°32'37" W	45.66'
L14	N 42°27'23" E	40.17'
L15	N 49°29'15" W	17.40'
L16	N 40°27'23" E	52.70'
L17	N 00°21'29" W	64.76'
L18	S 84°56'24" W	42.78'
L19	N 49°32'37" W	32.01'
L20	S 40°27'23" W	32.59'
L21	S 00°21'29" E	113.80'

BOUNDARY CURVE DATA TABLE								
NO.	LENGTH	RADIUS	DELTA	CH BEARING	CH LENGTH			
C1	134.21'	750.00'	10°15'10"	N 06°17'38" W	134.03'			
C2	226.46'	532.50'	24°21'59"	N 89°14'47" W	224.76'			

OWNER/DEVELOPER

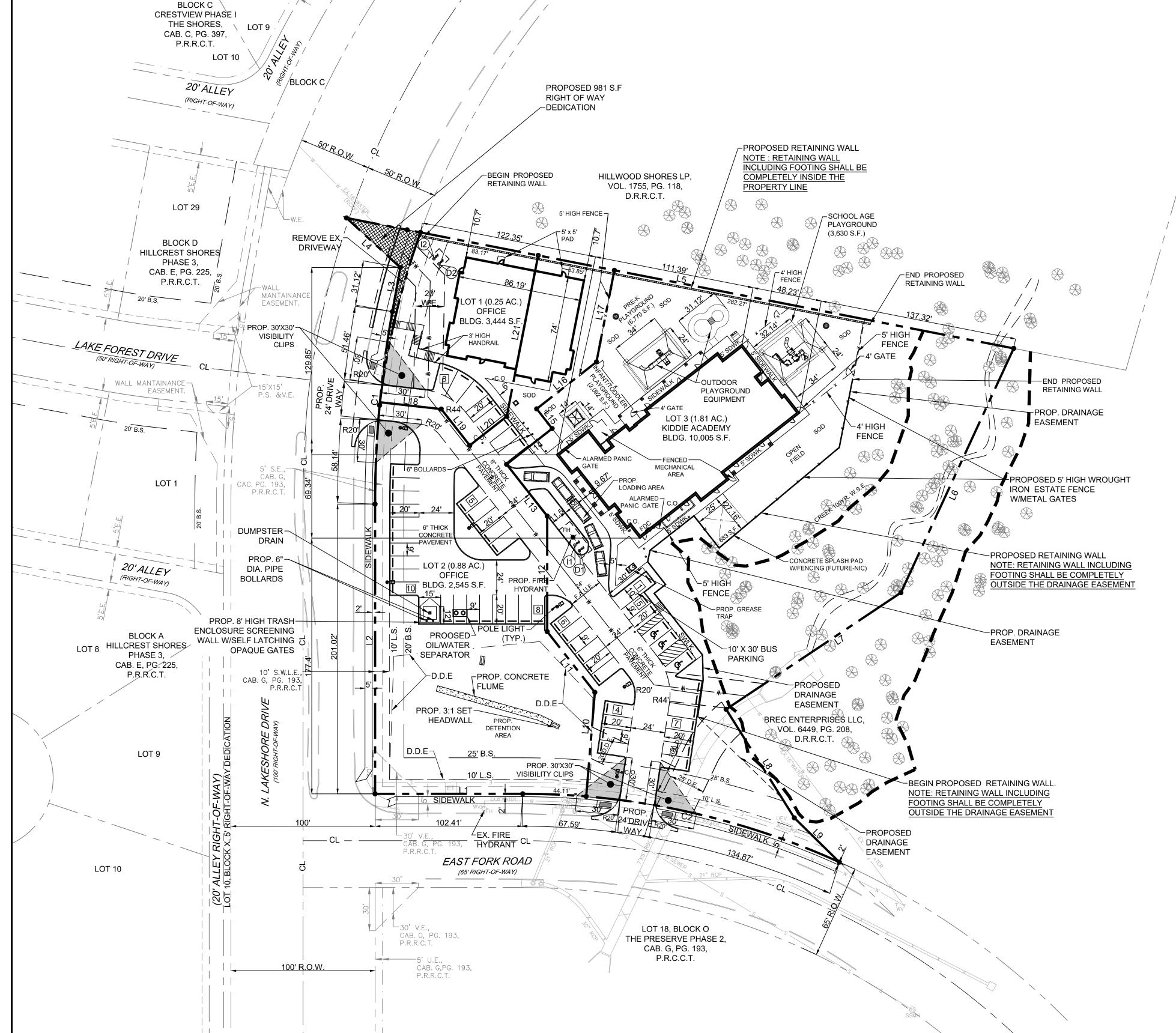
DUNKIN ACADEMY ON LAKESHORE LLC

9628 GREENSPRINT DRIVE

CONTACT: JOHN DUNKIN

TEL: (469) 358-5590

DALLAS, TEXAS 75238



<u>SURVEYOR</u> A&W SURVEYORS INC.

P.O. BOX 870029

MESQUITE, TEXAS 75157

CONTACT: JOHN TURNER,R.P.L.S.

TEL: (972) 881-4975

**ENGINEER** 

TRIANGLE ENGINEERING LLC 1784 W. McDERMOTT DR. SUITE 110

ALLEN, TEXAS 75013

CONTACT: KARTAVYA PATEL

TEL: (214) 609-9271

ARCHITECT
GARY WOOD ARCHITECTS

4606 PARK SPRINGS BLVD. SUITE 110

ARLINGTON, TEXAS 76017

CONTACT: GRAY WOOD

TEL: (817) 975-9767

## **GENERAL NOTES**

1. ALL CONSTRUCTION SHALL BE IN STRICT ACCORDANCE WITH THE STANDARDS OF THE CITY OF ROCKWALL.

2. A PERMIT IS REQUIRED TO CUT A CITY STREET OR WORK WITHIN THE RIGHT-OF-WAY. THE PERMIT IS ISSUED BY THE PUBLIC WORKS DEPARTMENT.

3. THE LOCATION OF UNDERGROUND UTILITIES INDICATED ON THE PLANS IS TAKEN FROM PUBLIC RECORDS. IT IS THE CONTRACTOR'S RESPONSIBILITY TO MAKE ARRANGEMENTS WITH THE OWNERS OF SUCH UNDERGROUND UTILITIES PRIOR TO WORKING IN THE AREA TO CONFIRM THEIR EXACT LOCATION AND TO DETERMINE WHETHER ANY ADDITIONAL UTILITIES OTHER THAN THOSE SHOWN ON THE PLANS MAY BE PRESENT. THE CONTRACTOR SHALL PRESERVE AND PROTECT ALL UNDERGROUND UTILITIES. IF EXISTING UNDERGROUND UTILITIES ARE DAMAGED, THE CONTRACTOR WILL BE RESPONSIBLE FOR THE COST OF REPAIRING THE UTILITY.

4. WHERE EXISTING UTILITIES OR SERVICE LINES ARE CUT, BROKEN OR DAMAGED, THE CONTRACTOR SHALL REPLACE OR REPAIR THE UTILITIES OR SERVICE LINES WITH THE SAME TYPE OF ORIGINAL MATERIAL AND CONSTRUCTION, OR BETTER, UNLESS OTHERWISE SHOWN OR NOTED ON THE PLANS, AT HIS OWN COST AND EXPENSE. THE CONTRACTOR SHALL IMMEDIATELY NOTIFY THE ENGINEER AT ONCE OF ANY CONFLICTS IN GRADES AND ALIGNMENT.

5. ALL EXCAVATIONS, TRENCHING AND SHORING OPERATIONS SHALL COMPLY WITH THE REQUIREMENTS OF THE U. S. DEPARTMENT OF LABOR, OSHA, "CONST. SAFETY AND HEALTH REGULATIONS.", VOL. 29, SUBPART P. PG. 128 - 137, AND ANY AMENDMENTS THERETO.

6. ADEQUATE MEASURES SHALL BE TAKEN TO PREVENT EROSION. IN THE EVENT THAT SIGNIFICANT EROSION OCCURS AS A RESULT OF CONSTRUCTION THE CONTRACTOR SHALL RESTORE THE ERODED AREA TO ORIGINAL CONDITION OR BETTER.

7. THE CONTRACTOR SHALL RESTORE ALL AREAS DISTURBED BY CONSTRUCTION TO ORIGINAL CONDITION OR BETTER. RESTORED AREAS INCLUDE, BUT ARE NOT LIMITED TO TRENCH BACKFILL, SIDE SLOPES, FENCES, CULVERT PIPES, DRAINAGE DITCHES, DRIVEWAYS, PRIVATE YARDS AND ROADWAYS.

8. ANY CHANGES NEEDED AFTER CONSTRUCTION PLANS HAVE BEEN RELEASED, SHALL BE APPROVED BY THE CITY ENGINEER. THESE CHANGES MUST BE RECEIVED IN WRITING FROM THE FROM THE DESIGN ENGINEER. THE DIRECTOR OF PUBLIC WORKS SHALL APPROVE ANY DEVIATIONS FROM STATE REGULATIONS.

9. THE CONTRACTOR SHALL PROVIDE "RED LINED" MARKED PRINTS TO THE ENGINEER PRIOR TO FINAL INSPECTION INDICATING ALL CONSTRUCTION WHICH DEVIATED FROM THE PLANS OR WAS CONSTRUCTED IN ADDITION TO THAT INDICATED ON THE PLANS.

## **DETENTION NOTE**

1. ONSITE DETENTION WILL BE PROVIDED.

WATER METER & SANITARY								
SEWER SCHEDULE								
ID	TYPE	SIZE	NO.	SAN. SEW.				
( <u>1</u>	DOM.	1 ½ "	1					
(1)	IRR.	1"	1	6"				
(D2)	DOM.	1"	1	0				
(12)	IRR.	1"	1					

CASE#

# SITE PLAN

KIDDIE ACADEMY

NEC OF N. LAKESHORE DRIVE & E. FORK ROAD

CITY OF ROCKWALL

ROCKWALL COUNTY, TEXAS



T: 214.609.92711 F: 469.359.6709 I E: kpatel@triangle-engr.com /: triangle-engr.com I O: 1784 W. W. McDermott Drive, Suite 110, Allen, T

W: triangle-engr.com TO: 1784 W. W. McDermott Drive, Suite 110, Allen, TX 75013							
Plann	ning	Civil Engir	neering	Construction Management			
DESIGN	DRAWN	DATE	SCALE	PROJECT NO.	SHEET NO.		
KP	DS	08/23/16	SEE SCALE BAR	028-16	2		
	) J						

12/29/2020

DESCRIPTION

12/29/2020 PER CITY COMMENTS

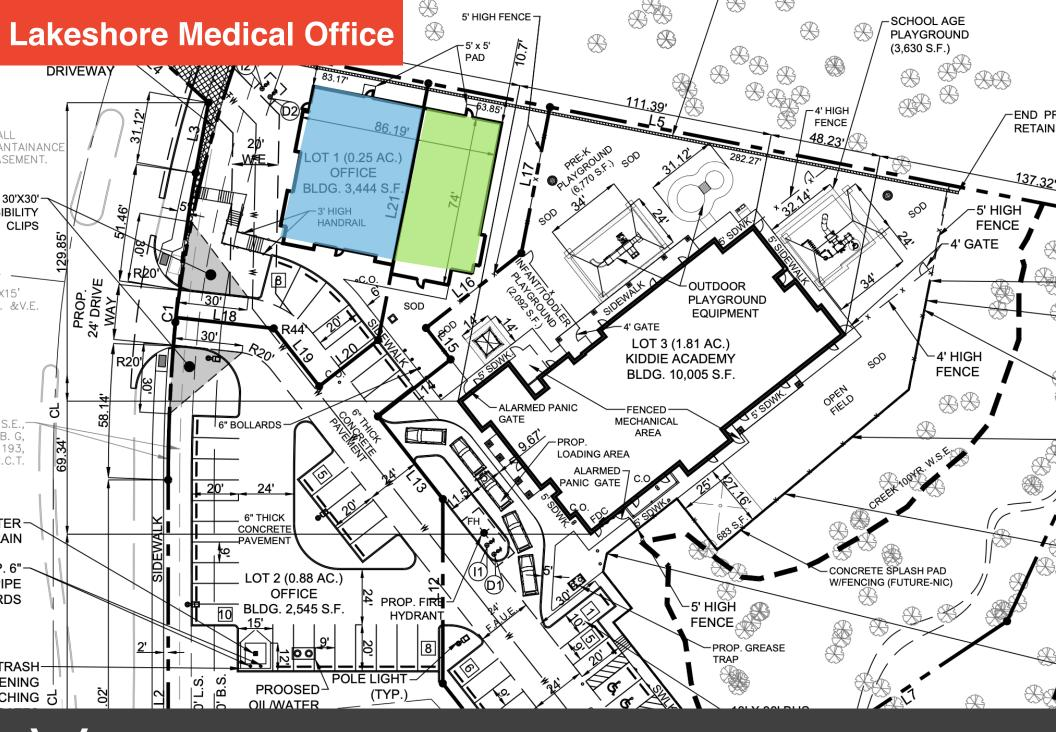
NO. DATE

KARTAVYA S. PATEL

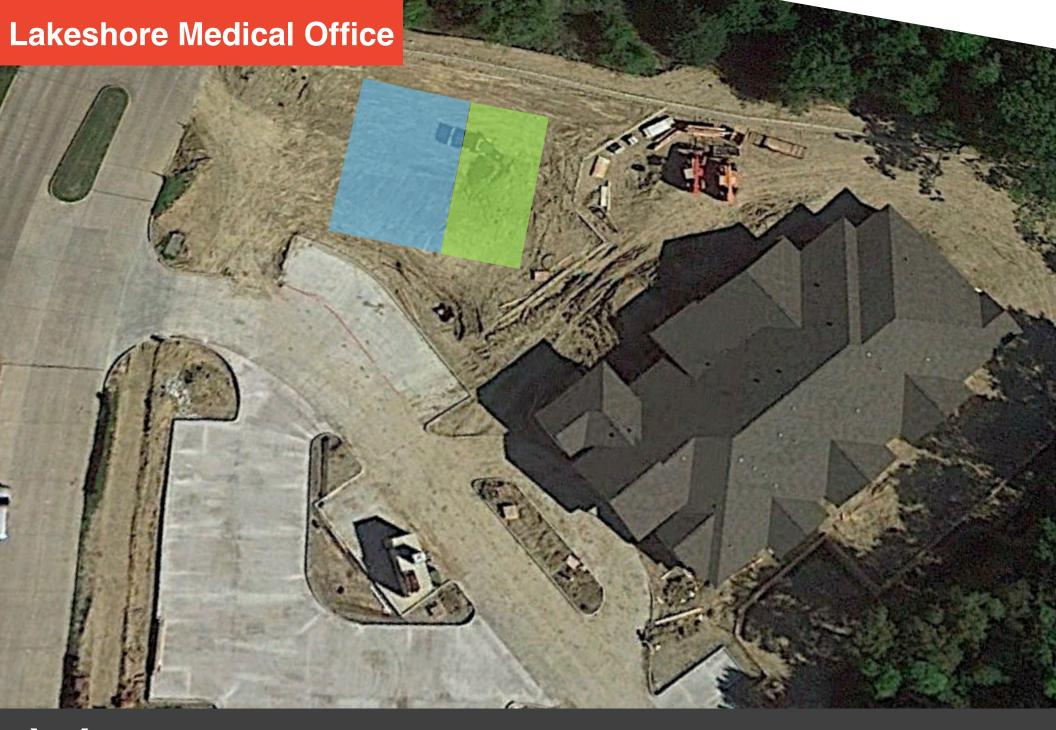
B. 97534

CENSE

ONAL

















## **Lakeshore Medical Office**







#### Ordinance No. 94-15

AN ORDINANCE OF THE CITY OF ROCKWALL, TEXAS, AMENDING THE COMPREHENSIVE ZONING ORDINANCE OF THE CITY OF ROCKWALL AS HERETOFORE AMENDED SO AS TO GRANT A ZONING CHANGE ON A TRACT OF LAND MORE FULLY DESCRIBED HEREIN; ORDERING A CHANGE IN THE USE OF SAID PROPERTY FROM "PD-11", PLANNED DEVELOPMENT NO. 11 AND "SF-10" SINGLE FAMILY 10 DISTRICT CLASSIFICATION TO "PD-41" PLANNED DEVELOPMENT NO. 41; PROVIDING SPECIAL CONDITIONS; PROVIDING FOR A PENALTY OF FINE NOT TO EXCEED THE SUM OF TWO THOUSAND DOLLARS (\$2,000.00) FOR EACH OFFENSE; PROVIDING FOR A SEVERABILITY CLAUSE; PROVIDING FOR A REPEALER CLAUSE; AND PROVIDING FOR AN EFFECTIVE DATE.

WHEREAS, a change in zoning from "PD-11" Planned Development No. 11 and "SF-10" Single Family 10 to "PD-41" Planned Development No. 41 on the property described on Exhibit "A" has been requested by MAHR Development; and

WHEREAS, the Planning and Zoning Commission of the City of Rockwall and the governing body of the City of Rockwall in compliance with the laws of the State of Texas and the ordinances of the City of Rockwall, have given the requisite notices by publication and otherwise, and have held public hearings and afforded a full and fair hearing to all property owners generally and to all persons interested in and situated in the affected area, and in the vicinity thereof, and the governing body in the exercise of its legislative discretion, has concluded that the Comprehensive Zoning Ordinance of the City of Rockwall should be amended as follows,

NOW, THEREFORE, BE IT ORDAINED by the City Council of the City of Rockwall, Texas:

SECTION 1. That the Comprehensive Zoning Ordinance of the City of Rockwall, Texas as heretofore amended, be and the same is hereby amended by amending the Zoning Map of the City of Rockwall so as to grant a zoning change from "PD-11" Planned Development No. 11 and "SF-10" Single Family 10 to "PD-41" Planned Development District No. 41 on the property specifically described in Exhibit "A", attached hereto and made a part hereof.

SECTION 2. That Planned Development District Number 41 shall be used only in the manner and for the purposes authorized by the Comprehensive Zoning Ordinance of the City of Rockwall, as heretofore amended and as amended hereby provided that the granting of Planned Development District No. 41 to the above described tract of land is subject to the following special conditions:

A. The use of the property covered by Planned Development District No. 41 shall be in accordance with the provisions of this ordinance and the list of approved uses. Any development of the property covered by Planned Development No. 41 shall be in

compliance with the preliminary plan attached hereto as Exhibit "B", and made a part hereof, and no substantial change in the development shall be permitted, except after obtaining approval of the change of such preliminary plan in the manner required for changes and amendments to the Comprehensive Zoning Ordinance.

- B. Development of Planned Development District No. 41 shall be regulated by the following requirements:
  - 1. That the land uses; area requirements, including restrictions on garages on front entry lots and minimum masonry requirements; preliminary plan; and amenities as submitted or as amended herein are attached hereto and made a part hereof as Exhibit "C".
  - 2. That the land use acreage as submitted be generally approved, and that the actual acreage for the 10,000 sq.ft. lots and the drainway/open space shall not be less than the acreage identified on the preliminary plan.
  - 3. That the Developer shall dedicate 10 feet of ROW along N. Lakeshore and 5 feet of ROW along Alamo Road adjacent to the development in addition to the ROW necessary for construction of the roadway, in conjunction with the first phase of development. The Developer shall also submit for approval by the Commission and City Council a detailed screening/landscape plan for N. Lakeshore and Alamo Road in conformance with the application. The plan shall at a minimum contain screening walls/fences; sidewalks, which shall be curvilinear along N. Lakeshore; sprinkler systems to irrigate the parkway and other landscaping; and vertical landscaping to include trees and shrubs. A minimum of one large tree for every 50 feet of frontage, as defined by the City's landscape ordinance, shall be provided along N. Lakeshore. The detailed plan shall provide a phasing plan of improvements.
  - 4. That the Developer shall provide a linear greenbelt along and generally in the configuration as shown on the preliminary plan. The greenbelt shall be cleared by the Developer as required by the City. Prior to the development of the first phase, the Developer shall submit for approval by the Commission and City Council a detailed plan for the greenbelt in conformance with the application. The plans, at a minimum, shall include a phasing plan of the improvements, location and design of the paved hiking path at a minimum width of 6 feet, cross sections of the drainway and adjacent parkway, design of any required drainage improvements including headwalls as required by the City, public streets allocated along both sides of the drainway, and overall dimensions of the greenbelt. At that time the City shall determine if said greenbelt shall be dedicated to the City or privately maintained.
  - 5. The Developer may, if approved by the City, construct an amenity center

in conjunction with the development for the exclusive use residents of the district, in accordance with the preliminary plan. Any such facilities shall be proposed in conjunction with development of the first phase.

SECTION 3. Any person, firm or corporation violating any of the provisions of this ordinance shall be punished by a penalty of fine not to exceed the sum of TWO THOUSAND DOLLARS (\$2,000.00) for each offense and each and every day such offense continues shall be deemed to constitute a separate offense.

SECTION 4. If any section or provision of this ordinance or the application of that section or provision to any person, firm, corporation, situation or circumstance is for any reason judged invalid, the adjudication shall not affect any other section or provision of this ordinance or the application of any other section or provision to any other person, firm, corporation, situation, or circumstance, nor shall adjudication affect any other section or provision of the Comprehensive Zoning Ordinance of the City of Rockwall, Texas, and the City Council declares that it would have adopted the valid portions and applications of the ordinance without the invalid parts and to this end the provisions of this ordinance shall remain in full force and effect.

SECTION 5. That all ordinances of the City of Rockwall in conflict with the provisions of this be and the same are hereby repealed to the extent of that conflict.

SECTION 6. That this ordinance shall take effect immediately from and after its passage and the publication of the caption of said ordinance as the law in such case provides.

DULY PASSED AND APPROVED this 4th day of April. 1994.

APPROVED:

K. Williams

Mayor

ATTEST:

City Secretary

1st reading <u>03-21-94</u>

2nd reading <u>04-04-94</u>

#### "PD" PLANNED DEVELOPMENT DISTRICT NO.

STATE OF TEXAS
COUNTY OF ROCKWALL

BEING a tract of land situated in the A. Hanna Survey, Abstract No. 98, and the J.G.B. Jones Survey, Abstract No. 124, Rockwall County, Texas, and being a part of that certain 262.474 acre tract of land described as Tract 1, in Special Warranty Deed, recorded in Volume 147, Page 474, Deed Records, Rockwall County, Texas, and further being a part of that tract of land conveyed to Robert S. Folsom by Richard W. Pickens, by deed recorded in Volume 100, Page 293, and being part of a 85.873 acre tract of land conveyed to H.L. Williams by deed recorded in Volume 51, Page 397, and being part of a tract conveyed from Dickerson to Robert S. Folsom by deed recorded in Volume 100, Page 677, and part of a tract being conveyed from W.F. Barrow, Jr., to R.S.Folsom by deed recorded in Volume 102, Page 403, and all of the above conveyances are recorded in the Deed Records of Rockwall County, Texas, and being more particularly described as follows:

BEGINNING at a 1/2" iron rod set at the intersection of the North line of Northshore Phase 2B, an addition to the City of Rockwall recorded in Slide B, Page 324, Plat Records, Rockwall County, Texas, with the Easterly line of North Lakeshore Drive, a 100 foot right-of-way; TI-ENCE: Along the Easterly lines of North Lakeshore Drive, all to 1/2" iron rods set for a corner, as follows:

North 4 degrees 49' 27" East a distance of 13.66 feet to the beginning of a curve to the right, having a central angle of 51 degrees 36' 07", a radius of 450.00 feet, and a chord that bears North 30 degrees 37' 30" East a distance of 391.72 feet;

Along said curve an arc distance of 405.28 feet to the end of said curve;

North 56 degrees 25' 34" East a distance of 279.87 feet to the beginning of a curve to the left having a central angle of 67 degrees 17' 45", a radius of 681.01 feet, and a chord that bears North 22 degrees 46' 41" East a distance of 754.68 feet;

Along said curve an arc distance of 799.87 feet to the end of said curve;

North 10 degrees 52' 11" West a distance of 800.41 feet to the beginning of a curve to the right having a central angle of 10 degrees 15' 10", a radius of 750.00 feet, and a chord that bears North 5 degrees 44' 36" West, a distance of 134.03 feet;

Along said curve an arc distance of 134.21 feet to the end of said curve; and

North 0 degrees 37' 01" West a distance of 30.46 feet to the center of a public road (Alamo Road);

THENCE: Along the center of said public road as follows: South 58 degrees 12' 46" East a distance of 266.02 feet to a 1/2" iron rod set for a corner; South 24 degrees 18' 28" East a distance of 129.52 feet to a 1/2" iron rod set for a corner; South 42 degrees 59' 16" East a distance of 88.95 feet to a 1/2" iron rod set for a corner; South 56 degrees 23' 18" East a distance

of 465.30 feet to a 1/2" iron rod set for a corner; and South 63 degrees 51' 31" East a distance of 383.27 feet to a 1/2" iron rod set for a corner at the Northeast corner of said Pickens tract; THENCE: South 1 degree 08' 58" East a distance of 25.74 feet to a 1/2" iron rod set for a corner in a fence line on the Southerly line of said road and at the Northwest corner of said Dickerson tract;

THENCE: Along said Southerly line and generally with said fence line all to 1/2" iron rods set for corners as follows: South 65 degrees 56' 58" East a distance of 403.91 feet; South 81 degrees 00' 39" East a distance of 206.91 feet; North 88 degrees 14' 11" East a distance of 1150.00 feet; North 89 degrees 28' 09" East a distance of 965.12 feet; and South 63 degrees 42' 26" East a distance of 247.93 feet to a 1/2' iron rod set for a corner at the Northeast corner of said Barrow tract and said Tract 1:

THENCE: South 24 degrees 08' 47" West a distance of 194.61 feet with the East line of said Barrow tract and said Tract 1 to a 1/2" iron rod set for a corner at a fence post;

THENCE" South 8 degrees 54' 33" East a distance of 84.59 feet with an old fence line to a 1/2" iron rod set for a corner on the North line of Northshore Phase Three, an addition to the City of Rockwall, recorded in Slide A. Page 337;

THENCE: North 89 degrees 10' 45" East a distance of 305.83 feet to the Northeast corner of said addition:

THENCE: South 01 degree 10' 53" West a distance of 522.77 feet with the East line of said Addition to a point for a corner:

THENCE: South 00 degrees 12'21" East a distance of 209.37 feet to the most Northerly Southeast corner of said Addition:

THENCE: South 89 degrees 26' 01 West a distance of 252.98 feet to an "ell" corner of said Addition:

THENCE: South 00 degrees 58' 56" West a distance of 232.75 feet to the Southerly Southeast corner of said Addition and the most Easterly Northeast corner Northshore Phase One, recorded in Slide A. Page 181. Plat Records. Rockwall County, Texas;

THENCE: With the North lines of said Northshore Phase One and the South lines of said Northshore Phase Three as follows:

South 89 degrees 43' 56" West a distance of 190.05 feet to a point for a corner; South 00 degrees 58' 56" West a distance of 3.55 feet to a point for a corner; South 89 degrees 43' 56" West passing at 318.51 feet the Southwest corner of said Phase Three and continuing a total distance of 1595.56 feet to the most Northerly Northwest corner of said Phase One:

THENCE: North 0 degrees 16' 04" West a distance of 300.00 feet to a 1/2" iron rod found for a corner.

THENCE: South 89 degrees 43' 56" West a distance of 127.37 feet to a 1/2" iron rod found at the point of curvature of a circular curve to the left having a central angle of 24 degrees 00' 00", a radius of 650.00 feet, and a chord that bears South 77 degrees 43' 56" West a distance of 270.29

feet;

THENCE: Along said curve an arc distance of 272.27 feet to a 1/2" iron rod found for a corner; THENCE: South 65 degrees 43' 56" West a distance of 285.56 feet to a 1/2" iron rod found at the point of curvature of a circular curve to the right having a central angle of 14 degrees 28' 26", a radius of 350.00 feet, and a chord that bears South 72 degrees 58' 09" West a distance of 88.18 feet;

THENCE: Along said curve an arc distance of 88.42 feet to a 1/2" iron rod found for a corner; THENCE: South 9 degrees 47' 38" East passing at 297.25 feet the Northwest corner of Rockwall School Addition No. 2, an addition to the City of Rockwall and continuing a total distance of 315.00 feet to a 1/2" Iron rod found for a corner:

THENCE: South 0 degrees 44' 21' East a distance of 134.43 feet along the West line of said addition to a 1/2" iron rod set for a corner at the Northeast corner of that tract of land conveyed to N.L. Lofland by deed recorded in Volume 29, Page 462, Deed Records, Rockwall County, Texas; THENCE: North 89 degrees 36' 50" West a distance of 377.53 feet generally along a fence and the North line of said Lofland tract to a 1/2" iron rod set for a corner;

THENCE: South 89 degrees 28' 21" West a distance of 307.93 feet continuing along said fence to a 1/2" iron rod found for a corner at a fence corner post;

THENCE: North 0 degrees 30' 20" East a distance of 127.33 feet to a fence corner post for a corner;

THENCE: North 89 degrees 36' 49" West a distance of 316.64 feet with said fence line to a 1/2" iron rod set for a corner in said fence line;

THENCE: North 89 degrees 29' 00" West a distance of 544.40 feet to a 1/2" iron rod found for a corner at the most Northerly Southeast corner of the previously mentioned Northshore Phase 2B; THENCE: Along the East and then the North lines of said addition as follows: North 0 degrees 31' 00" East a distance of 190.00 feet to a 1/2" iron rod set for a corner; North 89 degrees 29' 00" West a distance of 5.01 feet to a 1/2" iron rod found for a corner; North 0 degrees 31' 00" East a distance of 140.00 feet to a 1/2" iron rod set for a corner at the most Northerly Northeast corner of said addition: North 89 degrees 29' 00" West a distance of 1323.03 feet to the Point of Beginning and containing 145.744 acres of land.

#### REASONS FOR REQUEST

The purpose of the request is to permit the development of single family homes comparable to those permitted on other tracts in the area. The development may include private amenities for the use and enjoyment of the residents within the subdivision. Other improvements will include greenbelts for the use and enjoyment of the general public and landscaping along North Lakeshore Drive and Alamo Road.

# PROPOSED PLANNED DEVELOPMENT DISTRICT FOR RESIDENTIAL USES

- 1. In conjunction with development of the District, Developer may construct an amenity center for the exclusive use and enjoyment of the residents of the district. The location and facilities included in such amenity center shall be considered for approval by the City at the time of consideration of the development plan for the first phase of the development. The cost of operating and maintaining the amenity center shall be the responsibility of the Developer and/or Homeowners Association formed by the Developer.
- 2. Exterior wall construction within the Planned Development district shall consist of a minimum of 75% masonry with no single elevation of any structure containing less than 50% of its exposed surface of masonry construction as specified herein. This requirement applies only to the first floor of the structure.
- 3. Developer shall dedicate to the City of Rockwall (subject to approval of the City) a linear greenbelt as indicated on the conceptual plan made a part of this ordinance. The details of the greenbelt shall be considered for approval by the City at the time of consideration of the development plan for the first phase of the development. Developer shall construct a public street along both sides of the greenbelt and shall install for public use a paved hiking path between one of said streets and the creek. Developer shall clear the dedicated area of underbrush and debris at the time of development of the adjoining sections of the proposed subdivision.
- 4. Developer shall dedicate a minimum of 10 feet of additional right-of-way along North Lakeshore Drive for the purpose of constructing screening walls, landscaping, sprinkler systems (including coverage of the street parkway) and other improvements.
- 5. On those lots not accessible to a paved alley, garage doors shall be oriented so as not to face a public street.

HAROLD L. EVANS Consulting Engineer 2331 GUS THOMASSON ROAD, SUITE 102 P.O. BOX 28355 214-328-8133 DALLAS, TEXAS 75228 FAX 214-270-8847

#### HILLCREST MEADOWS

#### Zoning Application

Total Area of the Site		145.7 Acres
Area One - 10,000 S. F. Lots	Approximately 115 units	46.1 Acres
Area Two - 8,400 S. F. Lots	Approximately 216 units	72.0 Acres
Area Four - 10,000 S. F. Lots Assuming no alleys	Approximately 55 units	19.6 Acres
Park/Greenbelt	386	137.7 Acres <u>8.0 Acres</u>
		145.7 Acres
The plan as submitted indicates the following percentages:		

10,000 S. F. Lots	48% by land area	44% of total units
8,400 S. F. Lots	52% by land area	56% of total units

## HILLCREST MEADOWS

#### PD

## AREA REQUIREMENTS - AREA ONE

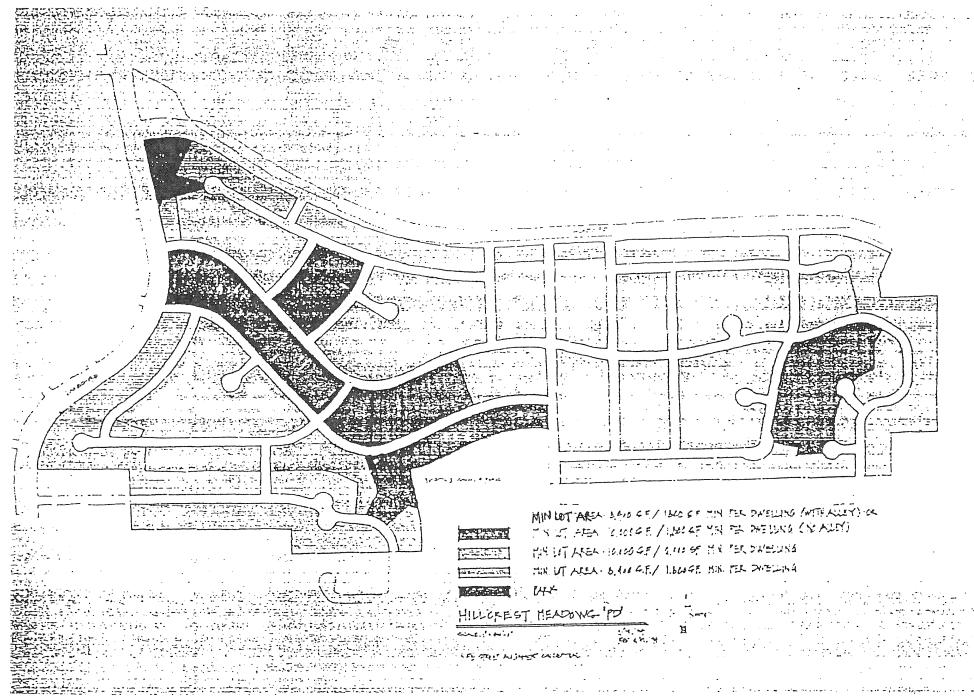
1.	Minimum Lot Area -	10,000 square feet
2.	Max. number of single family dwellings per lot -	1
3.	Minimum square footage per dwelling unit -	2,000 square feet
4.	Minimum lot width -	70 feet at the front building line
5.	Minimum lot depth -	100 feet
6.	Minimum depth of front set back -	25 feet
7.	Minimum depth of rear set back -	10 feet
8.	Minimum width of side set back -	
	a) Internal lot -	6 feet
	b) Sideyard set back (abutting street) -	15 feet
	c) Sideyard set back (abutting an arterial) -	20 feet
9.	Minimum distance between separate buildings on the same lot -	10 feet
10.	Maximum building area (as a percentage of lot area) -	35%
11.	Maximum height of structures -	36 feet
12.	Minimum number of off street parking spaces per unit (garage	

# HILLCREST MEADOWS

#### PD

# AREA REQUIREMENTS - AREA TWO

1. Minimum Lot Area -	8,400 square feet
2. Max. number of single family dwellings per lot -	1
<pre>3. Minimum square footage per   dwelling unit -</pre>	1,800 square feet
4. Minimum lot width -	65 feet at the front building line
5. Minimum lot depth -	100 feet
6. Minimum depth of front set back -	25 feet
7. Minimum depth of rear set back -	10 feet
8. Minimum width of side set back -	
a) Internal lot -	6 feet
<pre>b) Sideyard set back   (abutting street) -</pre>	15 feet
<pre>c) Sideyard set back   (abutting an arterial) -</pre>	20 feet
9. Minimum distance between separate buildings on the same lot -	10 feet
10. Maximum building area (as a percentage of lot area) -	35%
11. Maximum height of structures -	36 feet
12. Minimum number of off street parking spaces per unit (garage area will not be considered) -	. 2

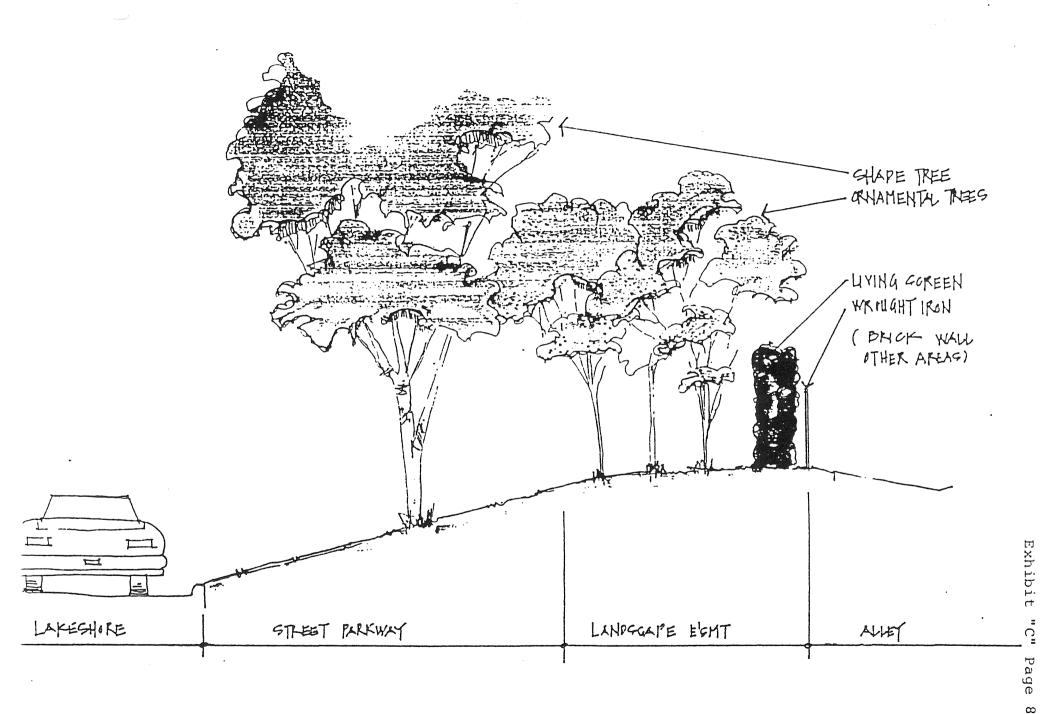


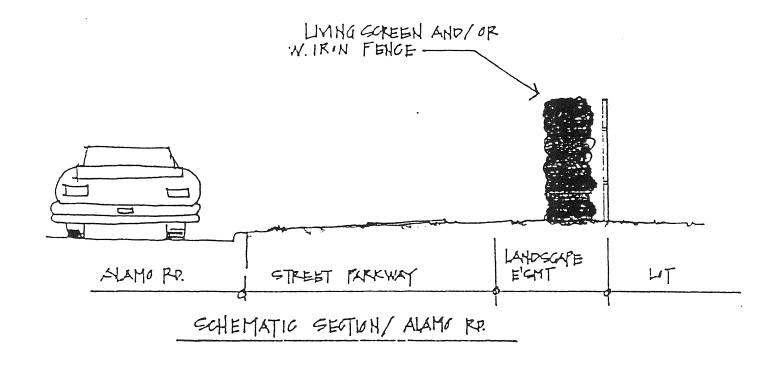
# HILLCREST MEADOWS

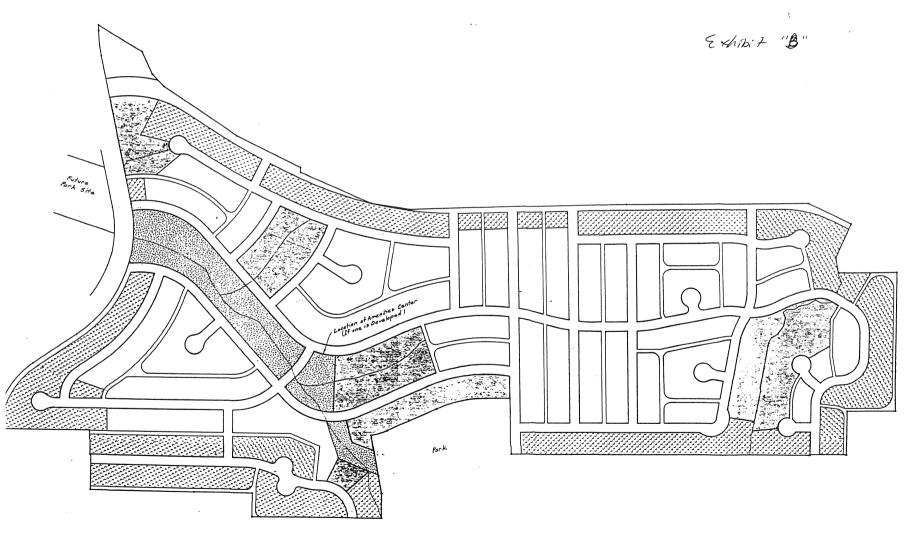
## PD

# AREA REQUIREMENTS - AREA FOUR

1. Minimum Lot Area -	<pre>10,000 square feet (w/o     alleys) 8,400 square feet (with     alleys)</pre>
2. Max. number of single family dwellings per lot -	1
3. Minimum square footage per dwelling unit -	1,800 square feet
4. Minimum lot width -	70 feet at the front building line
5. Minimum lot depth -	100 feet
6. Minimum depth of front set back -	25 feet
7. Minimum depth of rear set back -	10 feet
8. Minimum width of side set back -	
a) Internal lot -	6 feet
<pre>b) Sideyard set back   (abutting street) -</pre>	15 feet
<pre>c) Sideyard set back     (abutting an arterial) -</pre>	20 feet
9. Minimum distance between separate buildings on the same lot -	10 feet
10. Maximum building area (as a percentage of lot area) -	35%
11. Maximum height of structures -	36 feet
12. Minimum number of off street parking spaces per unit (garage area will not be considered) -	2







NOTE: STREET ALIGNMENT SHOWN IS CONCEPTUAL ONLY.

#### LEGEND

AREA ONE - MIN. LOT AREA - 2 SQ FT. - 2,000 MIN. SQ FT. PER DWELLING.

72.0 ACRES- AREA TWO - MIN. LOT AREA SQ. FT. - 1,800 MIN. SQ FT. PER DWELLING.

8 ACRES- AREA THREE- PARK / GREE 22.1

12.6 ACRES- AREA FOUR - MIN. LOT AREA 10,000 SQ FT. - 1,800 MIN. SQ FT. PER DWELLING.

AREA FOUR - MIN. LOT AREA 10,000 SQ FT. - 1,800 MIN. SQ FT. PER DWELLING.

AREA FOUR - MIN. LOT AREA 10,000 SQ FT. - 1,800 MIN. SQ FT. PER DWELLING.

AREA FOUR - MIN. LOT AREA 10,000 SQ FT. - 1,800 MIN. SQ FT. PER DWELLING.

AREA THREE - MIN. LOT AREA 10,000 SQ FT. - 1,800 MIN. SQ FT. PER DWELLING.

HAROLD L. EVANS
CONSULTING ENGINEER
2331 GUS THOMASSON RD. SUITE 102
DALLAS, TEXAS 75228
PHONE (214) 328-8133
SCALE DATE JOB NO MAHR DEVELOR JENT (

# ORDINANCE NO. 01-27

AN ORDINANCE OF THE CITY OF ROCKWALL, TEXAS, AMENDING THE COMPREHENSIVE ZONING ORDINANCE OF THE CITY OF ROCKWALL AND ORDINANCE 94-15 AS HERETOFORE AMENDED SO AS TO GRANT A ZONING CHANGE ON A TRACT OF LAND MORE FULLY DESCRIBED HEREIN: ORDERING A CHANGE IN THE USE OF SAID PROPERTY "PD-41", PLANNED DEVELOPMENT NO. 41: ADOPTING REVISED AREA REQUIREMENTS: PROVIDING FOR SPECIAL CONDITIONS: PROVIDING FOR A PENALTY OF FINE NOT TO EXCEED THE SUM OF TWO THOUSAND DOLLARS (\$2,000.00) FOR EACH OFFENSE; PROVIDING FOR A SEVERABILITY CLAUSE; PROVIDING FOR A REPEALER CLAUSE: PROVIDING FOR AN EFFECTIVE DATE.

WHEREAS, a City of Rockwall initiated change in zoning from "PD-41" – Planned Development No. 41 with "SF-10"-Single Family 10 and "SF-8.4"-Single Family 8.4 residential district requirements to "PD-41" – Planned Development No. 41 with "SF-10"-Single Family 10 on the property more fully described on the attached Exhibit "A"; and

WHEREAS, the Planning and Zoning Commission of the City of Rockwall and the governing body of the City of Rockwall, in compliance with the laws of the State of Texas and the ordinances of the City of Rockwall, have given the requisite notices by publication and otherwise, and have held public hearings and afforded a full and fair hearing to all property owners generally, and to all persons interested in and situated in the affected area and in the vicinity thereof, the governing body in the exercise of its legislative discretion has concluded that the Comprehensive Zoning Ordinance of the City of Rockwall should be amended as follows:

**NOW, THEREFORE, BE IT ORDAINED** by the City Council of the City of Rockwall, Texas:

**Section 1**. That the Comprehensive Zoning Ordinance (Ord. No. 83-23) and Ordinance No. 94-15 of the City of Rockwall, Texas as heretofore amended, be and the same is hereby amended with the approval of the amended Concept Plan (Exhibit "B") with revised area requirements for the property more fully described in Exhibit "A", attached hereto and made a part thereof.

**Section 2**. That "PD-41" - Planned Development No. 41, the tract of land described in the attached Exhibit "A" shall be used only in the manner and for the

purposes provided for in the Comprehensive Zoning Ordinance of the City of Rockwall as heretofore amended, as amended herein by granting of this approval of the revised Concept Plan (Exhibit "B") for "PD-41" shall affect only the property described in the attached Exhibit "A" and said property shall be limited to the uses, density, area, setback and other requirements set forth herein and is subject to the following special conditions:

- A. The use of the property covered by "PD-41" Planned Development No. 41 shall be in accordance with the provisions of this ordinance and the list of approved uses. Any development of the property covered by Planned Development No. 41 shall be in compliance with the revised Concept Plan attached hereto as Exhibit "B", and made part hereof, and no substantial change in the development shall be permitted, except after obtaining approval of the change of such Concept Plan in the manner required for changes and amendments to the Comprehensive Zoning Ordinance of the City of Rockwall.
- B. Development of "PD-41" Planned Development No. 41 shall be regulated by the following requirements:
  - 1. That the land uses; area requirements, including restrictions on garages, on front-entry garages and minimum masonry requirements; Concept Plan; and amenities as submitted or as amended herein are attached hereto and made part hereof as Exhibit "C".
  - 2. That the land use acreage as submitted be generally approved, and that the actual acreage for the 10,000 sq. ft. lots, 10,000 sq. ft. lots within the drainways and the park/greenbelt space shall not be less than the acreage identified on the Concept Plan (Exhibit "B") and detailed within Exhibit "C".
  - 3. That the Developer shall dedicate 10 feet of right-of-way along North Lakeshore and 5 feet of right-of-way along Alamo Road adjacent to the development in addition to the right-of-way necessary for construction of the roadway, in conjunction with the first phase of development. The Developer shall also submit for approval by the City of Rockwall Planning and Zoning Commission and City Council a detailed screening/landscape plan for North Lakeshore and Alamo Road in conformance with the application. The plan shall at a minimum contain screening walls/fences; sidewalks, which shall be curvilinear along North Lakeshore; sprinkler systems to irrigate the parkway and other landscaping; and vertical landscaping to include trees and shrubs. A minimum of one large tree for every 50 feet of frontage, as defined by the City landscape ordinance, shall be provided along North Lakeshore. The detailed plan shall provide a phasing plan of improvements.

- 4. That the Developer shall provide a linear greenbelt along and generally in the configuration as shown on the Concept Plan (Exhibit "B"). The greenbelt shall be cleared by the Developer as required by all applicable ordinances of the City of Rockwall. Prior to the development of the first phase, the Developer shall submit for approval by the City of Rockwall Planning and Zoning Commission and City Council a detailed plan for the greenbelt ib conformance with the application. The plans, at a minimum, shall include a phasing plan for improvements, location and design of the paved hiking path at a minimum width of 6 feet, cross sections of the drainway and adjacent parkway, design of any required drainage improvements including headwalls as required by the City, public streets allocated both sides of the drainway, and overall dimensions of the greenbelt. At that time the City shall determine if said greenbelt will be dedicated to the City or privately maintained. All elements of the greenbelt, pathways, hiking trails and sidewalks are subject to review and recommendation by the City's Park Board.
- 5. The Developer may, if approved by the City, construct an amenity center in conjunction with the development for the exclusive use of residents of the district, in accordance with the revised Concept Plan. Any such facilities shall be proposed in conjunction with development of the first phase.

**Section 3**. Any person, firm, or corporation violating any of the provisions of this ordinance shall be deemed guilty of a misdemeanor and upon conviction shall be punished by a penalty of fine not to exceed the sum of TWO THOUSAND DOLLARS (\$2,000.00) for each offence and each and every day such offense shall continue shall be deemed to constitute a separate offense.

**Section 4**. If any section paragraph, or provision of this ordinance or the application of that section, paragraph, or provision to any person, firm, corporation or situation is for any reason judged invalid, the adjudication shall not affect any other section, paragraph, or provision of this ordinance or the application of any other section, paragraph or provision to any other person, firm, corporation or situation, nor shall adjudication affect any other section, paragraph, or provision of the Comprehensive Zoning Ordinance No. 83-23 of the City of Rockwall, Texas, and the City Council declares that it would have adopted the valid portions and applications of the ordinance without the invalid parts and to this end the provisions for this ordinance are declared to be severable.

**Section 5.** That all ordinances of the City of Rockwall in conflict with the provisions of this ordinance be, and the same are hereby repealed to the extent of that conflict.

**Section 6.** That this ordinance shall take effect immediately from and after its passage and the publication of the caption of said ordinance as the law in such cases provides.

DULY PASSED AND APPROVED this /8 day of \_\_\_\_\_\_, 2001.

APPROVED

Belinds Page
ATTEST



1st Reading 6-4-01
2nd Reading 6-18-01

#### **HILLCREST MEADOWS**

#### "PD" PLANNED DEVELOPMENT DISTRICT NO. 41

# STATE OF TEXAS COUNTY OF ROCKWALL

**BEING** a tract of land situated in the A. Hanna Survey, Abstract No. 98, and the J.G.B. Jones Survey, Abstract No. 124, Rockwall County, Texas, and being a part of that certain 262.474 acre tract of land described as Tract 1, in Special Warranty Deed, recorded in Volume 147, Page 474, Deed Records, Rockwall County, Texas, and further being a part of that tract of land conveyed to Robert S. Folsom by Richard W. Pickens, by deed recorded in Volume 100, Page 293, and being part of a 85.873 acre tract of land conveyed to H.L. Williams by deed recorded in Volume 51, Page 397, and being part of a tract conveyed from Dickerson to Robert S. Folsom by deed recorded in Volume 100, Page 677, and part of a tract being conveyed from W.F. Barrow Jr., to R.S. Folsom by deed recorded in Volume 102, Page 403, and all of the above conveyances are recorded in the Deed Records of Rockwall County, Texas, and being more particularly described as follows:

**BEGINNING** at a ½" iron rod set at the intersection of the North line of Northshore Phase 2B, an addition to the City of Rockwall recorded in Slide B, Page 324, Plat Records, Rockwall County, Texas, with Easterly line of North Lakeshore Drive, 1 100 foot right-of-way;

**THENCE:** Along the Easterly lines of North Lakeshore Drive, all to ½" iron rods set for corner as follows:

North 4°49'27" East a distance of 13.66 feet to the beginning of a curve to the right, having a central angle 51°36'07", a radius of 450 feet, and a chord that bears North 30°37'30" East a distance of 391.72 feet;

Along said curve an arc distance of 405.28 feet to the end of said curve; North 56°25'34" East a distance of 279.87 feet to the beginning of a curve to the left having a central angle of 67°17'45", a radius of 681.01 feet, and a chord that bears North 22°46'41" East a distance of 754.68 feet;

Along said curve an arc distance of 799.87 feet to the end of said curve; North 10°52'11" West a distance of 800.41 feet to the beginning of a curve to the right having a central angle of 10°15'10", a radius of 750.00 feet, and a chord that bears North 5°44'36" West a distance of 134.03 feet;

Along said curve an arc distance of 134.21 feet to the end of said curve; and North 0°37'01" West a distance of 30.46 feet to the center of a public road (Alamo Road);

**THENCE:** Along the center of said public road as follows: South 58°12'46" East a distance of 266.02 feet to a ½" iron rod set for corner; South 24°18'28" East a distance of 129.52 feet to a ½" iron rod set for corner; South 42°59'16" East a distance of 88.95 feet to a ½" iron rod set for corner; South 56°23'18" East a distance of 465.30 feet to a

 $\frac{1}{2}$ " iron rod set for corner; South 63°51'31" East a distance of 383.27 feet to a  $\frac{1}{2}$ " iron rod set for corner at the Northeast corner of said Pickens tract;

**THENCE:** South 1°08'58" East a distance of 25.74 feet to a ½" iron rod set for corner in a fence line on the Southerly line of said road and at the Northwest corner of said Dickerson tract:

**THENCE:** Along said Southerly line and generally with said fence line all ½" iron rods set for corner as follows: South 65°56'58" East a distance of 403.91 feet; South 81°00'39" East a distance of 206.91 feet; North 88°14'11" East a distance of 1150.00 feet; North 81°00'39" East a distance of 965.12 feet; and South 63°00'39" East a distance of 247.93 feet to a ½" iron rod set for corner at the Northeast corner of said Barrow Tract and said Tract 1;

**THENCE:** South 24°08'47" West a distance of 194.61 feet with the East line of said Barrow tract and said Tract 1 to a ½" iron rod set for corner at a fence post;

**THENCE:** South 08°54'33" East a distance of 84.59 feet with an old fence line to a ½" iron rod set for corner on the North line of Northshore Phase Three, an addition to the City of Rockwall, recorded in Slide A, Page 337;

**THENCE:** North 89°10'45" East a distance of 305.83 feet to the Northeast corner of said addition:

**THENCE:** South 01°10'53" West a distance of 522.77 feet with the East line od said Addition to a point for a corner;

**THENCE:** South 00°12'21" East a distance of 209.37 feet to the most Northerly Southeast corner of said Addition:

**THENCE:** South 89°26'01" West a distance of 252.98 feet to an "ell" corner of said Addition;

**THENCE:** South 00°58'56" West a distance of 232.75 to the Southerly Southeast corner of said Addition and the most Easterly Northeast corner of Northshore Phase One, recorded in Slide A, Page 181, Plat Records, Rockwall County, Texas;

**THENCE:** With the North lines of said Northshore Phase One and the South lines of said Northshore Phase Three as follows:

South 89°43'56" West a distance of 190.05 feet to a point for a corner; South 00°58'56" West a distance of 3.55 feet to a point for a corner; South 89°43'56" West passing at 318.51 feet to the Southwest corner of said Phase Three and continuing a total distance of 1595.56 feet to the most Northerly Northwest corner of said Phase One;

**THENCE:** North 00°16'04" West a distance of 300.00 feet to a ½" iron rod found for a corner;

**THENCE:** South 89°43'56" West a distance of 127.37 feet to a ½" iron rod found at the point of curvature of a circular curve to the left having a central angle of 24°00'00", a radius of 650.00 feet, and a chord that bears South 77°43'56" West a distance of 270.29 feet;

**THENCE:** Along said curve an arc distance of 272.27 feet to a ½" iron rod found for a corner:

**THENCE:** South 65°43'56" West a distance of 285.66 feet to a ½" iron rod found at the point of curvature of a circular curve to the right having a central angle 14°28'26", a

radius of 350.00 feet, and a chord that bears South 72°58'09" West a distance of 88.18 feet;

**THENCE:** Along said curve an arc distance of 88.42 feet to a  $\frac{1}{2}$ " iron rod found for a corner:

**THENCE:** South 09°47'38" East passing at 297.25 feet to the Northwest corner Rockwall School Addition No. 2, an addition to the City of Rockwall and continuing a total distance of 315.00 feet to ½" iron rod found for corner:

**THENCE:** South 00°44'21" East a distance of 134.43 feet along the West line of said addition to a ½" iron rod set for corner at the Northeast corner of that tract of land conveyed to N.L. Lofland by deed recorded in Volume 29, Page 462, Deed Records, Rockwall County, Texas;

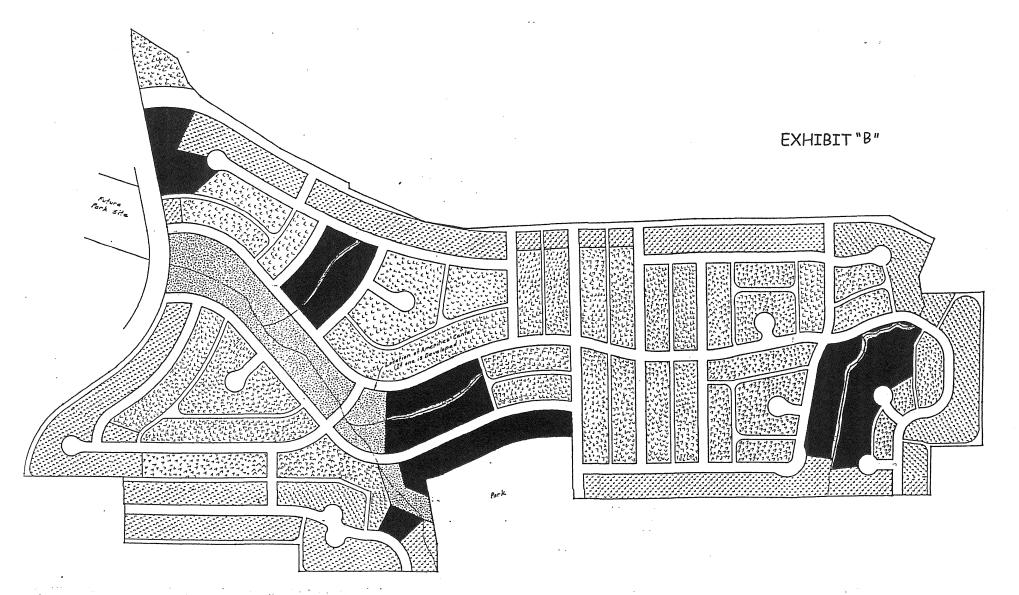
**THENCE:** South 89°36'50" West a distance of 377.53 feet generally along a fence and the North line of said Lofland tract to a ½" iron rod set for a corner;

**THENCE:** North 89°28'21" West a distance of 307.93 feet continuing along said fence to a ½" iron rod found for a corner at a fence corner post;

**THENCE:** North 00°30'20" East a distance of 127.33 feet to a fence corner post for a corner;

**THENCE:** North 89°29'00" West a distance of 544.40 feet to a ½" iron rod found for a corner at the most Northerly Southeast corner of the previously mentioned Northshore Phase 2B:

**THENCE:** Along the East and then the North lines of said addition as follows: North 00°31'00" East a distance of 190.00 feet to a ½" iron rod set for a corner; North 89°29'00" West a distance of 5.01 feet to a ½" iron rod set for a corner; North 00°31'00" East a distance of 140.00 feet to a ½" iron rod set for a corner at the most Northerly Northeast corner of said addition: North 89°29'00" West a distance of 500.68 feet to the **POINT OF BEGINNING** and containing 145.744 acres of land.



NOTE STREET ALIGNMENT SHOWN IS CONCEPTUAL ONLY.

118.1 ACRES - AREA ONE - MIN. LOT AREA=10,000 SQ.FT.-2,000 MIN. SQ.FT. PER DWELLING

19.6 ACRES - AREA TWO - MIN. LOT AREA-10,000 SQ.FT.-1,800 MIN. SQ.FT. PER DWELLING ASSUMING ALLEYS ARE WATVED ADJACENT TO DBAILWAYS, DWELLING UNITS WILL HAVE SIDE ENTRY GARAGES

8 ACRES - AREA THREE - PARK / GREENBELT

HAROLD L. EVANS
CONSULTING ENGINEER
2331 6US THOMASSON RD. SUITE 102
DALLAS, TEXAS 75228
PHONE (214) 328-6133
SCALE DATE JOB NO.
11-200' 11-23-93 9323-A

TABLE DATE DATE JOB NO.
14755 Preston Road, Suite 830, Dallas, Texas 75240

#### REASONS OF THE REQUEST

The city initiated planned development zoning change of "PD-41" – Planned Development No. 41, amendment of the City of Rockwall Comprehensive Zoning Ordinance (Ord. No. 83-23) and Ordinance No. 94-15 resulted from the Planned Development review process performed by the City of Rockwall Planning and Zoning Commission as required under the Planned Development section of the Comprehensive Zoning Ordinance.

Furthermore, the purposed of the change is to allow the development of a single-family residential homes comparable to those permitted on other tracts in the area. The development may include private amenities for the use an enjoyment of the residents within the proposed development. Other improvements include greenbelts and landscaping along North Lakeshore Drive and Alamo Drive for the use and enjoyment of the general public.

# PROPOSED PLANNED DEVELOPMENT DISTRICT FOR RESIDENTIAL USES

- In conjunction with development of the District, Developer may construct an amenity center for the exclusive use and enjoyment of the residents of the district. The location and facilities included within such amenity center shall be considered for approval by the City at the time of consideration of the development plan for the first phase of the development. The cost of operating and maintaining the amenity center shall be responsibility of the Developer and/or Homeowners Association formed by the Developer.
- 2. Exterior wall construction with the Planned Development district shall consist of a minimum of 75% masonry with no single elevation of any structure containing less than 50% of its exposed surface of masonry construction as specified herein. This requirement applies only to the first floor of the structure.
- 3. Developer shall dedicate to the City of Rockwall (subject to approval of the City) a linear greenbelt as indicated on the revised Concept Plan (Exhibit "B") made part hereto of this ordinance. The details of the greenbelt shall be considered for approval by the City at the time of consideration of the development plan for the first phase of the development. Developer shall construct a public street along both sides of the greenbelt and shall (with review and recommendation for approval by the City's Park Board) install for public use a paved hiking path between one of the said streets and the creek.
- 4. Developer shall dedicate a minimum of 10 feet of additional right-of-way along North Lakeshore Drive and 5 feet along Alamo Drive for the purposes of constructing screening walls, landscaping, irrigation systems (including coverage of the street parkway) and other improvements.
- 5. On those lots not accessible to a paved alley, garage doors shall be oriented so as to not face a public street (i.e. j-swing garage access)

# HILLCREST MEADOWS REVISED ZONING APPLICATION

Total Area of the Site

Area One – 10,000 s.f. Lots
Approximately 294 units\*

Area Two – 10,000 s.f. Lots
Assuming No Alleys

Area Three - Park / Greenbelt

145.7 Acres

145.7 Acres

145.7 Acres

145.7 Acres

The revised Concept Plan as reflected through this ordinance indicates the following percentages:

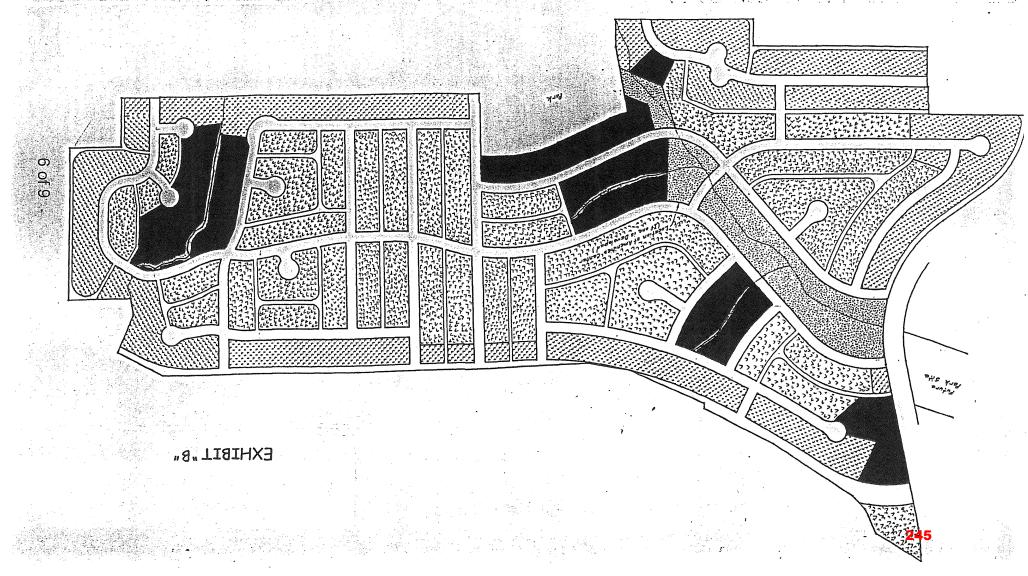
10,000 s.f. Lots 81 % by land area 84 % by total units 10,000 s.f. Lots 13 % by land area 16 % by total units

# HILLCREST MEADOWS PLANNED DEVELOPMENT NO. 41 AREA REQUIREMENTS – AREA ONE

1.	Maxir	num Lot Area -	10,000 square feet
2.	Maximum number of single family dwellings per lot -		1
3.	Minimum square footage per dwelling unit -		2,000 square feet
4.	Minimum Lot Width -		80 feet at the front building line
5.	Minin	num Lot Depth -	100 feet
6.	Minimum Depth of Front Setback -		25 feet
7.	Minin	num Depth of Rear Setback -	10 feet
8.	Minin	num Depth of Side Setback -	
	(a)	Internal Lot -	6 feet
	(b)	Sideyard set back (abutting street) -	15 feet
	(c)	Sideyard set back (abutting an arterial) -	20 feet
9.	Minimum distance between separate buildings on the same lot -		10 feet
10.	Maximum building area (as a percentage of lot area) - 35%		35%
11.	Maxir	num Height of Structures -	36 feet
12.	Minimum Number of off-street Parking spaces per unit (garage Area will not be considered) - 2		2

# HILLCREST MEADOWS PLANNED DEVELOPMENT NO. 41 AREA REQUIREMENTS – AREA TWO

1.	Maxin	num Lot Area -	10,000 square feet (without alleys)
4.	Maximum number of single family dwellings per lot -		1
5.		um square footage velling unit -	1,800 square feet
4.	Minimum Lot Width -		80 feet at the front building line
5.	Minim	um Lot Depth -	100 feet
6.	Minimum Depth of Front Setback -		25 feet
7.	Minimum Depth of Rear Setback -		10 feet
8.	Minimum Depth of Side Setback -		
	(a)	Internal Lot -	6 feet
	(b)	Sideyard set back (abutting street) -	15 feet
	(c)	Sideyard set back (abutting an arterial) -	20 feet
9.	Minimum distance between separate buildings on the same lot -		10 feet
10.	Maximum building area (as a percentage of lot area) - 35%		35%
11.	Maximum Height of Structures - 36 feet		36 feet
13.	Minimum Number of off-street Parking spaces per unit (garage Area will not be considered) - 2		2



HILLCREST MEADOWS **JAM ƏNINO**Z

14755 Preston Road, Suite 830, Dallas, Texas 75240

WAHR DEVELOPMENT CORP.

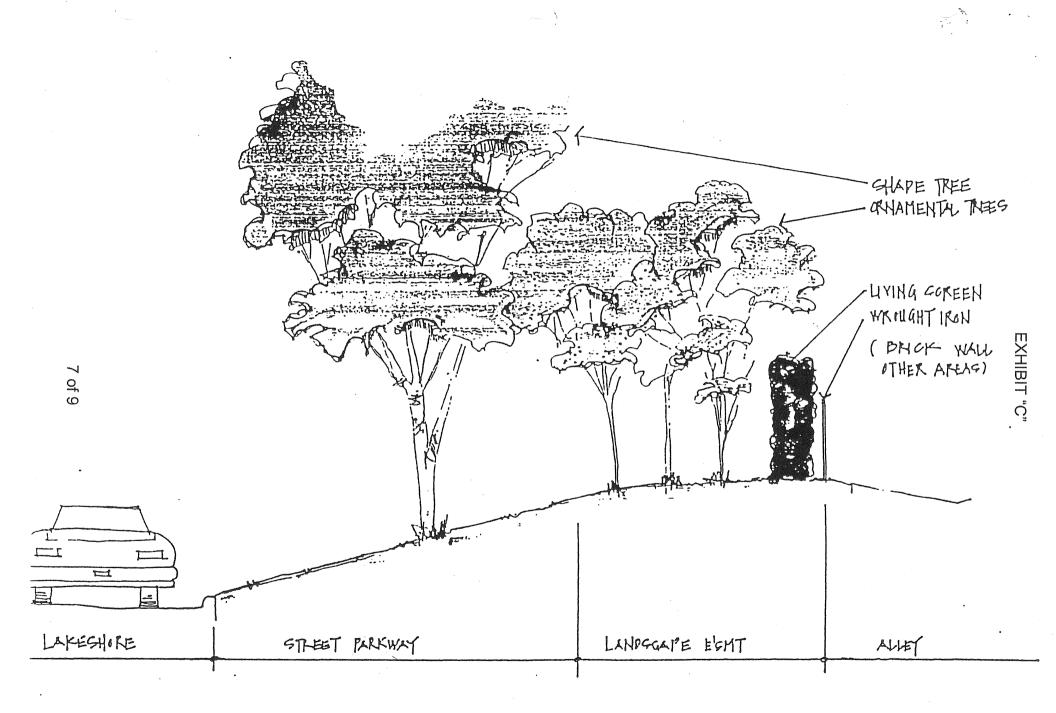
CONSULTING ENGINEER HAROLD L. EVANS

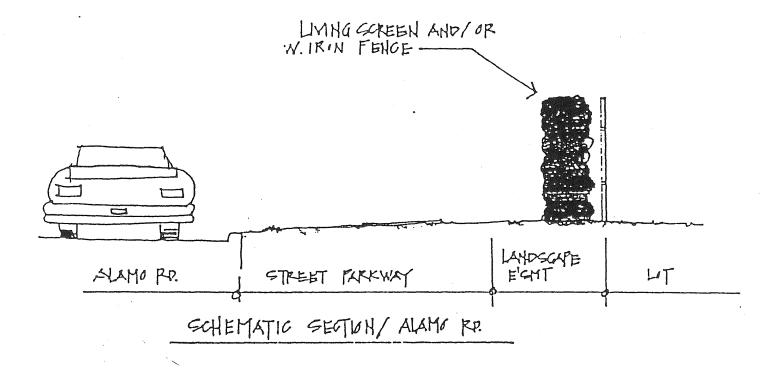
2331 EUS THOMASSON RD. SULTE 102 DALLAS, TEXAS 78228 PHONE (214) 328-8133

1811 ACRES - FINEND NET AND LOT AREA-10,000 SCFT-75,000 MIN
SQFT-7ER DWELTING
19 & ACRES - GREAT AND - MIN LOT AREA-10,000 SQFT-1,800 MIN
SQFT-7ER DWELTING ACSUMING ALLEYS ARE WAIVED
ADTACENT TO DRAINWAYS, DWELLING UNITS WILL HAVE
SQFT-7ER DWELTING ACSUMING ALLEYS ARE WAIVED
ADTACENT TO DRAINWAYS, DWELLING UNITS WILL HAVE
SIDE ENTRY BARAGES

NOTE STREET ALIGNMENT SHOWN IS CONCEPTUAL ONLY.

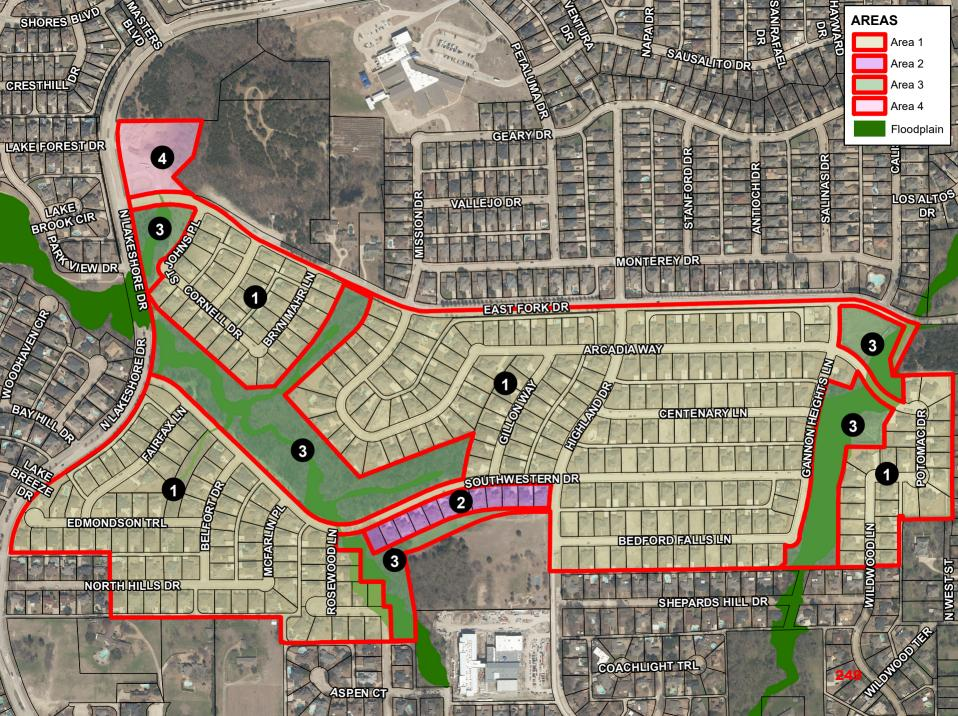
8 YOSES - WITTE YES THREE - PARK / GREENBELT





9 of 9

248



#### **CITY OF ROCKWALL**

#### **ORDINANCE NO. 21-XX**

AN ORDINANCE OF THE CITY COUNCIL OF THE CITY OF TEXAS AMENDING PLANNED DEVELOPMENT DISTRICT 41 (PD-41) [ORDINANCE NO.'S 94-15 & 01-27] AND THE UNIFIED DEVELOPMENT CODE [ORDINANCE NO. 04-38] OF THE CITY OF ROCKWALL, AS HERETOFORE AMENDED, FOR THE PURPOSE OF AMENDING PLANNED DEVELOPMENT DISTRICT 41 (PD-41) AND REZONING A 1.46-ACRE TRACT OF LAND FROM SINGLE-FAMILY 10 (SF-10) DISTRICT TO PLANNED DEVELOPMENT DISTRICT 41 (PD-41), BEING A ~145.744-ACRE TRACT OF LAND SITUATED WITHIN THE A. HANNA SURVEY, ABSTRACT NO. 98 AND THE J. G. B. JONES SURVEY, ABSTRACT NO. 124, CITY OF ROCKWALL, ROCKWALL COUNTY, TEXAS AND MORE FULLY DESCRIBED HEREIN BY EXHIBIT 'A' AND DEPICTED IN EXHIBIT 'B' OF THIS ORDINANCE; PROVIDING FOR SPECIAL CONDITIONS; PROVIDING FOR A PENALTY OF A FINE NOT TO EXCEED THE SUM OF TWO THOUSAND DOLLARS (\$2,000.00) FOR EACH OFFENSE; PROVIDING FOR A SEVERABILITY CLAUSE; PROVIDING FOR A REPEALER CLAUSE; PROVIDING FOR AN EFFECTIVE DATE.

WHEREAS, the City has received a request by Doug Galloway of Viaduct Development on behalf of GotRocks Properties, LLC for the approval of a zoning change from Single-Family 10 (SF-10) District to Planned Development District 41 (PD-41) for General Retail (GR) District land uses for a 1.46-acre tract of land being a portion of a larger 2.96-acre parcel of land identified as Lot 1, Block A, North Lake Shore Daycare Addition, City of Rockwall, Rockwall County, Texas, zoned Single-Family 10 (SF-10) District and Planned Development District 41 (PD-41) [Ordinance No.'s 94-15 & 01-27] for Single-Family 10 (SF-10) land uses, addressed as 1940 N. Lakeshore Drive, and more fully described in Exhibit 'A' of this ordinance as Tract 2, and depicted in Exhibit 'B' of this ordinance as a portion of Area 4, which hereinafter the combine acreage of Tracts 1 & 2 in Exhibit 'A' shall be referred to as the Subject Property and incorporated by reference herein; and,

WHEREAS, the Planning and Zoning Commission of the City of Rockwall and the governing body of the City of Rockwall in compliance with the laws of the State of Texas and the ordinances of the City of Rockwall have given the requisite notices by publication and otherwise, and have held public hearings and afforded a full and fair hearing to all property owners generally and to all persons interested in and situated in the affected area, and in the vicinity thereof, and the governing body in the exercise of its legislative discretion, has concluded that Planned Development District 41 (PD-41) [Ordinance No.'s 94-15 & 01-27], Specific Use Permit (SUP) No. S-057 [Ordinance No. 08-39], and the Unified Development Code [Ordinance No. 20-02] should be amended as follows:

NOW, THEREFORE, BE IT ORDAINED BY THE CITY COUNCIL OF THE CITY OF ROCKWALL, TEXAS:

**SECTION 1.** That the approval of this ordinance shall supersede all requirements stipulated in *Ordinance No.'s* 94-15, 01-27 & 08-39;

**SECTION 2.** That the *Subject Property* shall be used only in the manner and for the purposes authorized by this Planned Development District Ordinance and the Unified Development Code [*Ordinance No. 20-02*] of the City of Rockwall as heretofore amended, as amended herein by granting this zoning change, and as maybe amended in the future;

**SECTION 3.** That development of the *Subject Property* shall generally be in accordance with the *Concept Plan*, described in *Exhibit 'B'* of this ordinance, attached hereto and incorporated herein by reference as *Exhibit 'B'*, which is deemed hereby to be a condition of approval of the amended zoning classification for the *Subject Property*;

**SECTION 4.** That development of the *Subject Property* shall generally be in accordance with the *PD Development Standards*, described in *Exhibit 'C'* of this ordinance, attached hereto and incorporated herein by reference as *Exhibit 'C'*, which is deemed hereby to be a condition of approval of the amended zoning classification for the *Subject Property*;

**SECTION 5.** That the official zoning map of the City of Rockwall, Texas be corrected to reflect the change in zoning described here in.

**SECTION 6.** That any person, firm, or corporation violating any of the provisions of this ordinance shall be deemed guilty of a misdemeanor and upon conviction shall be punished by a penalty of fine not to exceed the sum of two thousand dollars (\$2,000.00) for each offense and each and every day such offense shall continue shall be deemed to constitute a separate offense;

**SECTION 7.** That if any section, paragraph, or provision of this ordinance or the application of that section, paragraph, or provision to any person, firm, corporation or situation is for any reason judged invalid, the adjudication shall not affect any other section, paragraph, or provision of this ordinance or the application of any other section, paragraph or provision to any other person, firm, corporation or situation, nor shall adjudication affect any other section, paragraph, or provision of the Unified Development Code [Ordinance No. 04-38], and the City Council declares that it would have adopted the valid portions and applications of the ordinance without the invalid parts and to this end the provisions for this ordinance are declared to be severable;

**SECTION 8.** The standards in this ordinance shall control in the event of a conflict between this ordinance and any provision of the Unified Development Code [*Ordinance No. 04-38*] of any provision of the *City Code*, ordinance, resolution, rule, regulation, or procedure that provides a specific standard that is different from and inconsistent with this ordinance. References to zoning district regulations or other standards in the Unified Development Code [*Ordinance No. 04-38*] (*including references to the Unified Development Code*), and references to overlay districts, in this ordinance or any of the *Exhibits* hereto are those in effect on the date this ordinance was passed and approved by the City Council of the City of Rockwall, Texas;

**SECTION 9.** That this ordinance shall take effect immediately from and after its passage;

PASSED AND APPROVED BY THE CITY COUNCIL OF THE CITY OF ROCKWALL, TEXAS, THIS THE 1<sup>ST</sup> DAY OF FEBRUARY, 2021.

	Jim Pruitt, <i>Mayor</i>
ATTEST:	
Kristy Cole, City Secretary	
APPROVED AS TO FORM:	
Frank J. Garza, City Attorney  1st Reading: January 19, 2021	

2<sup>nd</sup> Reading: February 1, 2021

#### Tract 1: Existing Planned Development District 41 (PD-41)

BEING a tract of land situated in the A. Hanna Survey, Abstract No. 98, and the J.G.B. Jones Survey, Abstract No. 124, Rockwall County, Texas, and being a part of that certain 262.474 acre tract of land described as *Tract 1*, in Special Warranty Deed, recorded in *Volume 147, Page 474* Deed Records, Rockwall County, Texas, and further being a part of that tract of land conveyed to Robert S. Folsom by Richard W. Pickens, by deed recorded in *Volume 100, Page 293*, and being part of a 85.873-acre tract of land conveyed to H. L. Williams by deed recorded in *Volume 51, Page 397*, and being part of a tract conveyed from Dickerson to Robert S. Folsom by deed recorded in *Volume 100, Page 677*, and part of a tract being conveyed from W. F. Barrow Jr. to R.S. Folsom by deed recorded in *Volume 102, Page 403*, and all of the above conveyances are recorded in the Deed Records of Rockwall County, Texas, and being more particularly described as follows:

BEGINNING at a ½" iron rod set at the intersection of the north line of Northshore Phase 2B, an addition to the City of Rockwall recorded in *Slide B, Page 324*, Plat Records, Rockwall County, Texas, with easterly line of N. Lakeshore Drive, 100-foot right-of-way;

THENCE along the easterly lines of N. Lakeshore Drive, all to ½" iron rods set for corner as follows:

North 4°49'27" East a distance of 13.66-feet to the beginning of a curve to the right, having a central angle 51°36'07", a radius of 450-feet, and a chord that bears North 30°37'30" East a distance of 391.72-feet;

Along said curve an arc distance of 405.28-feet to the end of said curve;

North 56°25'34" East a distance of 279.87-feet to the beginning of a curve to the left having a central angle of 67°17'45", a radius of 681.01-feet, and a chord that bears North 22°46'41" East a distance of 754.68-feet:

Along said curve an arc distance of 799.87-feet to the end of said curve;

North 10°52'11" West a distance of 800.41-feet to the beginning of a curve to the right having a central angle of 10°15'10", a radius of 750.00-feet, and a chord that bears North 5°44'36" West a distance of 134.03-feet;

Along said curve an arc distance of 134.21-feet to the end of said curve, and North 0°37'01" West a distance of 30.46-feet to the center of a public road (*Alamo Road*);

THENCE along the center of said public road as follows:

South 58°12'46" East a distance of 266.02-feet to a 1/2" iron rod set for corner;

South 24°18'28" East a distance of 129.52-feet to a ½" iron rod set for corner;

South 42°59'16" East a distance of 88.95-feet to a ½" iron rod set for corner;

South 56°23'18" East a distance of 465.30-feet to a ½" iron rod set for corner;

South 63°51'31" East a distance of 383.27-feet to a ½" iron rod set for corner at the northeast corner of said *Pickens Tract*;

THENCE South 1°08'58" East a distance of 25.74-feet to a ½" iron rod set for corner in a fence line on the southerly line of said road and at the northwest corner of said *Dickerson Tract*;

THENCE along said southerly line and generally with said fence line all ½" iron rods set for corner as follows:

South 65°56'58" East a distance of 403.91-feet;

South 81°00'39" East a distance of 206.91-feet;

North 88°14'11" East a distance of 1,150.00-feet;

North 81°00'39" East a distance of 965.12-feet:

South 63°00'39" East a distance of 247.93 feet-to a ½" iron rod set for corner at the northeast corner of said *Barrow Tract* and said *Tract* 1;

THENCE South 24°08'47" West a distance of 194.61-feet with the east line of said *Barrow Tract* and said *Tract 1* to a ½" iron rod set for corner at a fence post:

THENCE South 08°54'33" East a distance of 84.59-feet with an old fence line to a ½" iron rod set for corner on the north line of *Northshore Phase 3*, an addition to the City of Rockwall, recorded in *Slide A*, *Page 337*;

THENCE North 89°10'45" East a distance of 305.83-feet to the northeast corner of said addition;

THENCE South 01°10'53" West a distance of 522.77-feet with the east line od said addition to a point for a corner;

THENCE South 00°12'21" East a distance of 209.37-feet to the most northerly southeast corner of said addition;

THENCE South 89°26'01" West a distance of 252.98-feet to an "ell" corner of said addition;

THENCE South 00°58'56" West a distance of 232.75-to the southerly southeast corner of said addition and the most easterly northeast corner of *Northshore Phase 1*, recorded in *Slide A, Page 181*, Plat Records, Rockwall County, Texas;

THENCE with the north lines of said Northshore Phase 1 and the south lines of said Northshore Phase 3 as follows:

South 89°43'56" West a distance of 190.05-feet to a point for a corner;

South 00°58'56" West a distance of 3.55-feet to a point for a corner;

South 89°43'56" West passing at 318.51-feet to the southwest corner of said *Phase 3* and continuing a total distance of 1,595.56-feet to the most northerly northwest corner of said *Phase 1*;

THENCE North 00°16'04" West a distance of 300.00-feet to a ½" iron rod found for a corner;

THENCE South 89°43'56" West a distance of 127.37-feet to a ½" iron rod found at the point of curvature of a circular curve to the left having a central angle of 24°00'00", a radius of 650.00-feet, and a chord that bears South 77°43'56" West a distance of 270.29-feet;

THENCE along said curve an arc distance of 272.27-feet to a ½" iron rod found for a corner;

THENCE South 65°43'56" West a distance of 285.66-feet to a ½" iron rod found at the point of curvature of a circular curve to the right having a central angle 14°28'26", a radius of 350.00-feet, and a chord that bears South 72°58'09" West a distance of 88.18-feet;

THENCE along said curve an arc distance of 88.42-feet to a ½" iron rod found for a corner;

THENCE South 09°47'38" East passing at 297.25-feet to the northwest corner Rockwall School Addition No. 2, an addition to the City of Rockwall and continuing a total distance of 315.00-feet to ½" iron rod found for corner;

THENCE South 00°44'21" East a distance of 134.43-feet along the west line of said addition to a ½" iron rod set for comer at the northeast comer of that tract of land conveyed to N. L. Lofland by deed recorded in *Volume 29, Page 462*, Deed Records, Rockwall County, Texas;

THENCE South 89°36'50" West a distance of 377.53-feet generally along a fence and the north line of said Lofland tract to a ½" iron rod set for a corner:

THENCE North 89°28'21" West a distance of 307.93-feet continuing along said fence to a ½" iron rod found for a corner at a fence corner post;

THENCE North 00°30'20" East a distance of 127.33-feet to a fence corner post for a corner;

THENCE North 89°29'00" West a distance of 544.40-feet to a ½" iron rod found for a corner at the most northerly southeast corner of the previously mentioned *Northshore Phase 2B*;

THENCE Along the east and then the north lines of said addition as follows:

North 00°31'00" East a distance of 190.00-feet to a ½" iron rod set for a corner;

North 89°29'00" West a distance of 5.01-feet to a ½" iron rod set for a corner;

North 00°31'00" East a distance of 140.00-feet to a ½" iron rod set for a corner at the most northerly northeast corner of said addition.

THENCE North 89°29'00" West a distance of 500.68 feet to the POINT BEGINNING and containing 145.744-acres of land.

# <u>Tract 2: Single-Family 10 (SF-10) District Tract of Land Being Incorporated into Planned Development</u> District 41 (PD-41)

BEING a tract of land situated in the A. Hanna Survey, Abstract No. 98, and the N. Butler Survey, Abstract No. 21, Rockwall County, Texas, and part of the North Lakeshore Daycare Addition, as recorded on August 30, 2018 in the *Deed Records* of Rockwall County, Texas, and being more particularly described as follows:

BEGINNING at the most northeastern corner of the North Lakeshore Daycare Addition, an addition to the City of Rockwall, Block A, Lot 1, Rockwall Central Appraisal District *Property ID# 72086*;

THENCE Along the property lines and adjacent zoning boundary lines of said addition as follows:

South 13°21'59" West a distance of 186.68-feet for a corner:

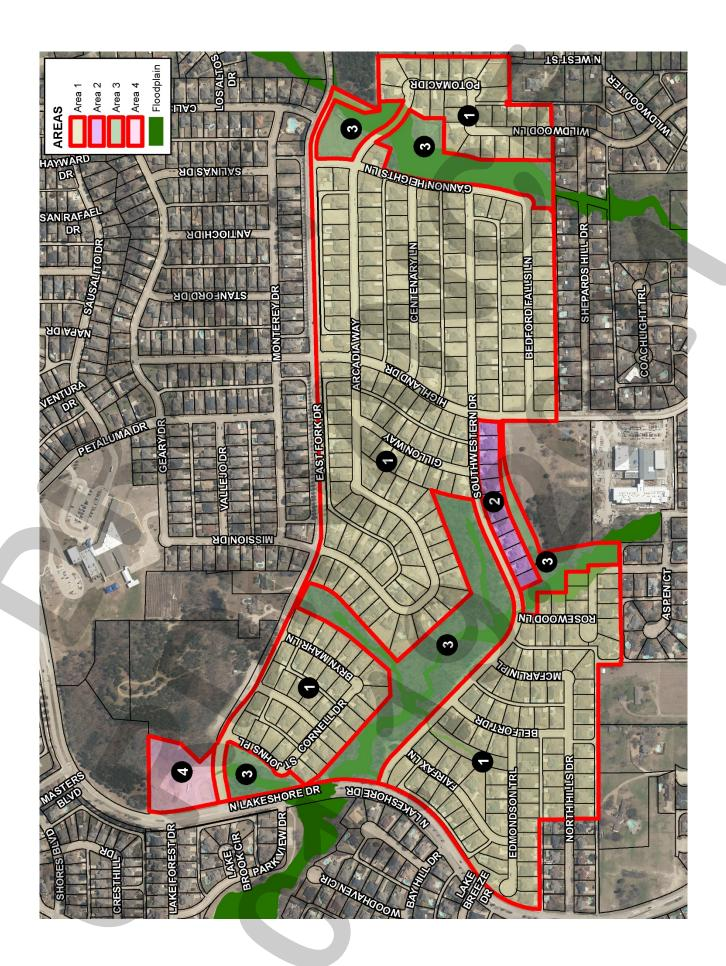
South 45°34'42" West a distance of 148.33-feet for a corner;

North 24°52'10" West a distance of 129.52-feet for a corner;

North 58°46'28" West a distance of 266.02-feet for a corner;

North 89°38'31" East a distance of 52.33-feet along the North boundary of the subdivision for a point; North 89°38'31" East continuing a distance of 419.29-feet to the *POINT BEGINNING* and containing

1.46-acres (63,457.121894 SF) of land.



#### (A) Purpose.

- (1) Ordinance No. 94-15. The purpose of the request is to permit the development of single-family homes comparable to those permitted on other tracts in the area. The development may include private amenities for the use and enjoyment of the residents within the subdivision. Other improvements will include greenbelts for the use and enjoyment of the general public and landscaping along N. Lakeshore Drive and Alamo Road.
- (2) <u>Ordinance No. 01-27</u>. The City initiated a zoning amendment to Planned Development District 41 (PD-41) in accordance with the Planned Development Review Process performed by the City of Rockwall Planning and Zoning Commission as required under the Planned Development of the Comprehensive Zoning Ordinance (*Ordinance No. 83-23*).
- (3) Ordinance No. \_. The purpose of this request is to incorporate a 1.46-acre tract of land into Planned Development District 41 (PD-41) and change a 2.96-acre property at the northeast corner of E. Fork Drive and N. Lakeshore Drive to allow limited General Retail (GR) District land uses and development standards.
- (B) <u>Areas 1 & 2: ~145.7-Acres [Phases 1, 2 & 3 of the Preserve Subdivision]</u>: The area identified as Areas 1 & 2 in Exhibit 'B' of this ordinance shall be subject to the following requirements:
  - (1) <u>Permitted Land Uses</u>. Areas 1 & 2 shall be subject to the permitted land uses stipulated for properties in a Single-Family 10 (SF-10) District as specified by Article 04, <u>Permissible Uses</u>, of the Unified Development Code (UDC) [Ordinance No. 20-02] of the City of Rockwall as heretofore amended, as amended herein by granting this zoning change, and as maybe amended in the future.
  - (2) <u>Lot Composition</u>. The lot composition shall conform to the following:

		Minimum Lot	Dwelling	Dwelling
Area	Acreage	Size (SF)	Units (#)	Unit (%)
1	~118.10-Acres	10,000 SF	294	84.24%
2	~19.60-Acres	10,000 SF	55	15.76%
TOTAL:	~145.70-Acres		349	100.00%

(3) <u>Density and Dimensional Requirements</u>. The following density and dimensional requirements are required for development on *Areas 1 & 2*:

Lot Type (see Concept Plan) ▶	AREA 1 (1)	AREA 2 (1) & (2)
Minimum Lot Area	10,000 SF	10,000 SF
Minimum Lot Width at Front Building Setback	80'	80'
Minimum Lot Depth	100'	100'
Minimum Front Yard Setback	25'	25'
Minimum Side Yard Setback	6'	6'
Minimum Side Yard Setback (Adjacent to a Residential Street)	15'	15'
Minimum Rear Yard Setback (Adjacent to an Arterial Street)	20'	20'
Minimum Rear Yard Setback	10'	10'
Minimum Area/Dwelling Unit (SF)	2,000 SF	2,000 SF
Minimum Distance Between Buildings	10'	10'
Maximum Lot Coverage	35%	35%
Maximum Height	36'	36'
Minimum Off-Street Parking Requirement (3)	2	2

#### General Notes:

- 1: Maximum number of single-family dwellings per lot is one (1).
- 2: Without alleyways.
- 3: Minimum two (2) car garage required.

- (4) <u>Masonry Requirements</u>. Exterior wall construction within the Planned Development District shall consist of a minimum of 75% masonry with no single elevation of any structure containing less than 50% of its exposed surface of masonry construction as specified herein. This requirement applies only to the first floor of the structure.
- (5) <u>Garage Orientation</u>. On lots <u>not</u> accessible by an alleyway, garage doors shall be oriented in a *Traditional Swing* or *J-Swing* (i.e. oriented so that the garage doors do not face onto a public street).
- (6) <u>Schematic Sections</u>. All development within *Areas 1 & 2* shall maintain conformance with the following schematics:

Figure 1: Park and Trail

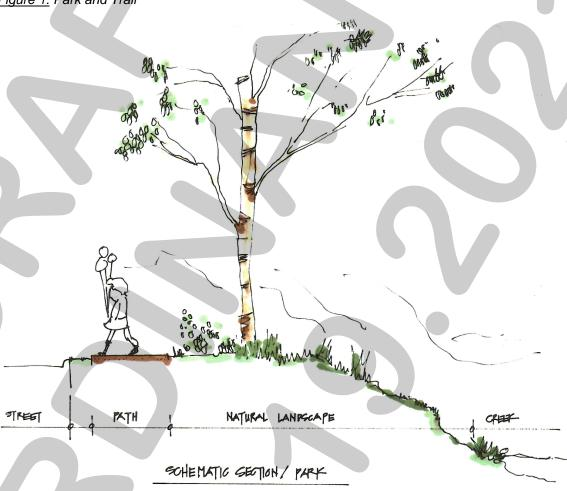
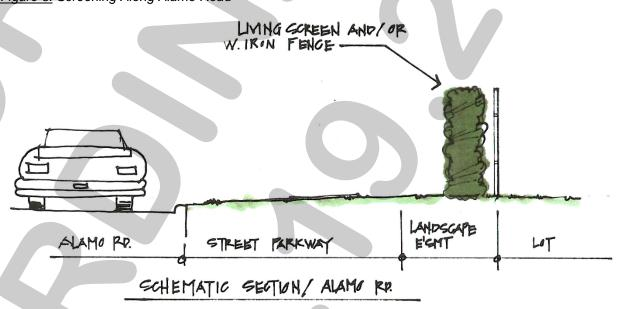


Figure 2: Screening Along N. Lakeshore Drive



SCHEMATIC SECTION / LAKE SHORE

Figure 3: Screening Along Alamo Road



- (C) <u>Area 3: 8.0-Acres [Greenbelt and Open Space]</u>: The area identified as *Area 3* in *Exhibit 'B'* of this ordinance shall be preserved as a greenbelt, and shall not be developed for any purpose other than to provide open space for the area identified as *Areas 1 & 2* in *Exhibit 'B'* of this ordinance.
- (D) <u>Area 4: 2.96-Acres [General Retail (GR) District]</u>: The area identified as *Area 4* in *Exhibit 'B'* of this ordinance shall be subject to the following requirements:

- (1) <u>Permitted Land Uses</u>. Area 4 shall be limited to the following land uses: [1] Medical Office Building, [2] Office Building, and [3] Daycare with Seven (7) or More Children. These land uses shall be subject to the Conditional Land Use Standards stipulated for a property in a General Retail (GR) District as required by Article 04, Permissible Uses, of the Unified Development Code (UDC) [Ordinance No. 20-02] of the City of Rockwall as heretofore amended, as amended herein by granting this zoning change, and as maybe amended in the future.
- (2) <u>Density and Dimensional Requirements</u>. Area 4 shall be subject to all of the development standards for a property in a General Retail (GR) District as stipulated by Article 05, *District Development Standards*, of the Unified Development Code (UDC) [Ordinance No. 20-02] of the City of Rockwall as heretofore amended, as amended herein by granting this zoning change, and as maybe amended in the future; however, the minimum lot depth for a property in Area 4 shall be 83-feet.
- (3) <u>General Overlay District Standards</u>. Area 4 shall be subject to the development requirements contained in Subsection 06.02, <u>General Overlay District Standards</u>, of Article 05, <u>District Development Standards</u>, of the Unified Development Code (UDC); however, only a ten (10) foot landscape buffer will be required along N. Lakeshore Boulevard and E. Fork Road.



#### **MEMORANDUM**

TO: Rick Crowley, City Manager

CC: Honorable Mayor and City Council

FROM: Ryan Miller, Director of Planning and Zoning

**DATE:** January 19, 2021

SUBJECT: Z2020-058; SPECIFIC USE PERMIT FOR AN ACCESSORY BUILDING AT

**507 S. CLARK STREET** 

Attachments

Case Memo

**Development Application** 

**Location Map** 

**HOA Notification Map** 

Neighborhood Notification Email

**Property Owner Notification Map** 

**Property Owner Notification List** 

**Public Notice** 

**Property Owner Notifications** 

Zoning Exhibit

Applicant's Letter

**Property Pictures** 

**Draft Ordinance** 

#### Summary/Background Information

Hold a public hearing to discuss and consider a request by David LeCour for the approval of an **ordinance** for a *Specific Use Permit (SUP)* for an accessory structure on a 0.50-acre parcel of land identified as Block 107 of the B. F. Boydston Addition, City of Rockwall, Rockwall County, Texas, zoned Single-Family 7 (SF-7) District, addressed as 507 S. Clark Street, and take any action necessary **(1st Reading).** 

#### **Action Needed**

The City Council is being asked to hold a public hearing and [1] approve, [2] approve with condition, or [3] deny the Specific Use Permit (SUP).



385 S. GOLIAD STREET • ROCKWALL, TX 75087 PHONE: (972) 771-7745 • EMAIL: PLANNING@ROCKWALL.COM

TO: Mayor and City Council

DATE: January 19, 2021
APPLICANT: David LeCour

CASE NUMBER: Z2020-058; Specific Use Permit for an Accessory Building at 507 S. Clark Street

#### **SUMMARY**

Hold a public hearing to discuss and consider a request by David LeCour for the approval of a Specific Use Permit (SUP) for an accessory structure on a 0.50-acre parcel of land identified as Block 107 of the B. F. Boydston Addition, City of Rockwall, Rockwall County, Texas, zoned Single-Family 7 (SF-7) District, addressed as 507 S. Clark Street, and take any action necessary.

#### **BACKGROUND**

The subject property was annexed prior to 1934 based on the August 25, 1934 Sanborn Map. At some point after August 25, 1934 the subject property was platted as Block 107, B. F. Boydston Addition. According to the City's historic zoning maps, the subject property was zoned Single-Family 3 (SF-3) District as of January 3, 1972. This designation changed between January 4, 1972 and May 15, 1983 to Single-Family 7 (SF-7) District based on the May 16, 1983 zoning map. According to the Rockwall County Appraisal District (RCAD) an 884 SF single-family home was constructed on the subject property in 1975. RCAD also indicates there is a 600 SF and a 70 SF accessory building on the subject property; however, according to the applicant these accessory buildings were removed from the subject property after they were damaged by storms in 2019.

### **PURPOSE**

The property owner and applicant -- David LeCour -- is requesting the approval of a Specific Use Permit (SUP) to allow the construction of an accessory building that exceeds the maximum square footage permitted for accessory buildings as stipulated by Subsection 07.04, Accessory Structure Development Standards, of Article 05, District Development Standards, of the Unified Development Code (UDC).

#### **ADJACENT LAND USES AND ACCESS**

The subject property is addressed as 507 S. Clark Street. The land uses adjacent to the subject property are as follows:

North:

Directly north of the subject property are six (6) parcels of land (*i.e.* 503, 501, 407, 405, 403 S Clark Street), three (3) vacant, three (3) with single-family homes, and all zoned Single-Family 7 (SF-7) District. Beyond this are five (5) single-family homes within the Old Town Rockwall Historic District, zoned Single-Family 7 (SF-7) District. Beyond this is Hartman Street, which is identified as a R2 (*i.e.* residential, two [2] lane, undivided roadway) on the City's Master Thoroughfare Plan contained in the OURHometown Vision 2040 Comprehensive Plan.

South:

Directly south of the subject property are eight (8) single-family homes (*i.e.* 509, 511, 513, 515, 601, 603, 605, and 607 S. Clark Street) zoned Two-Family (2F) District. Beyond this are three (3) parcels of land (703, 705, and 709 E. Boydstun Avenue) zoned Planned Development District 52 (PD-52) for Two-Family (2F) District land uses. Beyond this is E. Boydstun Avenue, which is identified as a *Minor Collector* on the City's Master Thoroughfare Plan contained in the OURHometown Vision 2040 Comprehensive Plan.

East: Directly east of the subject property are three (3) parcels of land (*i.e.* 502 and 506 Renfro Street) zoned Single-Family 7 (SF-7) District. Beyond this is Renfro Street, which is identified as a Minor Collector on the City's Master Thoroughfare Plan contained in the OURHometown Vision 2040 Comprehensive Plan.

<u>West</u>: Directly west of the subject property is S. Clark Street, which is identified as a *Minor Collector* on the City's Master Thoroughfare Plan contained in the OURHometown Vision 2040 Comprehensive Plan. Beyond this is the Mill Co. Subdivision, which is comprised of 14 lots. Six (6) of the lots are zoned Commercial (C) District and eight (8) are zoned Two-Family (2F) District. Beyond this is Sherman Street, which is identified as a R2 (*i.e. residential, two* [2] lane, undivided roadway) on the City's Master Thoroughfare Plan contained in the OURHometown Vision 2040 Comprehensive Plan.

#### CHARACTERISTICS OF THE REQUEST

The applicant has submitted an application, survey, and photos requesting to permit a 35-foot by 20-foot (or 700 SF) accessory building. The applicant indicated in the Planning and Zoning Commission Work Session meeting on December 29, 2020 that the accessory building's façade will be clad in unpainted corrugated aluminum. The proposed accessory structure will not be set on a permanent foundation (i.e. no concrete slab foundation), and will utilize individual posts set in concrete in lieu of framing (i.e. the structure will be a pole barn) in much the same way agricultural structure is constructed. The structure will be ~11-feet, 2-inches in total height, and be situated at the rear of the subject property — adjacent to the southern property line — approximately 79-feet from the rear property line and twelve (12) feet from the side yard property line. Staff should note that the applicant started construction on the structure without a permit, and currently several poles have been erected (see picture in the attached packet).

#### **CONFORMANCE WITH THE CITY'S CODES**

According to Subsection 07.04, Accessory Structure Development Standards, of Article 05, District Development Standards, of the Unified Development Code (UDC), the Single-Family 7 (SF-7) District allows a total of two (2) accessory buildings each being 144 SF in size or one (1) accessory building at 144 SF in size and one (1) detached garage at 625 SF in size. In addition, accessory buildings are limited to a maximum height of 15-feet and a minimum setback of three (3) feet from the rear property line and six (6) feet from the side property line. Accessory buildings are required to have a minimum of six (6) feet of separation from any other primary or accessory structure. This section of the code goes on to state, "(a)ccessory buildings and structures shall be architecturally compatible with the primary structure, and be situated behind the front façade of the primary structure ... [and] (a)ccessory buildings and structures not meeting the size requirements stipulated by this section shall require a Specific Use Permit (SUP)." In addition, the section states that "(a)ll accessory buildings that are not portable accessory buildings require a permanent concrete foundation."

#### **STAFF ANALYSIS**

In this case, the applicant's request conforms with the setback and height requirements for accessory buildings; however, the proposed size of the accessory building exceeds the maximum permissible size by 556 SF. Staff performed a review of the aerial imagery of the homes in the surrounding area (a total of 33 single-family homes are in this area) and determined that there does not appear to be any accessory buildings in the area of a similar size as to what the applicant is proposing. Staff should also note that 15 of the 33 homes surveyed had accessory structures, with the largest accessory structure observed being a detached garage (built in 1964) that is 800 SF. The average size of all accessory structures analyzed is 304 SF, and the average size of the accessory structures excluding detached garages is 182 SF. Staff should also note that the proposed exterior cladding (i.e. unpainted corrugated aluminum) does not appear to be compatible with the primary structure, and the foundation is atypical for accessory buildings on residential lots; however, the approval of a Specific Use Permit (SUP) request is a discretionary decision for the City Council pending a recommendation from the Planning and Zoning Commission. If this request is approved the applicant must have a surveyor complete a survey of the subject property to ensure the proposed building is not within the 100-floodplain or encroaching any easements. The completion of this survey is listed as a condition of approval. With all this being said, the approval of a Specific Use Permit (SUP) request is a discretionary decision for the City Council pending a recommendation from the Planning and Zoning Commission.

#### **NOTIFICATIONS**

On December 22, 2020, staff mailed 85 notices to property owners and occupants within 500-feet of the subject property. Staff also notified the Park Place Homeowner's Association (HOA), which is the only HOA/Neighborhood Organizations that is within 1,500-feet of the subject property participating in the Neighborhood Notification Program. Additionally, staff posted a sign on the subject property, and advertised the public hearings in the Rockwall Herald Banner as required by the Unified Development Code (UDC). At the time this report was drafted staff had received the following:

(1) Three (3) property owner notifications from property owners within the notification area (*i.e.* within the 500-foot buffer) in favor of the applicant's request.

#### **CONDITIONS OF APPROVAL**

If the City Council chooses to approve the applicant's request for a Specific Use Permit (SUP) for an accessory building that exceeds the maximum permissible size, then staff would propose the following conditions of approval:

- (1) The applicant shall be responsible for maintaining compliance with the operational conditions contained in the SUP ordinance and which are detailed as follows:
  - (a) The Accessory Building shall generally conform to the concept plan and the conceptual building elevations depicted in Exhibits 'B' & 'C' of the Specific Use Permit (SUP) ordinance; and
  - (b) The Accessory Building shall not exceed a maximum size of 700 SF; and
  - (c) The subject property shall not have more than one (1) accessory building.
- (2) A survey of the property must be completed to ensure the proposed building is not within the 100-floodplain or any established easements;
- (3) The applicant will need to apply for a building permit from the Building Inspections Department; and
- (4) Any construction resulting from the approval of this zoning change shall conform to the requirements set forth by the Unified Development Code (UDC), the International Building Code (IBC), the Rockwall Municipal Code of Ordinances, city adopted engineering and fire codes and with all other applicable regulatory requirements administered and/or enforced by the state and federal government.

#### PLANNING AND ZONING COMMISSION

On January 12, 2021, the Planning and Zoning Commission voted to recommend approval of the Specific Use Permit (SUP) by a vote of 5-2, with Commissioners Conway and Womble dissenting.



**Platting Application Fees:** 

[ ] Master Plat (\$100.00 + \$15.00 Acre) 1

[ ] Preliminary Plat (\$200.00 + \$15.00 Acre) 1

Owner's Signature

Notary Public in and for the State of Texas

## **DEVELOPMENT APPLICATION**

City of Rockwall Planning and Zoning Department 385 S. Goliad Street Rockwall, Texas 75087

STAFF	USE	ONLY	•

PLANNING & ZONING CASE NO.

72070-058

<u>NOTE:</u> THE APPLICATION IS NOT CONSIDERED ACCEPTED BY THE CITY UNTIL THE PLANNING DIRECTOR AND CITY ENGINEER HAVE SIGNED BELOW.

DIRECTOR OF PLANNING:

[ ] Zoning Change (\$200.00 + \$15.00 Acre) <sup>1</sup>
[ ] Specific Use Permit (\$200.00 + \$15.00 Acre) <sup>1</sup>

CITY ENGINEER:

**Zoning Application Fees:** 

Please check the appropriate box below to indicate the type of development request [SELECT ONLY ONE BOX]:

[ ] Replat (\$300.0 [ ] Amending or I [ ] Plat Reinstate Site Plan Applicat [ ] Site Plan (\$250	0.00 + \$20.00 Acre)	) 0.00)	Other Application [ ] Tree Remova [ ] Variance Reconstance Reconstance Notes: 1: In determining the	al (\$75.00)	e when multiplying by the
PROPERTY INFO					
Address	507	S. CLARK	RockuAc	( R, 750,	87
Subdivision					Block
General Location	BETU	JEEN STOP	RHS +51	F. MARY	
ZONING, SITE P		TING INFORMATION		,	
Current Zoning			Current Use		
Proposed Zoning			Proposed Use		
Acreage		Lots [Curr	ent]	Lots [Proposed]	
				the City no longer has flexibility ndar will result in the denial of yo	
OWNER/APPLIC	ANT/AGENT II	NFORMATION [PLEASE PI	RINT/CHECK THE PRIMARY CO	NTACT/ORIGINAL SIGNATURES A	ARE REQUIRED]
[ $\sqrt{\ }$ ] Owner	DAVID	LECOUR	[ ] Applicant		
Contact Person		2001	Contact Person		
Address	5075,	LECOUR	Address		
City, State & Zip	Rocku	1ALL TX.75	OS City, State & Zip		
Phone	97277	24916	Phone		
E-Mail	LECO	URGATT. N	ET E-Mail		
<b>NOTARY VERIFI</b> Before me, the undersign this application to be tree	CATION [REQUIRE gned authority, on this	ed] day personally appeared Dat		[Owner] the undersigned, who	stated the information on
cover the cost of this ap that the City of Rockwo permitted to reproduce information."	plication, has been pai all (i.e. "City") is autho any copyrighted infori	id to the City of Rockwall on this rized and permitted to provide i mation submitted in conjunction	the 17 day of 1866 information contained within the with this application, if such rep	ne and correct; and the application B(G), 20 D. By signis application to the public. The production is associated or in res	ning this application, I agree e City is also authorized and ponse to a request for public
Given under my hand ai	nd seal of office on this	s the <u>17</u> day of <u>Doc</u>	cember, 20 ZD		NOTARY PUBLIC STATE OF TEXAS

ExiKa Minlare Z





# City of Rockwall Planning & Zoning Department 385 S. Goliad Street

Planning & Zoning Department 385 S. Goliad Street Rockwall, Texas 75032 (P): (972) 771-7745 (W): www.rockwall.com The City of Rockwall GIS maps are continually under development and therefore subject to change without notice. While we endeavor to provide timely and accurate information, we make no guarantees. The City of Rockwall makes no warranty, express or implied, including warranties of merchantability and fitness for a particular purpose. Use of the information is the sole responsibility of the user.

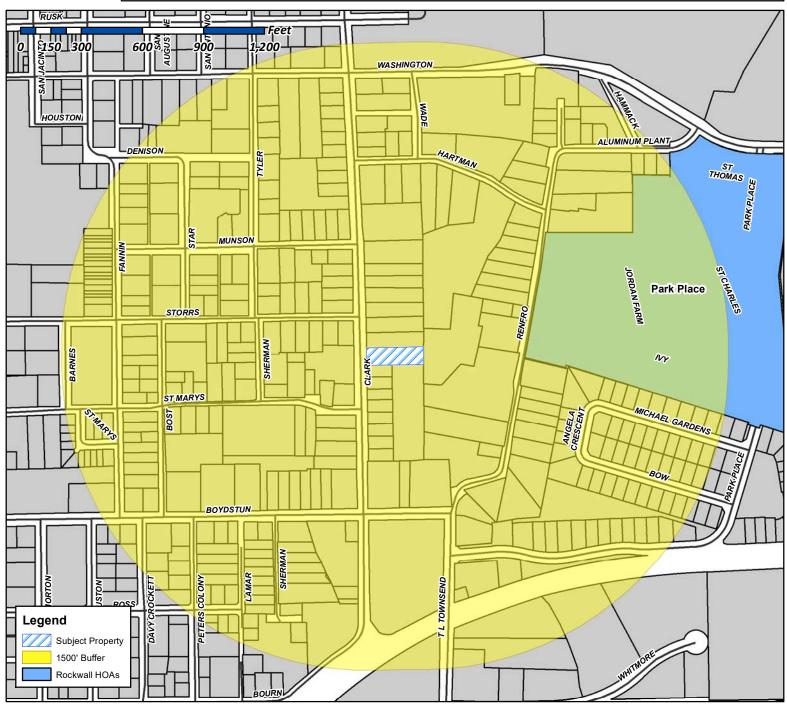




## City of Rockwall

Planning & Zoning Department 385 S. Goliad Street Rockwall, Texas 75087 (P): (972) 771-7745 (W): www.rockwall.com The City of Rockwall GIS maps are continually under development and therefore subject to change without notice. While we endeavor to provide timely and accurate information, we make no guarantees. The City of Rockwall makes no warranty, express or implied, including warranties of merchantability and fitness for a particular purpose. Use of the information is the sole responsibility of the user.





Case Number: Z2020-058

Case Name: SUP for an Accessory Structure

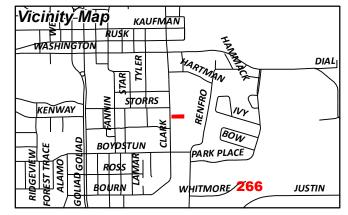
Case Type: Zoning

Zoning: Single-Family 7 (SF-7) District

Case Address: 507 S. Clark Street

Date Created: 12/19/2020

For Questions on this Case Call (972) 771-7745



#### Miller, Ryan

From: Gamez, Angelica

Sent: Tuesday, December 22, 2020 12:13 PM
Cc: Miller, Ryan; Gonzales, David; Lee, Henry
Neighborhood Notification Program 172020

**Subject:** Neighborhood Notification Program [Z2020-058]

Attachments: Public Notice (12.21.2020).pdf; HOA Map (12.19.2020).pdf

HOA/Neighborhood Association Representative:

Per your participation in the <u>Neighborhood Notification Program</u>, you are receiving this notice to inform your organization that a zoning case has been filed with the City of Rockwall that is located within 1,500-feet of the boundaries of your neighborhood. As the contact listed for your organization, you are encouraged to share this information with the residents of your subdivision. Please find the attached map detailing the property requesting to be rezoned in relation to your subdivision boundaries. Additionally, below is the summary of the zoning case that will be published in the Rockwall Herald Banner on <u>December 25, 2020</u>. The Planning and Zoning Commission will hold a public hearing on <u>Tuesday</u>, <u>January 12, 2021 at 6:00 PM</u>, and the City Council will hold a public hearing on <u>Tuesday</u>, <u>January 19, 2021 at 6:00 PM</u>. Both hearings will take place at 6:00 PM at City Hall, 385 S. Goliad, Rockwall, TX 75087.

All interested parties are encouraged to submit public comments via email to <a href="Planning@rockwall.com">Planning@rockwall.com</a> at least 30 minutes in advance of the meeting. Please include your name, address, and the case number your comments are referring to. These comments will be read into the record during each of the public hearings. Additional information on all current development cases can be found on the City's website:

https://sites.google.com/site/rockwallplanning/development/development-cases.

#### Z2020-058 SUP for an Accessory Structure

Hold a public hearing to discuss and consider a request by David LeCour for the approval of a <u>Specific Use Permit (SUP)</u> for an accessory structure on a 0.50-acre parcel of land identified as Block 107 of the B. F. Boydston Addition, City of Rockwall, Rockwall County, Texas, zoned Single-Family 7 (SF-7) District, addressed as 507 S. Clark Street, and take any action necessary.

Thank you,

## Angelica Gamez

Planning & Zoning Coordinator City of Rockwall 972.771.7745 Office 972.772.6438 Direct http://www.rockwall.com/planning/

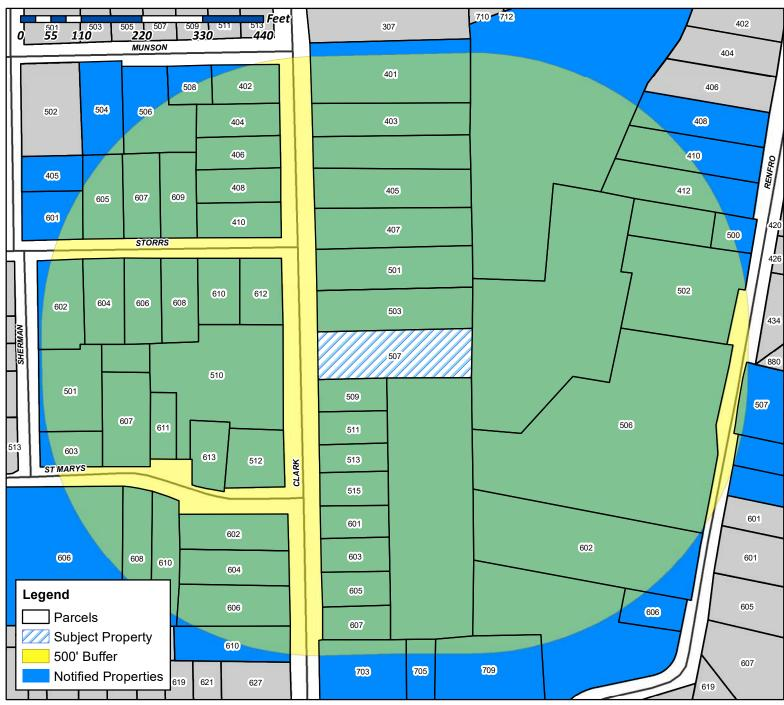
This email was scanned by Bitdefender



# **City of Rockwall**

Planning & Zoning Department 385 S. Goliad Street Rockwall, Texas 75087 (P): (972) 771-7745 (W): www.rockwall.com The City of Rockwall GIS maps are continually under development and therefore subject to change without notice. While we endeavor to provide timely and accurate information, we make no guarantees. The City of Rockwall makes no warranty, express or implied, including warranties of merchantability and fitness for a particular purpose. Use of the information is the sole responsibility of the user.





Case Number: Z2020-058

Case Name: SUP for an Accessory Structure

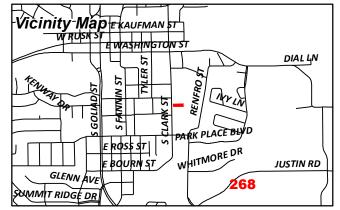
Case Type: Zoning

Zoning: Single-Family 7 (SF-7) District

Case Address: 507 S. Clark Street

Date Created: 12/19/2020

For Questions on this Case Call (972) 771-7745





MCCALLUM DARRELL 1 SOAPBERRY LN ROCKWALL, TX 75087 ANGEL NADA 11014 ITASCA DR DALLAS, TX 75228 OLIVARES JAIME 1209 QUAIL DR GARLAND, TX 75040

GADDIS DANNY E 12922 EPPS FIELD RD FARMERS BRANCH, TX 75234 TUTTLE LEON ETUX 1408 DHAKA DR ROCKWALL, TX 75087 GROOVYS BUSINESS PROPERTIES, LLC - SERIES
602 S CLARK
143 STONELEIGH DRIVE
HEATH, TX 75032

HOGUE MIKE & VICKY 1498 HUBBARD DR FORNEY, TX 75126

LOWREY DAVID D 2070 PONTCHARTRAIN ROCKWALL, TX 75087 RICHARD HARRIS AND JUDY HARRIS FAMILY TRUST RICHARD AND JUDY HARRIS- TRUSTEES 210 GLENN AVENUE ROCKWALL, TX 75087

J&M WARDELL HOLDINGS LLC 215 GRIFFIN AVENUE FATE, TX 75189 MUNSON PARTNERS 1 LLC 2241 AUBURN AVE DALLAS, TX 75214 BOWEN CHASE AND PERRY BOWEN 230 MYERS ROAD HEATH, TX 75032

GLASS JO KAY HARRIS 301 MEADOWDALE ROCKWALL, TX 75087 HAMANN KRISTIE M 315 ROLLING MEADOWS CIR ROCKWALL, TX 75087 COWAN JAMES MICHAEL AND PHYLLIS DIANE 3299 ROCHELLE RD ROCKWALL, TX 75032

BRYAN KYLE & HALEY BROOKE 401 E KAUFMAN ST ROCKWALL, TX 75087 PITTMAN MICHAEL J & JANIS A 401 S CLARK ST ROCKWALL, TX 75087 PANTOJA ANGEL & DENESYN FIGUEROA 402 S CLARK STREET ROCKWALL, TX 75087

PITTMAN MICHAEL J JR & JANIS 403 S CLARK ST ROCKWALL, TX 75087 TUTTLE LEON ETUX 404 S CLARK ST ROCKWALL, TX 75087 LIVINGSTON JUSTIN R & BROOKE D 405 S CLARK ST ROCKWALL, TX 75087

TOVAR LUIS & MARICELA 405 TYLER ST ROCKWALL, TX 75087 SOLID ROCK HOLDINGS LLC 406 S CLARK ST ROCKWALL, TX 75087 BOWEN CHASE AND PERRY BOWEN 407 S CLARK ST ROCKWALL, TX 75087

RICHARD HARRIS AND JUDY HARRIS FAMILY TRUST RICHARD AND JUDY HARRIS- TRUSTEES 408 RENFRO ST ROCKWALL, TX 75087

BOSS MORRIS E AND DEBRA K BOSS 408 RIDGEVIEW ROCKWALL, TX 75087

GADDIS CAMILLE D 408 SOUTH CLARK STREET ROCKWALL, TX 75087

RICHARD HARRIS AND JUDY HARRIS FAMILY TRUST RICHARD AND JUDY HARRIS- TRUSTEES 410 RENFRO ST ROCKWALL, TX 75087

SIMS CHRIS AND TERESA 410 S CLARK ST ROCKWALL, TX 75087 RICHARD HARRIS AND JUDY HARRIS FAMILY TRUST RICHARD AND JUDY HARRIS- TRUSTEES 412 RENFRO ST ROCKWALL, TX 75087 RICHARD HARRIS AND JUDY HARRIS FAMILY TRUST RICHARD AND JUDY HARRIS- TRUSTEES 500 RENFRO ST ROCKWALL, TX 75087

STARK ROBERT CLAYTON 501 SHERMANST ROCKWALL, TX 75087 BRYAN KYLE & HALEY BROOKE 501 S CLARK ROCKWALL, TX 75087

SAMPLES ELVA NELL 502 RENFRO ST ROCKWALL, TX 75087 BRYAN KYLE & HALEY BROOKE 503 S CLARK ROCKWALL, TX 75087 EARNHEART JOHN L 504 MUNSON ST ROCKWALL, TX 75087

EARNHEART JOHN L 506 MUNSON ST ROCKWALL, TX 75087 WARDELL JOHN P AND JULIE ANN C 506 RENFROST ROCKWALL, TX 75087 HITT FLOYD ESTATE
DOROTHY SUE HITT MATTHIES AND
507 RENFRO ST
ROCKWALL, TX 75087

LECOUR DAVID & RENEE 507 S CLARK ST ROCKWALL, TX 75087 MUNSON PARTNERS 1 LLC 508 MUNSON ST ROCKWALL, TX 75087 HAMANN KRISTIE M 509 S CLARK ST ROCKWALL, TX 75087

DEL BOSQUE RODOLFO 510 S CLARK ROCKWALL, TX 75087 HAMANN KRISTIE M 511 S CLARK ST ROCKWALL, TX 75087 DEL BOSQUE RODOLFO 512 S CLARK ROCKWALL, TX 75087

HOGUE ALLEN 513 RIDGEVIEW DR ROCKWALL, TX 75087 JIMENEZ ANTONIO P CRUZ AND NORMA L CRUZ HERNANDEZ 513 S CLARK ST ROCKWALL, TX 75087

GLASS JO KAY HARRIS 515 S CLARK ST ROCKWALL, TX 75087

TOVAR LUIS & MARICELA 601 STORRS ST ROCKWALL, TX 75087 GLASS JO KAY HARRIS 601 S CLARK ST ROCKWALL, TX 75087 HOGUE CAROLYN SUE 602 RENFRO ROCKWALL, TX 75087

JAMGOCHIAN MICHAEL W 602 STORRS STREET ROCKWALL, TX 75087 GROOVYS BUSINESS PROPERTIES, LLC - SERIES
602 S CLARK
602 S CLARK ST
ROCKWALL, TX 75087

COWAN JAMES MICHAEL AND PHYLLIS DIANE 603 ST MARYS ST ROCKWALL, TX 75087

RIVERA SARA ELIA 603 S CLARK ST ROCKWALL, TX 75087 JONES PEGGY 604 STORRS ST ROCKWALL, TX 75087 J&M WARDELL HOLDINGS LLC 604 S CLARK ST ROCKWALL, TX 75087

CASTILLO JUAN JAIME 605 S CLARK ST ROCKWALL, TX 75087 DAVIS JIMMY JACK 605 STORRS ST ROCKWALL, TX 75087 WARDELL JOHN P & JULIE C 606 RENFRO ST ROCKWALL, TX 75087

WILKERSON CLAUDE JR  606 SAINT MARY ST  ROCKWALL, TX 75087  DAVIS AMY M AND WESLEY D  606 STORRS STREET  ROCKWALL, TX 75087		HOGUE MIKE & VICKY 606 S CLARK ST ROCKWALL, TX 75087
STARK ROBERT SCOTT	OLIVO DANIELA AND ALFRED	HALDEMAN MICHAEL
607 SAINT MARY ST	607 SOUTH CLARK STREET	607 STORRS ST
ROCKWALL, TX 75087	ROCKWALL, TX 75087	ROCKWALL, TX 75087
BOSS MORRIS E AND DEBRA K BOSS 608 ST MARYS ST ROCKWALL, TX 75087	LOWREY DAVID D 608 STORRS ST ROCKWALL, TX 75087	GADDIS DANNY E 609 STORRS ST ROCKWALL, TX 75087
FARRELL KIMBERLY A	JOHNSTON SHERRI A	HOGUE MIKE & VICKY
610 SAINT MARY ST	610 STORRS ST	610 S CLARK ST
ROCKWALL, TX 75087	ROCKWALL, TX 75087	ROCKWALL, TX 75087
H & M TOOL AND DIE CO	ANGEL NADA	MCCALLUM DARRELL
611 SAINT MARY ST	612 STORRSST	613 ST MARYS PL
ROCKWALL, TX 75087	ROCKWALL, TX 75087	ROCKWALL, TX 75087
HOGUE ALLEN	HOGUE ALLEN	HOGUE MIKE AND VICKY
703 E BOYSTUN AVE	705 E BOYDSTUN AVE	709 E BOYDSTUN AVE
ROCKWALL, TX 75087	ROCKWALL, TX 75087	ROCKWALL, TX 75087
STARK ROBERT CLAYTON	STARK ROBERT C	WARDELL JOHN P AND JULIE ANN C
710 AGAPE ST	710 AGAPE ST	880 IVY LANE
ROCKWALL, TX 75087	ROCKWALL, TX 75087	ROCKWALL, TX 75087
WARDELL JOHN P & JULIE C 880 IVY LN ROCKWALL, TX 75087	SOLID ROCK HOLDINGS LLC 904 CAMPTON CT ROCKWALL, TX 75032	HITT FLOYD ESTATE  DOROTHY SUE HITT MATTHIES AND LYNDEL RAY TIPTON JR INDEPENDENT CO EXECUTORS 7836 YAMINI DR  DALLAS, TX 75230
DEL BOSQUE RODOLFO PO BOX 2437 ROCKWALL, TX 75087		

Property Owner and/or Resident of the City of Rockwall:

You are hereby notified that the City of Rockwall Planning and Zoning Commission and City Council will consider the following application:

#### Case No. Z2020-058: Specific Use Permit for Accessory Structure

Hold a public hearing to discuss and consider a request by David LeCour for the approval of a <u>Specific Use Permit (SUP)</u> for an accessory structure on a 0.50-acre parcel of land identified as Block 107 of the B. F. Boydston Addition, City of Rockwall, Rockwall County, Texas, zoned Single-Family 7 (SF-7) District, addressed as 507 S. Clark Street, and take any action necessary.

For the purpose of considering the effects of such a request, the Planning and Zoning Commission will hold a public hearing on <u>Tuesday, January 19, 2021 at 6:00 PM</u>, and the City Council will hold a public hearing on <u>Tuesday, January 19, 2021 at 6:00 PM</u>. These hearings will be held in the City Council Chambers at City Hall, 385 S. Goliad Street.

As an interested property owner, you are invited to attend these meetings. If you prefer to express your thoughts in writing please return the form to:

Henry Lee Rockwall Planning and Zoning Dept. 385 S. Goliad Street Rockwall, TX 75087

You may also email your comments to the Planning Department at planning@rockwall.com. If you choose to email the Planning Department please include your name and address for identification purposes.

Your comments must be received by <u>Tuesday, January 19, 2021 at 4:00 PM</u> to ensure they are included in the information provided to the City Council.

USE THIS OR CODE

TO THE WEBSITE

Sincerely,

Ryan Miller, AICP Director of Planning & Zoning

MORE INFORMATION ON THIS CASE CAN BE FOUND AT: https://sites.google.com/site/rockwallplanning/development/development-cases

MORE IN ORIGINATION ON THIS CASE ON BET OND AT. https://sites.google.com/site/rockwaiphathing/development-cases
PLEASE RETURN THE BELOW FORM
Case No. Z2020-058: Specific Use Permit for Accessory Structure
Please place a check mark on the appropriate line below:
☐ I am in favor of the request for the reasons listed below.
☐ I am opposed to the request for the reasons listed below.
Name:
Address:

Tex. Loc. Gov. Code, Sec. 211.006 (d) If a proposed change to a regulation or boundary is protested in accordance with this subsection, the proposed change must receive, in order to take effect, the affirmative vote of at least three-fourths of all members of the governing body. The protest must be written and signed by the owners of at least 20 percent of either: (1) the area of the lots or land covered by the proposed change; or (2) the area of the lots or land immediately adjoining the area covered by the proposed change and extending 200 feet from that area.

Case No. Z2020-058: Specific Use Permit for Accessory Structure

Please place a check mark on the appropriate line below:

I am in favor of the request for the reasons listed below.

☐ I am opposed to the request for the reasons listed below.

Richard Harris 210 Glenn Ave.

Address:

Tex. Loc. Gov. Code, Sec. 211.006 (d) If a proposed change to a regulation or boundary is protested in accordance with this subsection, the proposed change must receive, in order to take effect, the affirmative vote of at least three-fourths of all members of the governing body. The protest must be written and signed by the owners of at least 20 percent of either: (1) the area of the lots or land covered by the proposed change; or (2) the area of the lots or land immediately adjoining the area covered by the proposed change and extending 200 feet from that area.

Property Owner and/or Resident of the City of Rockwall:

You are hereby notified that the City of Rockwall Planning and Zoning Commission and City Council will consider the following application:

## Case No. Z2020-058: Specific Use Permit for Accessory Structure

Hold a public hearing to discuss and consider a request by David LeCour for the approval of a <u>Specific Use Permit (SUP)</u> for an accessory structure on a 0.50-acre parcel of land identified as Block 107 of the B. F. Boydston Addition, City of Rockwall, Rockwall County, Texas, zoned Single-Family 7 (SF-7) District, addressed as 507 S. Clark Street, and take any action necessary.

For the purpose of considering the effects of such a request, the Planning and Zoning Commission will hold a public hearing on <u>Tuesday, January 12, 2021 at 6:00 PM</u>, and the City Council will hold a public hearing on <u>Tuesday, January 19, 2021 at 6:00 PM</u>. These hearings will be held in the City Council Chambers at City Hall, 385 S. Goliad Street.

As an interested property owner, you are invited to attend these meetings. If you prefer to express your thoughts in writing please return the form to:

Henry Lee

Rockwall Planning and Zoning Dept. 385 S. Goliad Street Rockwall, TX 75087

You may also email your comments to the Planning Department at planning@rockwall.com. If you choose to email the Planning Department please include your name and address for identification purposes.

Your comments must be received by <u>Tuesday, January 19, 2021 at 4:00 PM</u> to ensure they are included in the information provided to the City Council.

Sincerely,

Ryan Miller, AICP

Director of Planning & Zoning

MORE INFORMATION ON THIS CASE CAN BE FOUND AT: https://sites.google.com/site/rockwallplanning/development/development-cases

Case No. Z2020-058: Specific Use Permit for Accessory Structure

Please place a check mark on the appropriate line below:

PLEASE RETURN THE BELOW FORM - - -

am in favor of the request for the reasons listed below.

☐ I am opposed to the request for the reasons listed below.

Name

Address:

Wes + Amy Davis 606 Storrs St Rockwall

TX 75087

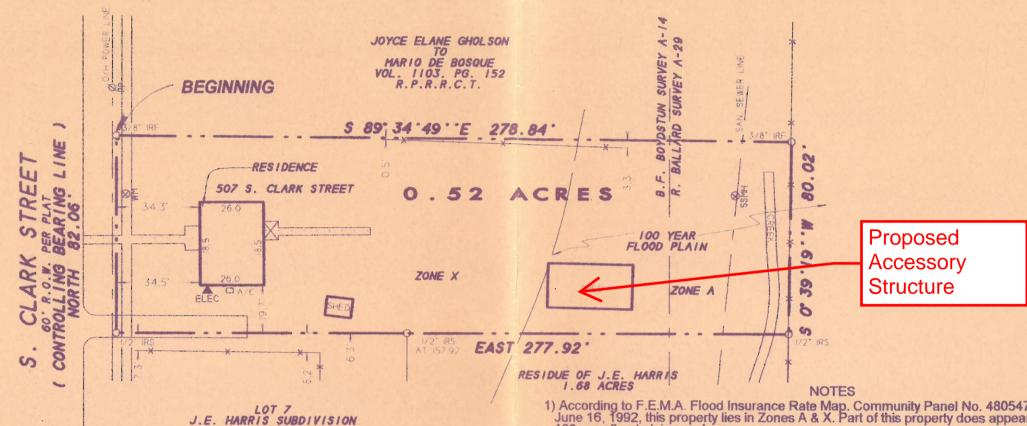
USE THIS QR CODE TO GO DIRECTLY

TO THE WEBSITE

Tex. Loc. Gov. Code, Sec. 211.006 (d) If a proposed change to a regulation or boundary is protested in accordance with this subsection, the proposed change must receive, in order to take effect, the affirmative vote of at least three-fourths of all members of the governing body. The protest must be written and signed by the owners of at least 20 percent of either: (1) the area of the lots or land covered by the proposed change; or (2) the area of the lots or land immediately adjoining the area covered by the proposed change and extending 200 feet from that area.

Name: Sherri Johnston Address: 610 Storrs Street

Tex. Loc. Gov. Code, Sec. 211.006 (d) If a proposed change to a regulation or boundary is protested in accordance with this subsection, the proposed change must receive, in order to take effect, the affirmative vote of at least three-fourths of all members of the governing body. The protest must be written and signed by the owners of at least 20 percent of either: (1) the area of the lots or land covered by the proposed change; or (2) the area of the lots or land immediately adjoining the area covered by the proposed change and extending 200 feet from that area.



#### DESCRIPTION

All that certain lot, tract or parcel of land situated in the B.F. BOYDSTUN SURVEY, ABSTRACT NO. 14 and the R. BALLARD SURVEY, ABSTRACT NO. 29, City of Rockwall, Rockwall County, Texas, and being a part of that tract of land as described in a Warranty deed from Frank M. Jordan and wife, Lela Jordan to J.E. Harris, dated October 20, 1950 and being recorded in Volume 46, Page 557 of the Deed Records of Rockwall County, Texas, and being more particularly described as follows:

CAB. A. PG. 7

BEGINNING at a 3/8" iron rod found for corner in the East boundary line of S. Clark Street, said point being at the Southwest corner of a tract of land as described in a Warranty deed from Joyce Elaine Gholson to Mario De Bosque, as recorded in Volume 1103, Page 152 of the Real Property Records of Rockwall County, Texas;

THENCE S. 89 deg. 34 min. 49 sec. E. along the common line between said De Bosque and Harris tracts, a distance of 278.84 feet to a 3/8" iron rod found for corner at the Southeast corner of said De Bosque tract;

THENCE S. 00 deg. 39 min. 19 sec. W. a distance of 80.02 feet to a 1/2" iron rod with yellow plastic cap etamped "R.S.C.I. RPLS 5034" set for corner;

THENCE WE ST, at 157.92 feet pass a 1/2" iron rod with yellow plastic cap stamped "R.S.C.I. RPLS 50.4" set for corner at the Northeast corner of Lot 7, J.E. HARRIS SUBDIVISION, an Addition to the City of Rockwall, Texas, according to the Plat thereof recorded in Cabinet A, Slide 7 of the Plat Records of Rockwall County, Texas, and continuing for a total distance of 277.92 reet to a 1/2" iron rod with yellow plastic cap stamped "R.S.C.I. RPLS 50.34 set to corner in the East right-of-way line of S. Clark Street;

THENCE NORTH (Controlling bearing line) along the East along said right-of-way line, a distance of 82.06 feet to the POINT OF BEGINNING and containing 0.52 acres of land.

1) According to F.E.M.A. Flood Insurance Rate Map. Community Panel No. 480547 0005 C dated June 16, 1992, this property lies in Zones A & X. Part of this property does appear to lie within a 100-year flood plain, as shown.

2) BEARING SOURCE: RECORDED PLAT.

3) ALL 1/2" IRS ARE CAPPED WITH YELLOW PLASTIC CAPS "R.S.C.I. RPLS 5034."

#### SURVEYOR'S CERTIFICATE

I, Harold D. Fetty, III, Registered Professional Land Surveyor No. 5034, do hereby certify that the above plat of the property surveyed for DAVID LECOUR at 507 S. Clark Street, Rockwall, Texas, is the result of a careful collection of the best evidence available to me and my opinion is based on the facts as found at the time of survey. This survey meets the requirements of the Minimum Standards of Practice as approved and published by the Texas Board of Professional Land Surveying, effective September 1, 1992 and subsequent revisions, and the same was surveyed under my supervision on the ground this the 9th day of September, 1999.

larold D. Fetty III, R.P.L.S. No. 503



SURVEY DATE SEPTEMBER 9. 1999 SCALE 1" - 40' FILE # 990948 CLIENT LECOUR GF # NONE

SURVEYING COMPANY, NC. 306 E. WASHINGTON, SUITE C ROCKWALL, TEXAS 75067 PHONE (972) 772-5434 FAX (972) 772-5443

DEAD SIR OF MADAM

CN APPIL 6 2018 A SPORM CAME THOUGH ROCKWALL DAMAGING THE NOTTH SIDE OF MY HOUSE AND DESTROYING THE ROOF AND BAIN

THE ROOF WAS REPLACED IN MAY 2018. BUT THE INSURANCE CONLY PAID FUT THE BARN AND SIDING MATERIAZ. NO LABOR.

I GOOGLED SIDING AND SAW I COULD DO IT. I FINISHED THE SIDING IN JUNE 2019

I STATGED TEATING DOWN THE BATN IN SOFT, 2019 AND FINISHED PUTTING THE POLES IN THE GROUND.

ON DEC. 4 I WENT TO CITY HALL WITH SOME QUESTIONS ABOUT STOTAGE SHEDS. DUCING THAT MEETING I FOUND I WAS NOT IN COMPLIANCE WITH A CODE BY NOT HAVING THE BAIN BUILT WITHIN 12 MONTHS OF THE DAMAGING EVENT.

IF I HAD KNOWN THAT EVAYTHING WOULD HAVE BEEN DONE, IF ACCOURD TO FINISH IT WOULD BE COMPLETE IN 5 MONTHS

RESPECT FULLY DAVID LECOUR







#### **CITY OF ROCKWALL**

#### **ORDINANCE NO. 21-XX**

#### SPECIFIC USE PERMIT NO. S-XXX

AN ORDINANCE OF THE CITY COUNCIL OF THE CITY OF ROCKWALL, TEXAS, **AMENDING** THE UNIFIED DEVELOPMENT CODE (UDC) [ORDINANCE NO. 20-02] OF THE CITY OF ROCKWALL, ROCKWALL COUNTY, TEXAS, AS PREVIOUSLY AMENDED, SO AS TO GRANT A SPECIFIC USE PERMIT (SUP) TO ALLOW AN ACCESSORY BUILDING THAT EXCEEDS THE MAXIMUM ALLOWABLE SIZE ON A 0.50-ACRE PARCEL OF LAND, IDENTIFIED AS BLOCK 107, B. F. BOYDSTON ADDITION, CITY OF ROCKWALL, ROCKWALL COUNTY, TEXAS; AND MORE SPECIFICALLY DEPICTED AND DESCRIBED IN EXHIBIT 'A' OF THIS ORDINANCE: PROVIDING FOR SPECIAL CONDITIONS; PROVIDING FOR A PENALTY OF FINE NOT TO EXCEED THE SUM OF TWO THOUSAND DOLLARS (\$2,000.00) FOR EACH OFFENSE; PROVIDING FOR A SEVERABILITY CLAUSE; PROVIDING FOR A REPEALER CLAUSE: PROVIDING FOR AN EFFECTIVE DATE.

**WHEREAS**, the City has received a request from David LeCour for the approval of a Specific Use Permit (SUP) to allow an *Accessory Building* that exceeds the maximum allowable size on a 0.50-acre parcel of land described as Block 107 of the B. F. Boydston Addition, City of Rockwall, Rockwall County, Texas, zoned Single-Family 7 (SF-7) District, addressed as 507 S. Clark Street, and being more specifically depicted and described in *Exhibit 'A'* of this ordinance, which herein after shall be referred to as the *Subject Property* and incorporated by reference herein; and

WHEREAS, the Planning and Zoning Commission of the City of Rockwall and the governing body of the City of Rockwall, in compliance with the laws of the State of Texas and the ordinances of the City of Rockwall, have given the requisite notices by publication and otherwise, and have held public hearings and afforded a full and fair hearing to all property owners generally, and to all persons interested in and situated in the affected area and in the vicinity thereof, the governing body in the exercise of its legislative discretion has concluded that the Unified Development Code (UDC) [Ordinance No. 20-02] of the City of Rockwall should be amended as follows:

NOW, THEREFORE, BE IT ORDAINED by the City Council of the City of Rockwall, Texas;

**SECTION 1.** That the Unified Development Code (UDC) [Ordinance No. 20-02] of the City of Rockwall, as heretofore amended, be and the same is hereby amended so as to grant a Specific Use Permit (SUP) allowing an Accessory Building as stipulated by Subsection 07.04, Accessory Structure Development Standards, of Article 05, District Development Standards, of the Unified Development Code (UDC) [Ordinance No. 20-02] on the Subject Property; and,

**SECTION 2.** That the Specific Use Permit (SUP) shall be subject to the requirements set forth in Subsection 07.04, *Accessory Structure Development Standards*, of Article 05, *District Development Standards*, of the Unified Development Code (UDC) [Ordinance No. 20-02] -- as heretofore amended and as may be amended in the future --, and with the following conditions:

#### 2.1. OPERATIONAL CONDITIONS

The following conditions pertain to the operation of an *Accessory Building* on the *Subject Property* and conformance to these conditions are required for continued operations:

- (1) The Accessory Building shall generally conform to the concept plan depicted in Exhibit 'B' of this ordinance.
- (2) The Accessory Building shall not exceed a maximum size of 700 SF.
- (3) The subject property shall not have more than one (1) accessory building.

#### 2.2. COMPLIANCE

Approval of this ordinance in accordance with Subsection 02.02, *Specific Use Permits (SUP)*, of Article 11, *Development Applications and Review Procedures*, of the Unified Development Code (UDC) will require compliance to the following:

- (1) Upon obtaining a *Building Permit*, should the homeowner fail to meet the minimum operational requirements set forth herein and outline in the Unified Development Code (UDC), the City Council may (*after proper notice*) initiate proceedings to revoke the Specific Use Permit (SUP) in accordance with Section 2.02(F), *Revocation*, of Article 11, *Development Applications and Review Procedures*, of the Unified Development Code (UDC).
- **SECTION 3.** That the official zoning map of the City be corrected to reflect the changes in zoning described herein.
- **SECTION 4.** That all ordinances of the City of Rockwall in conflict with the provisions of this ordinance be, and the same are hereby repealed to the extent of that conflict.
- **SECTION 5.** Any person, firm, or corporation violating any of the provisions of this ordinance shall be deemed guilty of a misdemeanor and upon conviction shall be punished by a penalty of fine not to exceed the sum of *TWO THOUSAND DOLLARS* (\$2,000.00) for each offence and each and every day such offense shall continue shall be deemed to constitute a separate offense.
- **SECTION 6.** If any section or provision of this ordinance or the application of that section or provision to any person, firm, corporation, situation or circumstance is for any reason judged invalid, the adjudication shall not affect any other section or provision of this ordinance or the application of any other section or provision to any other person, firm, corporation, situation or circumstance, and the City Council declares that it would have adopted the valid portions and applications of the ordinance without the invalid parts and to this end the provisions of this ordinance shall remain in full force and effect.
- **SECTION 7.** That this ordinance shall take effect immediately from and after its passage.

PASSED AND APPROVED BY THE CITY COUNCIL OF THE CITY OF ROCKWALL, TEXAS, THIS THE 1<sup>TH</sup> DAY OF FEBRUARY, 2021.

Jim Pruitt, Mayor	7	

ATTEST:

Kristy Cole, City Secretary

APPROVED AS TO FORM:

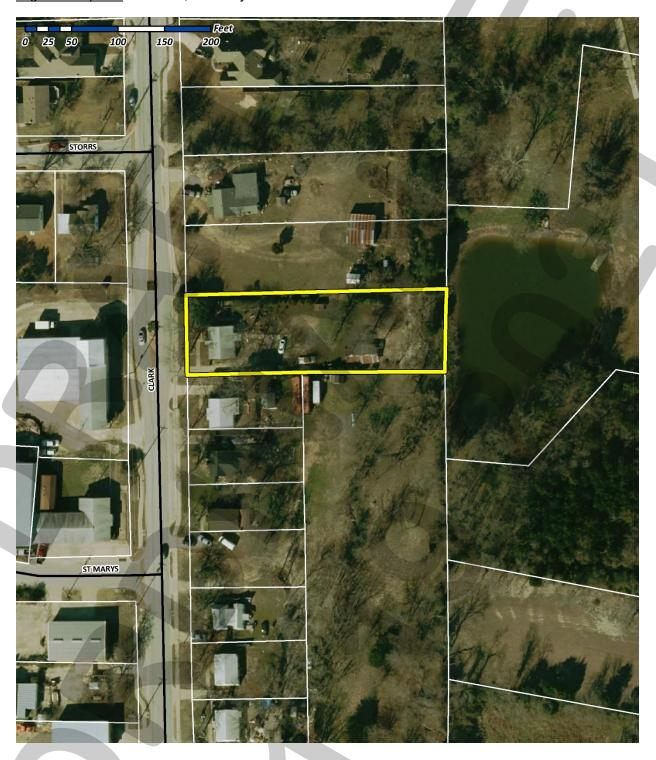
Frank J. Garza, City Attorney

1<sup>st</sup> Reading: January 19, 2021

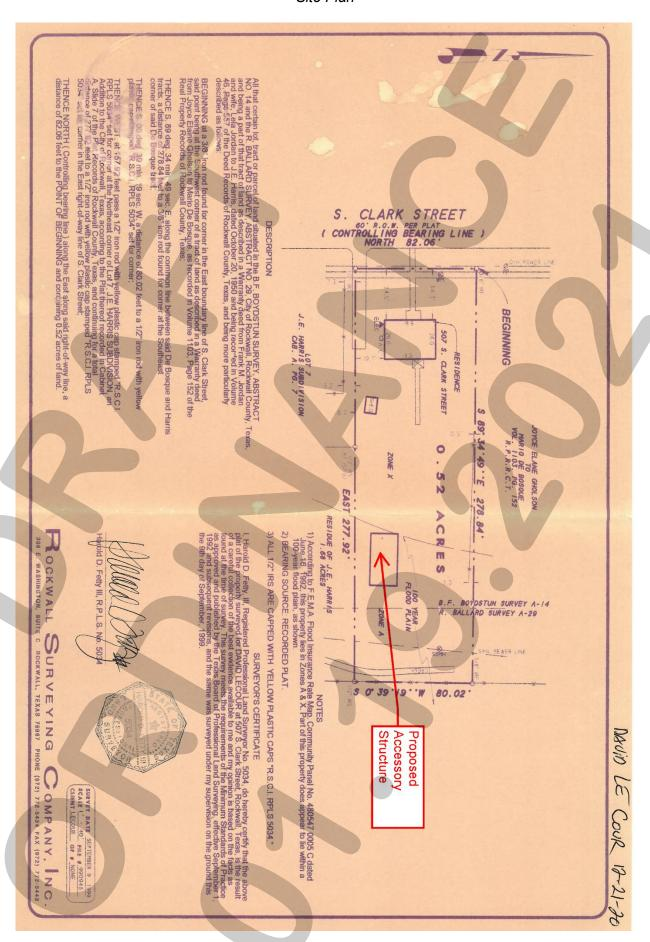
2<sup>nd</sup> Reading: February 1, 2021

Exhibit 'A' Zoning Exhibit

<u>Address:</u> 507 S. Clark Street <u>Legal Description:</u> Block 107, B. F. Boydston Addition



# Exhibit 'B': Site Plan





#### **MEMORANDUM**

TO: Rick Crowley, City Manager

CC: Honorable Mayor and City Council

FROM: Ryan Miller, Director of Planning and Zoning

**DATE:** January 19, 2021

Z2020-060; ZONING CHANGE FROM AGRICULTURAL (AG) DISTRICT

SUBJECT: AND SINGLE-FAMILY ESTATE 2.0 (SFE- 2.0) DISTRICT TO SINGLE-

FAMILY ESTATE 1.5 (SFE-1.5) DISTRICT

**Attachments** 

Case Memo

**Development Application** 

**Location Map** 

**HOA Notification Map** 

Property Owner Notification Map

**Property Owner Notification List** 

Public Notice

Zonina Exhibit

**Draft Ordinance** 

#### Summary/Background Information

Hold a public hearing to discuss and consider a request by Matthew Deyermond of TC Planning and Design Group on behalf of the owners Donald Wallace for the approval of a n **ordinance** for a *Zoning Change* from an Agricultural (AG) District and a Single-Family Estate 2.0 (SFE-2.0) District to a Single-Family Estate 1.5 (SFE-1.5) District on a 8.17-acre portion of a larger 123.00-acre tract of land identified as Tract 44-01 and all of Tracts 45-02 & 45-07 of the W. W. Ford Survey, Abstract No. 80, City of Rockwall, Rockwall County, Texas, zoned Agricultural (AG) District and Single-Family Estate 2.0 (SFE-2.0) District, generally located on the north side of H. Wallace Lane north of the intersection of H. Wallace Lane and Horizon Road [*FM-3097*], and take any action necessary (1st Reading).

#### **Action Needed**

The City Council is being asked to hold a public hearing and [1] approve, [2] approve with condition, or [3] deny the Zoning Change.



PLANNING AND ZONING DEPARTMENT
385 S. GOLIAD STREET • ROCKWALL, TX 75087

PHONE: (972) 771-7745 • EMAIL: PLANNING@ROCKWALL.COM

TO: Mayor and City Council DATE: January 19, 2021

APPLICANT: Matthew Devermond; TC Planning and Design Group

CASE NUMBER: Z2020-060; Zoning Change from Agricultural (AG) District and Single-Family Estate 2.0 (SFE-

2.0) District to Single-Family Estate 1.5 (SFE-1.5) District

#### **SUMMARY**

Hold a public hearing to discuss and consider a request by Matthew Deyermond of TC Planning and Design Group on behalf of the owners Donald Wallace for the approval of a *Zoning Change* from an Agricultural (AG) District and a Single-Family Estate 2.0 (SFE-2.0) District to a Single-Family Estate 1.5 (SFE-1.5) District on a 8.17-acre portion of a larger 123.00-acre tract of land identified as Tract 44-01 and all of Tracts 45-02 & 45-07 of the W. W. Ford Survey, Abstract No. 80, City of Rockwall, Rockwall County, Texas, zoned Agricultural (AG) District and Single-Family Estate 2.0 (SFE-2.0) District, generally located on the north side of H. Wallace Lane north of the intersection of H. Wallace Lane and Horizon Road [*FM-3097*], and take any action necessary.

#### **BACKGROUND**

The subject property is an 8.17-acre portion of a larger 123.00-acre tract of land that is situated within the W.W. Ford Survey, Abstract No. 80. This property is generally located at the northwest quadrant of the intersection of H. Wallace Lane and Horizon Road [FM-3097], and is commonly referred to as the Wallace Tract. The City Council approved Ordinance No. 08-13, annexing the subject property on February 18, 2008. At the time of annexation, the subject property was zoned Agricultural (AG) District. On August 3, 2020, the City Council approved a zoning change [Case No. Z2020-029] for a two (2) acre tract of land from an Agricultural (AG) District to a Single-Family Estate 2.0 (SFE-2.0) District. This tract of land has been incorporated into the 8.17-acre subject property that the applicant is requesting to rezone to a Single-Family Estate 1.5 (SFE-1.5) District.

#### **PURPOSE**

On December 18, 2020, the applicant -- Matthew Deyermond of TC Planning and Design -- submitted an application requesting to change the zoning of the subject property from an Agricultural (AG) District and a Single-Family Estate 2.0 (SFE-2.0) District to a Single-Family Estate 1.5 (SFE-1.5) District. The applicant has stated the purpose of the rezoning request is to establish three (3) single-family residential parcels of land.

#### **ADJACENT LAND USES AND ACCESS**

The subject property is generally located at the northwest quadrant of the intersection of H. Wallace Lane and Horizon Road [FM-3097]. The land uses adjacent to the subject property are as follows:

North:

Directly north of the subject property is County Line Road, which is identified as a *Minor Collector* on the City's Master Thoroughfare Plan contained in the Comprehensive Plan. Beyond this thoroughfare is the eastside of the Lake Rockwall Estates subdivision, which is zoned Planned Development District 75 (PD-75) [*Ordinance No. 16-01*] for Single-Family 7 (SF-7) District land uses. Adjacent to this property, on the eastside of Lake Rockwall Estates, is an 84.0-acre vacant tract of land being a portion of a larger 144.0-acre tract of land identified as Tract 3 of the J. R. Johnson Survey, Abstract No. 128. This property is zoned Agricultural (AG) District.

South:

Directly south of the subject property is Horizon Road [FM-3097], which is designated as a M4D (i.e. major collector, four [4] lane, divided roadway) on the City's Master Thoroughfare Plan. Beyond this is the City's corporate boundaries

followed by the City of Heath. On the eastside, south of the subject property is H. Wallace Lane, which is identified as a *Minor Collector* on the City's Master Thoroughfare Plan. Beyond this are several residential land uses zoned Agricultural (AG) and Single-Family Estate 1.5 & 2.0 (SFE-1.5 & SFE-2.0) Districts. In addition, there are several office buildings zoned Planned Development District 57 (PD-57) for Commercial (C) District land uses. These uses are a part of the Alliance Addition.

<u>East</u>: Directly east of the subject property is H. Wallace Lane, which is identified as a *Minor Collector* on the City's Master Thoroughfare Plan. Beyond this are the Oaks of Buffalo Way and Willowcrest Estates Subdivisions, which consist of 91 single-family residential lots. These subdivisions are zoned Single-Family Estate 1.5 (SFE-1.5) District and Planned Development District 51 (PD-51) for single-family estate land uses.

<u>West</u>: Directly west of the subject property are several non-residential properties zoned Commercial (C) District. Beyond this is Ranch Trail Road, which is identified as a *Minor Collector* on the City's Master Thoroughfare Plan.

#### **CHARACTERISTICS OF THE REQUEST**

The applicant is requesting to rezone the 8.17-acre portion of subject property from an Agricultural (AG) District and a Single-Family Estate 2.0 (SFE-2.0) District to a Single-Family Estate 1.5 (SFE-1.5) District for the purpose of constructing single-family residential homes on three (3) individual lots. It should be noted that the applicant will be required to final plat the 8.17-acre tract into three (3) buildable lots in order to construct the homes.

#### **INFRASTRUCTURE**

Based on the applicant's submittal the following infrastructure is required:

#### Water Improvements

The Water Distribution Master Plan indicates that a 12-inch waterline will be constructed in the front of these properties in the future. The applicant will be required to dedicate a 20-foot utility easement at the front property line at the time of platting in order to accommodate the installation of the water line.

#### Sewer Improvements

Since City sanity sewer lines are greater than 100-feet from the subject property and the proposed lot will be greater than 1½-acre in size, the applicant will need to provide an On-Site Sewage Facility (OSSF) meeting the City of Rockwall and Rockwall County's standards.

#### Roadways

The Master Thoroughfare Plan contained in the Comprehensive Plan indicates <u>H. Wallace Lane</u> is identified as a *Minor Collector*, which requires a minimum of a 60-foot right-of-way with a 41-foot, *back-to-back* roadway. The applicant is responsible dedicating any additional right-of-way (*i.e.* as measured 30-feet from the centerline of the roadway) necessary for this roadway at the time final plat.

#### CONFORMANCE WITH THE CITY'S CODES

According to Subsection 03.02, *Single-Family Estate 1.5 (SFE-1.5) District*, of Article 05, *District Development Standards*, of the Unified Development Code (UDC), "(t)he Single-Family Estate 1.5 (SFE-1.5) District is the proper zoning classification for rural, estate lots that are a minimum of 1½-acres in size ...(t)hese lots are typically in the City's hinterland, away from higher density residential developments and non-residential developments; however, they may be used in areas closer to the periphery of the City's developed areas, where they will serve as a logical transition to an estate or rural area." In this case, this portion of the *Wallace Tract (i.e. 259.924-acres)* was annexed into the City in 2008 and is primarily an agriculturally used property. Staff should note that the majority of the properties adjacent to H. Wallace Lane are zoned Agricultural (AG) District, with the exception of two (2) properties that were rezoned in the past creating four (4) single-family estate lots (*i.e. SFE-2.0 & SFE-1.5*). If the applicant's zoning request is approved, the subject property will be required to conform to all of the requirements stipulated for properties in a Single-Family Estate 1.5 (SFE-1.5) District, which are summarized as follows:

<u>TABLE 1</u>: SINGLE-FAMILY ESTATE 1.5 (SFE-1.5) DISTRICT DEVELOPMENT STANDARDS

Number of Dwelling Units/Lot	1.0
Number of Dwelling Units/Acre	1.0
Minimum Dwelling Unit	2,000 SF
Minimum Lot Area	65,340 SF
Minimum Lot Width	150-Feet
Minimum Lot Depth	250-Feet
Minimum Front Yard Setback	50-Feet
Minimum Rear Yard Setback	10-Feet
Minimum Side Yard Setback	25-Feet
Between Buildings	10-Feet
Building Height	36-Feet
Maximum Lot Coverage	35%
Required Parking Spaces	2

#### CONFORMANCE WITH OURHOMETOWN VISION 2040 COMPREHENSIVE PLAN

The OURHometown Vision 2040 Comprehensive Plan indicates that the subject property is located in the *Southwest Residential District* and is designated for *Low Density Residential* land uses. The applicant's request, to change the zoning of the subject property from an Agricultural (AG) District and Single-Family Estate 2.0 (SFE-2.0) District to a Single-Family Estate 1.5 (SFE-1.5) District, is in conformance with the *Low Density Residential* designation. In addition, the OURHometown Vision 2040 Comprehensive Plan seeks to "...(p)reserve the City's current residential to non-residential land use ratio (*i.e. 80% Residential; 20% Commercial*) in order to maintain a balance mix of land uses for fiscal sustainability ..." [*Section 02.01; CH. 1; Page 1-1*]. The *Land Use Plan* contained in the Comprehensive Plan was created to guide the City toward the desired 80% residential to 20% non-residential land use balance. Currently, the land use balance is at 75.90% residential land uses to 24.10% non-residential land uses. Since this request is in conformance with the *Land Use Plan*, the land use ratio will remain unchanged if approved.

#### **NOTIFICATIONS**

On December 22, 2020, staff notified nine (9) property owners and occupants within 500-feet of the subject property. There are no Homeowners Association's (HOA's)/Neighborhood Associations within 1,500-feet of the subject property participating in the HOA/Neighborhood Notification Program. At the time this report was written, staff had not received any notices regarding the applicant's request.

#### **CONDITIONS OF APPROVAL**

If the City Council chooses to approve the applicant's request for to rezone the subject property from an *Agricultural (AG) District* and a *Single-Family Estate 2.0 (SFE 2.0) District* to a *Single-Family Estate 1.5 (SFE-1.5) District*, then staff would propose the following conditions of approval:

(1) Any construction resulting from the approval of this zoning change shall conform to the requirements set forth by the Unified Development Code (UDC), the International Building Code (IBC), the Rockwall Municipal Code of Ordinances, city adopted engineering and fire codes and with all other applicable regulatory requirements administered and/or enforced by the state and federal government.

#### PLANNING AND ZONING COMMISSION

On January 12, 2021, the Planning and Zoning Commission approved a motion to recommend approval of the zoning change from an *Agricultural (AG) District* and a *Single-Family Estate 2.0 (SFE 2.0) District* to a *Single-Family Estate 1.5 (SFE-1.5) District* by a vote of 7-0.



### **DEVELOPMENT APPLICATION**

City of Rockwall Planning and Zoning Department 385 S. Goliad Street Rockwall, Texas 75087

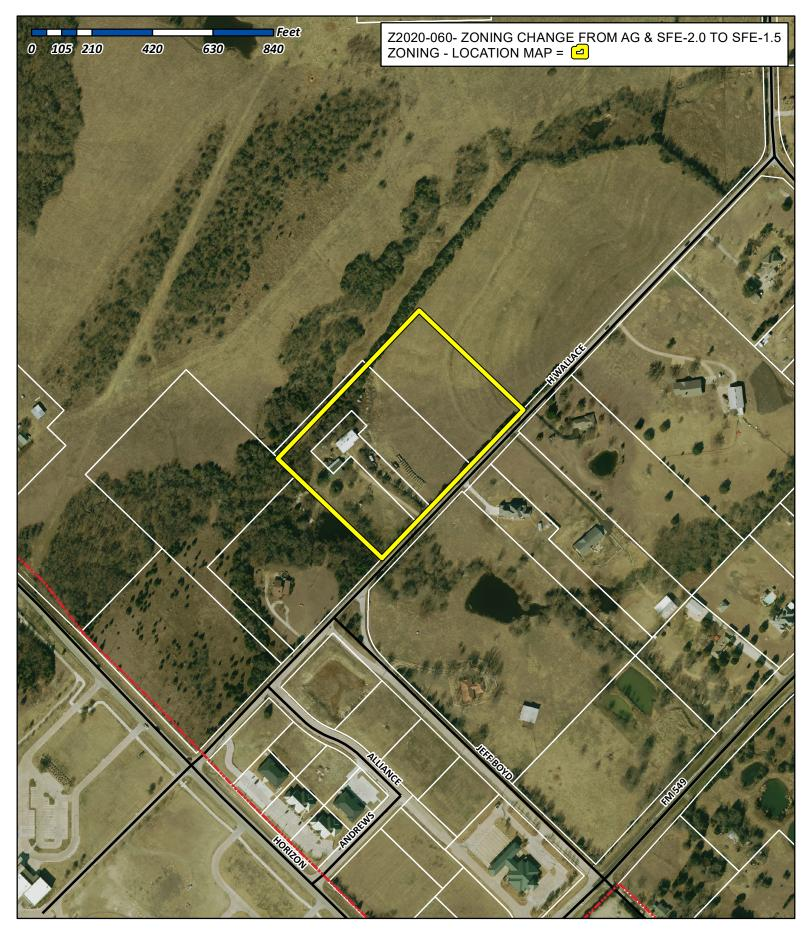
STAFF USE ONLY	
PLANNING & ZONING CASE NO.	
NOTE: THE APPLICATION IS NOT C	ONSIDERED ACCEPTED BY THE
CITY UNTIL THE PLANNING DIRECT	OR AND CITY ENGINEER HAVE
CICNED DELOW!	

**DIRECTOR OF PLANNING:** 

CITY ENGINEER:

Please check	the appropriate	box below to	indicate the typ	e of development	request [SFI FCT	ONLY ONE BOX1:

[ ] Preliminary Pl. [ ] Final Plat (\$300.0] [ ] Replat (\$300.0] [ ] Amending or Plat Reinstate  Site Plan Applicat [ ] Site Plan (\$250.0)	100.00 + \$15.00 Acre) <sup>1</sup> at (\$200.00 + \$15.00 Acre) <sup>1</sup> 0.00 + \$20.00 Acre) <sup>1</sup> 10 + \$20.00 Acre) <sup>1</sup> Winor Plat (\$150.00) ment Request (\$100.00)	Zoning Application Fees:  [				
PROPERTY INFO	RMATION [PLEASE PRINT]					
Address	330 wonace Lane					
Subdivision	AB COBO WW FOR		Lot	45-67	Block	Acres
<b>General Location</b>	H wastow home in colling	Romo				
ZONING, SITE P	LAN AND PLATTING INFORMATION [PLEAS	SE PRINTI				
Current Zoning	A	Current Use	Resid	ential + 1	A	
Proposed Zoning	SPE 1.5	Proposed Use	Rest	dential		
Acreage	8.17 Lots [Current]		Lot	ts [Proposed]	3	
process, and failu	<u>PLATS</u> : By checking this box you acknowledge that due to re to address any of staff's comments by the date provided of ANT/AGENT INFORMATION [PLEASE PRINT/C	n the Development Ca	lendar will result i	n the denial of yo	ur case.	
[ ] Owner	Donald wouldce	[	TC Plan	vinge Des	ign Grow	P
Contact Person	matthew Degermand	Contact Person		Deyer		
Address	330 H wallace Lane	Address	550 Ezc	wal we	2	
City, State & Zip	Rockwall TX 75082	City, State & Zip	Dallas	Texas .	78217	
Phone	214-415-1882	Phone	214 430	4 6528		
E-Mail	donald judilace a grain com	E-Mail	toperm	itting @ go	mail con	
Before me, the undersig	CATION [REQUIRED]  ned authority, on this day personally appeared   and certified the following:	wasse		ndersigned, who		
over the cost of this app hat the City of Rockwal	n the awner for the purpose of this application; all informatic dication, has been paid to the City of Rockwall on this the <u>\</u> I (i.e. "City") is authorized and permitted to provide informa any copyrighted information submitted in conjunction with th	Stragged Technical Strain of The Contained Within	this application t	20 <u>20</u> . By sig to the public. The sociated or in res	ning this appli e City is also a ponse to a rea	cation, I agree uthorized and uest for public
âiven under my hand an	d seal of office on this the 18th day of Decemb	er, 20 <u>30</u> .	WHILE.	Not Co	ary Public, S mm. Expires	TINE ALVAREZ state of Texas s 02-14-2020
	Owner's Signature	flow		OF THE T	Notary ID 1	1469519
Notary Public in a	and for the State of Texas	V	My Co	mmission Expires		





## City of Rockwall

Planning & Zoning Department 385 S. Goliad Street Rockwall, Texas 75032 (P): (972) 771-7745 (W): www.rockwall.com The City of Rockwall GIS maps are continually under development and therefore subject to change without notice. While we endeavor to provide timely and accurate information, we make no guarantees. The City of Rockwall makes no warranty, express or implied, including warranties of merchantability and fitness for a particular purpose. Use of the information is the sole responsibility of the user.

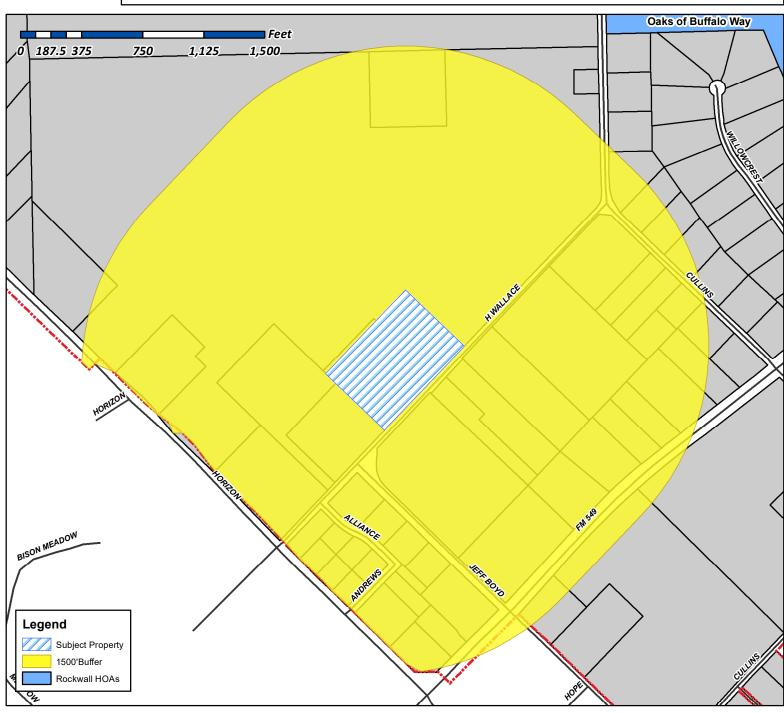




## City of Rockwall

Planning & Zoning Department 385 S. Goliad Street Rockwall, Texas 75087 (P): (972) 771-7745 (W): www.rockwall.com The City of Rockwall GIS maps are continually under development and therefore subject to change without notice. While we endeavor to provide timely and accurate information, we make no guarantees. The City of Rockwall makes no warranty, express or implied, including warranties of merchantability and fitness for a particular purpose. Use of the information is the sole responsibility of the user.





Case Number: Z2020-060

Case Name: Zoning Change from AG to SFE-1.5

Case Type: Zoning

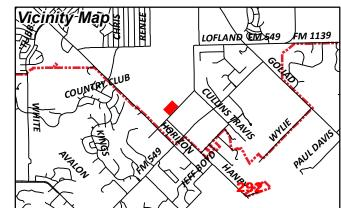
Zoning: Agricultural (AG) District and Single-

Family Estate 2.0 (SFE-2.0) District

Case Address: 330 H. Wallace Lane

Date Created: 12/19/2020

For Questions on this Case Call (972) 771-7745





### City of Rockwall

Planning & Zoning Department 385 S. Goliad Street Rockwall, Texas 75087 (P): (972) 771-7745 (W): www.rockwall.com The City of Rockwall GIS maps are continually under development and therefore subject to change without notice. While we endeavor to provide timely and accurate information, we make no guarantees. The City of Rockwall makes no warranty, express or implied, including warranties of merchantability and fitness for a particular purpose. Use of the information is the sole responsibility of the user.





Case Number: Z2020-060

Case Name: AG & SFE-2.0 to SFE-1.5

Case Type: Zoning

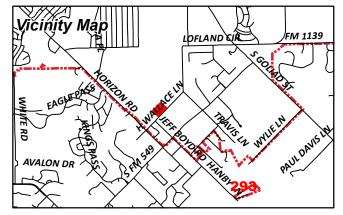
Zoning: Agricultural (AG) District and Single-

Family Estate 2.0 (SFE-2.0) District

Case Address: 330 H. Wallace Lane

Date Created: 12/19/2020

For Questions on this Case Call (972) 771-7745



HUNT JACKSON W JR 191 JEFF BOYD RD ROCKWALL, TX 75032 MORTON MARGARET ANNE WALLACE 224 H WALLACE LN ROCKWALL, TX 75032 WALLACE DONALD J & CATHERINE 330 H WALLACE LN ROCKWALL, TX 75032

KRECEK RICHARD L AND JANETTE C 405 H WALLACELN ROCKWALL, TX 75032 PALOMBA LISA 421 H WALLACE LN ROCKWALL, TX 75032 WILCK PAUL J JR 463 H WALLACE LN ROCKWALL, TX 75032

MCCOSH GORDON ETUX 529 H WALLACE LN ROCKWALL, TX 75032 WALLACE LAND PARTNERS L P 6271 HORIZON RD ROCKWALL, TX 75032 ROCKWALL RENTAL PROPERTIES LP PO BOX 818 TERRELL, TX 75160 Property Owner and/or Resident of the City of Rockwall:

You are hereby notified that the City of Rockwall Planning and Zoning Commission and City Council will consider the following application:

Case No. Z2020-060: Zoning Change from AG to SFE-1.5

Hold a public hearing to discuss and consider a request by Matthew Deyermond of TC Planning and Design Group on behalf of the owners Donald Wallace for the approval of a Zoning Change from an Agricultural (AG) District and a Single-Family Estate 2.0 (SFE-2.0) District to a Single-Family Estate 1.5 (SFE-1.5) District on a 8.17-acre portion of a larger 123.00-acre tract of land identified as Tract 44-01 and all of Tracts 45-02 & 45-07 of the W. W. Ford Survey, Abstract No. 80, City of Rockwall, Rockwall County, Texas, zoned Agricultural (AG) District and Single-Family Estate 2.0 (SFE-2.0) District, generally located on the north side of H. Wallace Lane and Horizon Road [FM-3097], and take any action necessary.

For the purpose of considering the effects of such a request, the Planning and Zoning Commission will hold a public hearing on <u>Tuesday, January 19, 2021 at 6:00 PM</u>, and the City Council will hold a public hearing on <u>Tuesday, January 19, 2021 at 6:00 PM</u>. These hearings will be held in the City Council Chambers at City Hall, 385 S. Goliad Street.

As an interested property owner, you are invited to attend these meetings. If you prefer to express your thoughts in writing please return the form to:

#### **David Gonzales**

Rockwall Planning and Zoning Dept. 385 S. Goliad Street Rockwall, TX 75087

You may also email your comments to the Planning Department at planning@rockwall.com. If you choose to email the Planning Department please include your name and address for identification purposes.

Your comments must be received by <u>Tuesday, January 19, 2021 at 4:00 PM</u> to ensure they are included in the information provided to the City Council.

USE THIS QR CODE TO GO DIRECTLY

TO THE WEBSITE

Sincerely,

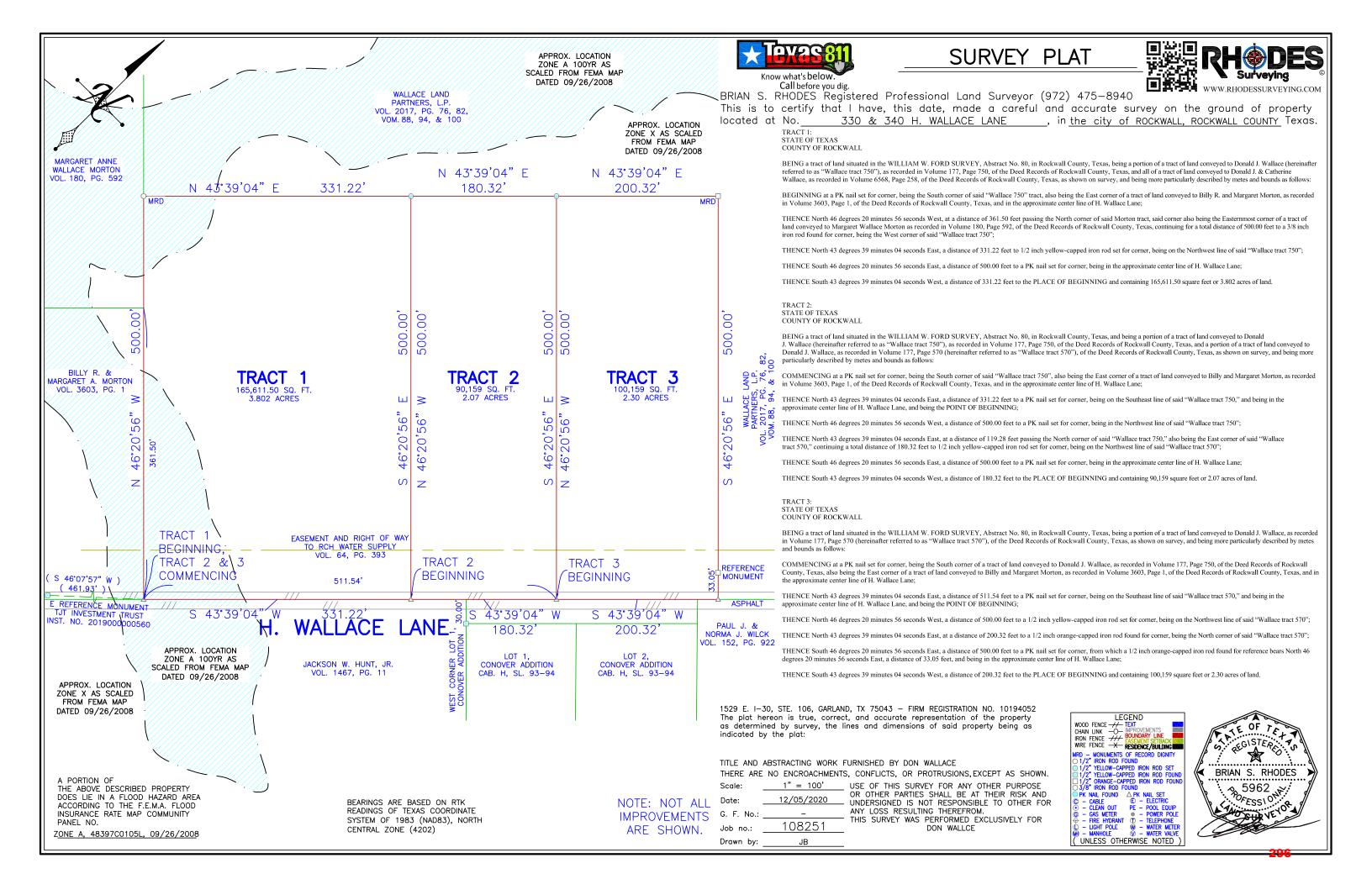
Ryan Miller, AICP Director of Planning & Zoning

MORE INFORMATION ON THIS CASE CAN BE FOUND AT: https://sites.google.com/site/rockwallplanning/development/development-cases

MORE INFORMATION ON THIS CASE CAN BE FOUND AT. https://sites.google.com/site/rockwaliplanning/development-cases
PLEASE RETURN THE BELOW FORM
Case No. Z2020-060: Zoning Change from AG to SFE-1.5
Please place a check mark on the appropriate line below:
☐ I am in favor of the request for the reasons listed below.
☐ I am opposed to the request for the reasons listed below.
Name:
Address:

Tex. Loc. Gov. Code, Sec. 211.006 (d) If a proposed change to a regulation or boundary is protested in accordance with this subsection, the proposed change must receive, in order to take effect, the affirmative vote of at least three-fourths of all members of the governing body. The protest must be written and signed by the owners of at least 20 percent of either: (1) the area of the lots or land covered by the proposed change; or (2) the area of the lots or land immediately adjoining the area covered by the proposed change and extending 200 feet from that area.

PLEASE SEE LOCATION MAP OF SUBJECT PROPERTY ON THE BACK OF THIS NOTICE



#### CITY OF ROCKWALL

#### **ORDINANCE NO. 21-XX**

AN ORDINANCE OF THE CITY COUNCIL OF THE CITY OF ROCKWALL, TEXAS. **AMENDING** THE UNIFIED DEVELOPMENT CODE [ORDINANCE NO. 20-02] OF THE CITY OF ROCKWALL, AS HERETOFORE AMENDED, SO AS TO APPROVE A CHANGE IN ZONING FROM AN AGRICULTURAL (AG) DISTRICT AND SINGLE-FAMILY ESTATE 2.0 (SFE-2.0) DISTRICT TO A SINGLE-FAMILY ESTATE 1.5 (SFE-1.5) DISTRICT FOR AN 8.17-ACRE TRACT OF LAND IDENTIFIED AS A PORTION OF TRACT 44-01 AND ALL OF TRACTS 45-02 & 45-07 OF THE W.W. FORD SURVEY, ABSTRACT NO. 80, CITY OF ROCKWALL, ROCKWALL COUNTY, TEXAS, AND BEING MORE SPECIFICALLY DEPICTED IN EXHIBIT 'A' OF THIS ORDINANCE; PROVIDING FOR SPECIAL CONDITIONS; PROVIDING FOR A PENALTY OF FINE NOT TO EXCEED THE SUM OF TWO THOUSAND DOLLARS (\$2,000.00) FOR EACH OFFENSE: PROVIDING FOR A SEVERABILITY CLAUSE: PROVIDING FOR A REPEALER CLAUSE; PROVIDING FOR AN EFFECTIVE DATE.

WHEREAS, the City has received a request from Matthew Deyemond of TC Planning and Design on behalf of the owner Donald Wallace for a change in zoning from an Agricultural (AG) District and a Single-Family Estates 2.0 (SFE-2.0) District to a Single-Family Estate 1.5 (SFE-1.5) District for an 8.17-acre tract of land identified as a portion of Tract 44-01 and all of Tracts 45-02 & 45-07 of the W.W. Ford Survey, Abstract No. 80, City of Rockwall, Rockwall County, Texas, zoned Agricultural (AG) District and Single-Family Estate 2.0 (SFE-2.0) District, and more fully depicted in *Exhibit 'A'* of this ordinance, which hereinafter shall be referred to as the *Subject Property* and incorporated by reference herein; and

WHEREAS, the Planning and Zoning Commission of the City of Rockwall and the governing body of the City of Rockwall in compliance with the laws of the State of Texas and the ordinances of the City of Rockwall have given the requisite notices by publication and otherwise, and have held public hearings and afforded a full and fair hearing to all property owners generally and to all persons interested in and situated in the affected area, and in the vicinity thereof, and the governing body in the exercise of its legislative discretion, has concluded that the Unified Development Code [Ordinance No. 20-02] should be amended as follows:

## NOW, THEREFORE, BE IT ORDAINED BY THE CITY COUNCIL OF THE CITY OF ROCKWALL, TEXAS:

**SECTION 1.** That the Unified Development Code [*Ordinance No. 20-02*] of the City of Rockwall, Texas, as heretofore amended, be and the same is hereby amended by amending the zoning map of the City of Rockwall so as to change the zoning of the *Subject Property* from an Agricultural (AG) District and a Single-Family Estate 2.0 (SF-2.0) District to a Single-Family Estate 1.5 (SFE-1.5) District.

**SECTION 2.** That the Subject Property shall be used only in the manner and for the purposes provided for a Single-Family Estate 1.5 (SFE-1.5) District as stipulated in Subsection 01.01, Use of Land and Buildings, of Article 04, Permissible Uses, and Subsection 03.02, Single-Family

Estate 1.5 (SFE-1.5) District, of Article 05, District Development Standards, of the Unified Development Code [Ordinance No. 20-02] of the City of Rockwall as heretofore amended, as amended herein by granting of this zoning change, and as maybe amended in the future.

**SECTION 3.** That the official zoning map of the City be corrected to reflect the changes in the zoning described herein.

**SECTION 4.** Any person, firm, or corporation violating any of the provisions of this ordinance shall be deemed guilty of a misdemeanor and upon conviction shall be punished by a penalty of fine not to exceed the sum of *Two Thousand Dollars* (\$2,000.00) for each offence and each and every day such offense shall continue shall be deemed to constitute a separate offense.

**SECTION 5.** If any section, paragraph, or provision of this ordinance or the application of that section, paragraph, or provision to any person, firm, corporation or situation is for any reason judged invalid, the adjudication shall not affect any other section, paragraph, or provision of this ordinance or the application of any other section, paragraph or provision to any other person, firm, corporation or situation, nor shall adjudication affect any other section, paragraph, or provision of the Unified Development Code of the City of Rockwall, Texas, and the City Council declares that it would have adopted the valid portions and applications of the ordinance without the invalid parts and to this end the provisions for this ordinance are declared to be severable.

**SECTION 6.** That all ordinances of the City of Rockwall in conflict with the provisions of this ordinance be and the same are hereby repealed, and all other ordinances of the City of Rockwall not in conflict with the provisions of this ordinance shall remain in full force and effect.

**SECTION 7.** That this ordinance shall take effect immediately from and after its passage.

PASSED AND APPROVED BY THE CITY COUNCIL OF THE CITY OF ROCKWALL, TEXAS, THIS THE 1<sup>ST</sup> DAY OF FEBRUARY, 2021.

ATTEST:	Jim Pruitt, <i>Mayor</i>
Kristy Cole, City Secretary	
APPROVED AS TO FORM:	
Frank J. Garza, <i>City Attorney</i>	
1 <sup>st</sup> Reading: <u>January 19, 2021</u>	

2<sup>nd</sup> Reading: February 1, 2021

#### TRACT ONE (1):

BEING a tract of land situated in the WILLIAM W. FORD SURVEY, Abstract No. 80, in Rockwall County, Texas, being a portion of a tract of land conveyed to Donald J. Wallace (hereinafter referred to as "Wallace tract 750"), as recorded in Volume 177, Page 750, of the Deed Records of Rockwall County, Texas, and all of a tract of land conveyed to Donald J. & Catherine Wallace, as recorded in Volume 6568, Page 258, of the Deed Records of Rockwall County, Texas, as shown on survey, and being more particularly described by metes and bounds as follows:

BEGINNING at a PK nail set for comer, being the South comer of said "Wallace 750" tract, also being the East comer of a tract of land conveyed to Billy R. and Margaret Morton, as recorded in Volume 3603, Page 1, of the Deed Records of Rockwall County, Texas, and in the approximate center line of H. Wallace Lane;

THENCE North 46 degrees 20 minutes 56 seconds West, at a distance of 361.50 feet passing the North comer of said Morton tract, said comer also being the Eastern most comer of a tract of land conveyed to Margaret Wallace Morton as recorded in Volume 180, Page 592, of the Deed Records of Rockwall County, Texas, continuing for a total distance of 500.00 feet to a 3/8 inch iron rod found for comer, being the West comer of said "Wallace tract 750";

THENCE North 43 degrees 39 minutes 04 seconds East, a distance of 331.22 feet to 1/2 inch yellow-capped iron rod set for comer, being on the Northwest line of said "Wallace tract 750";

THENCE South 46 degrees 20 minutes 56 seconds East, a distance of 500.00 feet to a PK nail set for corner, being in the approximate center line of H. Wallace Lane;

THENCE South 43 degrees 39 minutes 04 seconds West, a distance of 331.22 feet to the PLACE OF BEGINNING and containing 165,611.50 square feet or 3.802 acres of land.

#### TRACT TWO (2):

BEING a tract of land situated in the WILLIAM W. FORD SURVEY, Abstract No. 80, in Rockwall County, Texas, and being a portion of a tract of land conveyed to Donald J. Wallace (hereinafter referred to as "Wallace tract 750"), as recorded in Volume 177, Page 750, of the Deed Records of Rockwall County, Texas, and a portion of a tract of land conveyed to Donald J. Wallace, as recorded in Volume 177, Page 570 (hereinafter referred to as "Wallace tract 570"), of the Deed Records of Rockwall County, Texas, as shown on survey, and being more particularly described by metes and bounds as follows:

COMMENCING at a PK nail set for comer, being the South corner of said "Wallace tract 750", also being the East comer of a tract of land conveyed to Billy and Margaret Morton, as recorded in Volume 3603, Page I, of the Deed Records of Rockwall County, Texas, and in the approximate center line of H. Wallace Lane;

THENCE North 43 degrees 39 minutes 04 seconds East, a distance of 331.22 feet to a PK nail set for comer, being on the Southeast line of said "Wallace tract 750," and being in the approximate center line of H. Wallace Lane, and being the POINT OF BEGINNING;

THENCE North 46 degrees 20 minutes 56 seconds West, a distance of 500.00 feet to a PK nail set for corner, being in the Northwest line of said "Wallace tract 750";

THENCE North 43 degrees 39 minutes 04 seconds East, at a distance of 119.28 feet passing the North comer of said "Wallace tract 750," also being the East comer of said "Wallace tract 570," continuing a total distance of 180.32 feet to 1/2 inch yellow-capped iron rod set for comer, being on the Northwest line of said "Wallace tract 570";

THENCE South 46 degrees 20 minutes 56 seconds East, a distance of 500.00 feet to a PK nail set for corner, being in the approximate center line of H. Wallace Lane;

THENCE South 43 degrees 39 minutes 04 seconds West, a distance of 180.32 feet to the PLACE OF BEGINNING and containing 90,159 square feet or 2.07 acres of land.

#### TRACT THREE (3):

BEING a tract of land situated in the WILLIAM W. FORD SURVEY, Abstract No. 80, in Rockwall County, Texas, being a portion of a tract of land conveyed to Donald J. Wallace, as recorded in Volume 177, Page 570 (hereinafter referred to as "Wallace tract 570"), of the Deed Records of Rockwall County, Texas, as shown on survey, and being more particularly described by metes and bounds as follows:

COMMENCING at a PK nail set for comer, being the South comer of a tract of land conveyed to Donald J. Wallace, as recorded in Volume 177, Page 750, of the Deed Records of Rockwall County, Texas, also being the East comer of a tract of land conveyed to Billy and Margaret Morton, as recorded in Volume 3603, Page I, of the Deed Records of Rockwall County, Texas, and in the approximate center line of H. Wallace Lane;


THENCE North 43 degrees 39 minutes 04 seconds East, a distance of 511.54 feet to a PK nail set for comer, being on the Southeast line of said "Wallace tract 570," and being in the approximate center line of H. Wallace Lane, and being the POINT OF BEGINNING;

THENCE North 46 degrees 20 minutes 56 seconds West, a distance of 500.00 feet to a 1/2 inch yellow-capped iron rod set for comer, being on the Northwest line of said "Wallace tract 570";

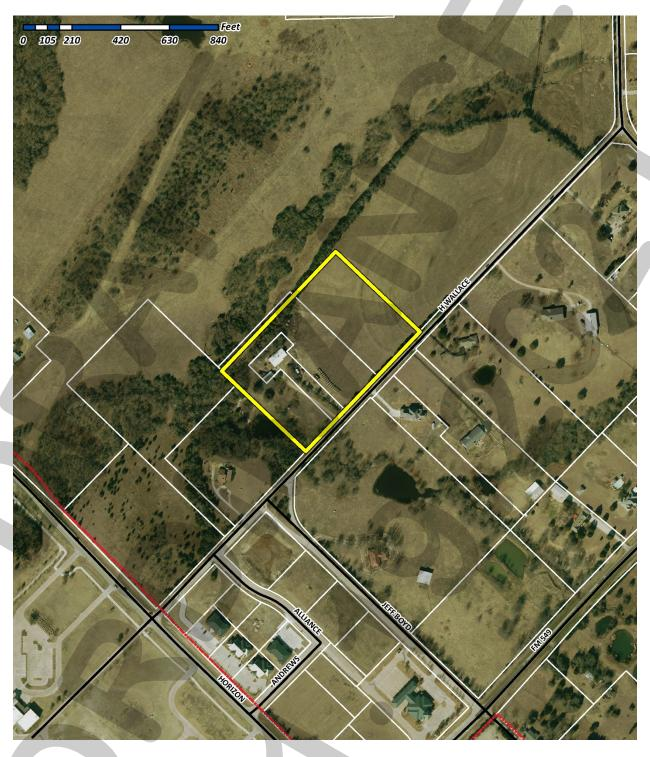
THENCE North 43 degrees 39 minutes 04 seconds East, at a distance of 200.32 feet to a 1/2-inch orange-capped iron rod found for comer, being the North comer of said "Wallace tract 570";

THENCE South 46 degrees 20 minutes 56 seconds East, a distance of 500.00 feet to a PK nail set for comer, from which a 1/2-inch orange-capped iron rod found for reference bears North 46 degrees 20 minutes 56 seconds East, a distance of 33.05 feet, and being in the approximate center line of H. Wallace Lane:

THENCE South 43 degrees 39 minutes 04 seconds West, a distance of 200.32 feet to the PLACE OF BEGINNING and containing 100,159 square feet or 2.30 acres of land.



<u>General Location</u>: Northeast of the Intersection of H. Wallace Lane and Horizon Road [FM3097] <u>Legal Description</u>: An 8.17-Acre Portion of Tract 44-01 of the W.W. Ford Survey, Abstract No. 80





January 15, 2021

CITY OF ROCKWALL RICK CROWLEY 385 S GOLIAD ROCKWALL, TX 75087

Dear Mr. Crowley,

Lou Johnson, a member of the Rockwall CAD Board of Directors, has recently resigned. Per Texas Property Tax Code Sec. 6.03 (I), "each taxing unit that is entitled to vote by this section may nominate by resolution adopted by its governing body a candidate to fill the vacancy". The Tax Code further states that the taxing units "shall submit the name of its nominee to the chief appraiser within 45 days after notification from the board of directors of the existence of the vacancy". The chief appraiser shall prepare and deliver a list of the nominees within the next five days, after which the board of directors shall elect by majority vote one of the nominees to fill the vacancy.

Metro: 972-771-2034

Toll Free: 1-877-438

This letter will serve as your official notification of the vacancy.

Please contact me if you have any questions.

Sincerely,

Kevin Passons Chief Appraiser

# CITY OF ROCKWALL RESOLUTION NO. 21-01

A RESOLUTION OF THE CITY COUNCIL OF THE CITY OF ROCKWALL, TEXAS, PROVIDING FOR SUBMISSION OF A NOMINEE TO THE ROCKWALL CENTRAL APPRAISAL DISTRICT (RCAD) BOARD RELATED TO FILLING THE CURRENT VACANCY ON SAID BOARD; PROVIDING FOR AN EFFECTIVE DATE.

WHEREAS, the City of Rockwall was recently informed that a representative from Rockwall ISD resigned from the Board of Directors of the Rockwall Central Appraisal District (RCAD); and

**WHEREAS**, each taxing entity was invited to submit by resolution the name of its nominee as a replacement; and

**WHEREAS**, the RCAD Board of Directors is then expected to elect one of the nominees to fill the vacancy.

NOW, THEREFORE, BE IT RESOLVED BY THE CITY COUNCIL OF THE CITY OF ROCKWALL, TEXAS, THAT:

<u>Section 1.</u> The Rockwall City Council, as a result of the Executive Session held at its regular city council meeting on the 19<sup>th</sup> day of January, 2021 hereby nominates and instructs the City Manager to send for submission to the CAD the following individual:

<u>Section 2.</u> This Resolution shall become effective from and after its adoption and it is so resolved.

PASSED AND APPROVED BY THE CITY COUNCIL OF THE CITY OF ROCKWALL, TEXAS, THIS THE 19<sup>th</sup> DAY OF <u>JANUARY</u>, 2021.

ATTEST:	Jim Pruitt, Mayor
Kristy Cole, City Secretary	



#### **MEMORANDUM**

TO: Rick Crowley, City Manager

CC: Honorable Mayor and City Council

FROM:

DATE: January 19, 2021

SUBJECT:

Attachments Census Memo

Summary/Background Information

**Action Needed** 



#### **MEMORANDUM**

TO: City Council

FROM: Joey Boyd, Assistant City Manager

**DATE:** January 12, 2021

SUBJECT: 2020 Census - Complete Count Update

Included below is a summary report on the Complete Count effort related to the 2020 Census.

- The City of Rockwall had a 72.7% self-response rate.
- Rockwall County ranked 2<sup>nd</sup> in the State of Texas for self-response with 74.5% behind Fort Bend County who had a 75.8%. self-response rate.
- The State of Texas had a 62.8% self-response rate.
- Nonresponse Follow-up was the final 2020 Census data collection operation to count households that did not respond online, by phone, or by returning their completed questionnaire. The Non-Response Follow Up in the Collin County Area Census Office, which includes Rockwall achieved a 99.9% completion rate.
- The statutory deadline to provide redistricting data is March 31, 2021.
- Council Member Bennie Daniels was asked to lead a Complete Count Committee to educate and promote the
  Census throughout Rockwall County. The Committee included elected officials, service organizations, local
  churches, school district administration, and other civic and community leaders. The Committee worked with
  representatives from the US Census Bureau to provide training and community outreach to inform residents of the
  importance of completing the census.
- Due to the pandemic, engaging the community in person was limited, but through print and social media, the entire Rockwall community was able to achieve a successful 2020 Census.
- Thank you to all of the community leaders for their partnership in this effort. Rockwall citizens should be acknowledged for their participation and response to the census.
- There is \$675 Billion in funding tied to the 2020 Census. Many worthy programs will benefit from this funding over the next several years.



#### **MEMORANDUM**

TO: Rick Crowley, City Manager

CC: Honorable Mayor and City Council

FROM:

DATE: January 19, 2021

SUBJECT:

Attachments

Summary/Background Information

**Action Needed**